MINUTES OF MEETING OF BOARD OF DIRECTORS DECEMBER 16, 2021

THE STATE OF TEXAS	§
COUNTY OF HARRIS	§
HARRIS COUNTY MUNICIPAL UTILITY DISTRICT NO. 132	§

The Board of Directors (the "*Board*") of Harris County Municipal Utility District No. 132 (the "*District*") met in regular session, open to the public, at the office of Norton Rose Fulbright US LLP, 1301 McKinney, Suite 5100, Houston, Texas 77010, and via teleconference, on December 16, 2021 at 3:00 p.m.; whereupon the roll was called of the Board, to-wit:

Tim Stine, President
Don House, Vice President
Gregg Mielke, Secretary
Michael Whitaker, Assistant Secretary
Darrell Jamison, Assistant Secretary

All members of the Board were present, Director House arriving late. Also attending all or parts of the meeting were Mr. Nick Bailey of BGE, Inc. ("BGE"), engineers for the District; Ms. Lina Loaiza of Bob Leared Interests, Tax Assessor and Collector for the District; Ms. Karrie Kay of Myrtle Cruz, Inc. ("MCI"), bookkeepers for the District; Mr. Allen Jenkins of Inframark ("Inframark"), operator of the District's facilities; and Ms. Kathleen Ellison and Ms. Jane Maher of Norton Rose Fulbright US LLP ("NRF"), attorneys for the District.

Call to Order. The President called the meeting to order in accordance with notice posted pursuant to law, copies of certificates of posting of which are attached hereto as *Exhibit "A"*, and the following business was transacted:

- 1. Board finding of existence of emergency or public necessity making the convening at one location of a quorum of the governmental body difficult or impossible and permitting a meeting by telephone pursuant Section 551.125 of the Texas Open Meetings Act. Upon motion by Director Mielke, seconded by Director Whitaker, after full discussion and the question being put to the Board, the Board voted unanimously to find the existence of an emergency or public necessity making the convening at one location of a quorum of the governmental body difficult or impossible and permitting a meeting by telephone pursuant to Section 551.125 of the Texas Open Meetings Act due to COVID-19.
 - 2. **Public Comments**. There were no comments.
- 3. **Minutes.** Proposed minutes of the regular meeting of November 18, 2021, previously distributed to the Board, were presented for approval. Upon motion by Director Jamison, seconded by Director Whitaker, after full discussion and the question being put to the Board, the Board voted unanimously to approve the minutes of the meeting of November 18, 2021, as presented.
- 4. **Review Tax Assessor and Collector's Report and authorize payment of certain bills.** The President recognized Ms. Loaiza, who reviewed with the Board the Tax Assessor and Collector's Report, a copy of which is attached hereto as *Exhibit B*. She reported that 99.49% of the District's 2019 taxes and 99.42% of the District's 2020 taxes had been collected as of November 30, 2021. She said tax collections for the 2021 tax year were arriving daily.

Upon motion by Director Mielke, seconded by Director Jamison, after full discussion and the question being put to the Board, the Board voted unanimously to approve the Tax Assessor and Collector's Report and to authorize payment of check numbers 1001 through 1008 from the Tax Account to the persons, in the amounts, and for the purposes stated in the report.

5. Review Bookkeeper's Report, authorize payment of bills and approve Investment Report. The President recognized Ms. Kay, who reviewed the Bookkeeper's Report, the Investment Report, and the Deposit Collateral Report, copies of which are attached hereto as *Exhibit C*.

Upon motion by Director Whitaker, seconded by Director Mielke, after full discussion and the question being put to the Board, the Board voted unanimously to accept the Bookkeeper's Report and to authorize payment of check numbers 1029 through 1057 from the Operating Account to the persons, in the amounts, and for the purposes stated therein.

6. Review Operations Report and authorize District maintenance and termination of delinquent account. The President recognized Mr. Jenkins, who reviewed the Operations Report for November 2021, a copy of which is attached as *Exhibit D*. He reported a 85.9% accountability for the period October 28, 2021 through November 24, 2021. Discussion ensued regarding accountability.

Mr. Jenkins reviewed the Executive Summary and the Major Maintenance Summary for November 2021.

Mr. Jenkins reviewed a quote to replace booster pump no. 2 at Water Plant No. 2 in the amount of \$33,222.00.

Mr. Jenkins reviewed delinquencies. He reported that 93 letters were mailed, 35 delinquent tags were hung, and 21 accounts were disconnected for non-payment. He noted that there are six accounts totaling \$429.29, to send to Collections for the month.

Upon motion by Director Whitaker, seconded by Director Jamison, after full discussion and the question being put to the Board, the Board voted unanimously to approve the Operations Report, to approve termination of the delinquent accounts in accordance with the terms of the District's Rate Order, to replace booster pump no. 2 at Water Plant No. 2 at a cost of \$33,222.00, and to turn six accounts totaling \$429.29 over to Collections Unlimited of Texas for collection.

7. Review Engineer's Report, authorize necessary capital projects and authorize capacity commitments. The President recognized Mr. Bailey, who presented to and reviewed with the Board the Engineer's Report, a copy of which is attached hereto as *Exhibit E*.

Mr. Bailey updated the Board on the District's annual tank evaluations. He stated that BGE performed additional tank inspections this fall and is preparing the evaluation reports.

Mr. Bailey reported on the Waterline Replacement, Phase 2. He stated that the contractor, Android Construction Services, LLC, continues the waterline installation on the project. He presented Pay Estimate No. 8 in the amount of \$57,543.78 for the Board's approval. He also presented payment of an invoice in the amount of \$859.25 to Ninyo & Moore for construction materials testing services. He presented Change Order No. 3 in the amount of \$20,355.65 for the extra cost associated with use of a different type of six-inch PVC pipe for the remainder of the project and for additional project materials needed due to the sequencing of the project.

Mr. Bailey reported on the Waterline Replacement, Phase 3 and stated that BGE received final approval from Harris County on the construction plans and that BGE is addressing additional comments from City of Houston.

Mr. Bailey stated that the contractor for the Rehabilitation of Lift Station Nos. 2 and 3, T. Gray Utility & Rehab, has completed the work at Lift Station No. 3 and has now received the remaining materials for Lift Station No. 2. He noted that the contractor expects to mobilize in early January to complete the project, with estimated completion in February.

Mr. Bailey reported on the rehabilitation of the Water Plant facilities and stated that the contractor, D&M Tank, LLC, continues to work on the project. He presented Pay Estimate No. 2 in the amount of \$53,505.00 for the Board's approval. Director House joined the meeting at this time.

Mr. Bailey discussed the Lift Station No. 1 driveway. He stated that Texas Department of Transportation's ("TxDOT") construction along FM 1960 in front of the lift station makes the driveway into the facility very steep. He noted that this hinders the ability of Inframark and its contractors to access the facility. He noted that he spoke with TxDOT and the permanent pavement work on the north side of FM 1960 likely won't occur until the end of next year. He reported that the District owns a strip of property to the east of the existing lift station fence where additional pavement could be constructed. Discussion ensued. Mr. Bailey stated that he will provide a plan addressing both a temporary and permanent solution to the access problem at the next meeting.

Mr. Bailey discussed the drainage on Kings River Road. He stated that BGE submitted constructions plans to Harris County for review. He noted that the project scope consists of lowering of the roadside ditch on the south side of Kings River Road, which will help facilitate drainage in the areas behind the houses on the east side of Kings Crown Ct. He stated that construction plans will need to be approved and permitted through Harris County, as the proposed work will be located within the county road right-of-way.

Mr. Bailey discussed the Point Holes 8 and 9 Drainage Improvements. He stated that BGE opened bids for the project on December 14, 2021, and six bids were received. He noted that the lowest bid was submitted by Compact TX Contracting, Inc. in the amount of \$69,928.00. Discussion ensued. It was the consensus of the Board to authorize the awarding of the contract to the low bidder subject to a satisfactory meeting on site among the contractor, BGE and a golf course representative, confirming the contractor can meet the schedule after reviewing the site and scope of the project.

Mr. Bailey reported on the Drainage Channel Outfall to Atascocita Shores and stated that BGE remains concerned about the area of the drainage channel between the bulkhead/weir and the outfall at Atascocita Shores Drive, especially in light of the recent fill that has been placed on the adjacent parcel to the south. He noted that there are a number of areas where a significant amount of dirt and silt have built up, which impedes the drainage capabilities of the channel and reduces the amount of storage capacity in the channel during large rainfall events. He noted that he would continue to search for partnership programs with the Harris County precinct, which might provide partial funding for this type of drainage improvement project.

Mr. Bailey discussed the American Water Infrastructure Act ("AWIA"). He stated that BGE revised some sections of the Emergency Response Plan ("ERP") in response to feedback

received by the Board at the last meeting. Discussion ensued. He requested the Board's approval of the ERP and authorization to certify completion of the plan to the EPA. He noted that the deadline to certify the ERP with the Environmental Protection Agency is December 31, 2021.

Mr. Bailey reported on a proposed temporary workspace requested by Sunoco Pipeline across the front driveway property of Water Plant No. 2, adjacent to West Lake Houston Parkway. He noted that Sunoco Pipeline has offered compensation in the amount of \$44,498.00 for granting a temporary easement. Discussion ensued. Ms. Ellison stated that she will review the Interlocal Agreement the District has with Harris County Precinct 2 related to such property.

Mr. Bailey reported that the Atascocita Joint Operations Board ("AJOB") will meet on Tuesday, December 21, and stated that AJOB will soon be bidding the WWTP rehabilitation work.

Upon motion by Director Mielke, seconded by Director House, after full discussion and the question being put to the Board, the Board voted unanimously to: (1) approve the Engineer's Report; (2) approve Pay Estimate No. 8 to Android Construction Services, LLC in the amount of \$57,543.78, the invoice for materials testing in the amount of \$859.25 to Ninyo & More and Change Order No. 3 in the amount of \$20,355.65 for the Waterline Replacement, Phase 2; (3) approve Pay Estimate No. 2 to D&M Tank, LLC in the amount of \$53,505.00 for the Water Plant 1 and 2 Rehabilitation; (4) award the contract for work on Point Holes 8 and 9 Drainage Improvements to Compact TX Contracting, Inc., subject to a satisfactory meeting among the contractor, BGE, and a golf course representative on site; and (5) approve the ERP and authorize BGE to certify completion to the EPA.

- 8. **Review bids and award contract for work on golf course swales.** This was addressed under the previous item.
- 9. **Request for temporary construction access easement from Sunoco Pipeline.** This was addressed under the Engineer's Report.
- 10. Authorize certification to EPA of completion of Emergency Response Plan. This was addressed under the Engineer's Report.
- 11. Consider FM 1960 Widening issues, including hook up of new meters. Mr. Bailey stated that he will resubmit the reimbursement request to TxDOT for the easement acquisitions. Mr. Jenkins reported that the contractor for TxDOT is done with the relocation of the water lines and the relocation of the force main. Ms. Ellison reported that TxDOT is requesting an amendment to the Advance Funding Agreement ("AFA") due to a change order. The President requested that Mr. Bailey review the change order and that the Board discuss the amendment at the January meeting.
- 12. **Renew District Insurance Policy.** The Board reviewed the insurance renewal proposal from McDonald & Wessendorff, a copy of which is attached hereto as *Exhibit F.* Upon motion by Director House, seconded by Director Mielke, after full discussion and the question being put to the Board, the Board voted unanimously to approve the insurance renewal proposal from McDonald & Wessendorff.
- 13. **Indemnification of Directors.** Ms. Ellison stated that to the extent that the directors and officers insurance policy does not cover losses of directors carrying out their lawful duties in good faith, the District can indemnify the directors for losses to the extent of available surplus funds. She presented to the Board a Resolution Authorizing Indemnification of Directors,

a copy is attached as *Exhibit G*. Upon motion by Director Mielke, seconded by Director House, after full discussion and the question being put to the Board, the Board voted unanimously to approve the Resolution Authorizing Indemnification of Directors.

- 14. **Discuss and take action in connection with District communications and website.** The President stated that the website was updated to include Director Jamison as a Board member and the 2021 audit report.
- 15. **Matters pertaining to 2022 Director Election, including Appointment of Agent and consideration of joint election with Harris County.** Ms. Ellison presented to and reviewed with the Board the Resolution Authorizing Publication of Notice of Intent Not to Use an Electronic Voting System for the 2022 Directors Election (the "Resolution"), a copy of which is attached hereto as *Exhibit H*. Upon motion by Director Mielke, seconded by Director House, after full discussion and the question being put to the Board, the Board voted unanimously to approve the Resolution.
- 16. **Approve letter to AWBD legislative committee.** Ms. Ellison presented to and reviewed with the Board a letter to the Association of Water Board Directors ("AWBD") Legislative Committee regarding proposed changes to the Notice to Purchaser, a copy of which is attached hereto as *Exhibit I*. Upon motion by Director House, seconded by Director Whitaker, after full discussion and the question being put to the Board, the Board voted unanimously to approve the letter.
- 17. **Other director and consultant reports.** Director Whitaker stated that he received a letter from a resident regarding damages. He said he would review the letter and present more information later.
- 18. **Discuss meeting location and time and take appropriate action.** Discussion ensued regarding the location and method of conducting the January Board meeting. It was the consensus of the Board to determine the location closer to the meeting date.

THERE BEING NO FURTHER BUSINESS TO COME BEFORE THE BOARD, the meeting was adjourned.

* * *

The above and foregoing minutes were passed and approved by the Board of Directors on January 20, 2022.

President, Board of Directors

ATTEST:

Secretary, Board of Directors

(DISTRICT SEAL)



HARRIS COUNTY MUNICIPAL UTILITY DISTRICT NO. 132 NOTICE

In accordance with Chapter 551, Texas Government Code, take notice that the Board of Directors of Harris County Municipal Utility District No. 132 will meet in regular session, open to the public, at Norton Rose Fulbright US LLP, 1301 McKinney, Suite 5100, Houston, Texas 77010, and by teleconference at 3:00 p.m. on **Thursday, December 16, 2021**. Directors, consultants, and the general public may participate in the meeting by attending the meeting at the location listed or dialing the following number: **1-346-248-7799, Meeting ID: 999 4063 4943**. Meeting documents can be found at https://www.hcmud132.com/.

VIDEOCONFERENCE MEETING. You can join by computer or any smart device with the Zoom app. Join Zoom Meeting:

https://nortonrosefulbright.zoom.us/j/99940634943

At such meeting, the Board will consider and act on the following matters:

- 1. Board finding of existence of emergency or public necessity making the convening at one location of a quorum of the governmental body difficult or impossible and permitting a meeting by telephone pursuant to Section 551.125 of the Texas Open Meetings Act;
- 2. Receive comments from the public (3 minutes maximum per person);
- 3. Approve minutes of meeting of November 18, 2021;
- 4. Approve Tax Assessor and Collector's Report and authorize payment of bills;
- 5. Approve Bookkeeper's Report, authorize payment of bills, review investment report and any necessary changes;
- 6. Approve Operations Report and authorize District maintenance and termination of delinquent accounts;
- 7. Approve Engineer's Report, authorize necessary capital projects, and authorize capacity commitments;
- 8. Receive bids and award contract for work on golf course swales;
- 9. Request for temporary construction access easement from Sunoco Pipeline;
- 10. Authorize certification to EPA of completion of Emergency Response Plan;
- 11. Consider FM 1960 Widening issues;
- 12. Renew District Insurance Policy;
- 13. Indemnification of Directors;
- Discuss and take action in connection with District communications and website:
- 15. Matters pertaining to 2022 Directors Election, including Resolution Authorizing Publication of Notice of Intent Not to Use an Electronic Voting Machine;
- 16. Approve letter to AWBD legislative committee;
- 17. Other director and consultant reports;
- 18. Discuss meeting location and time and take appropriate action, and such other matters as may properly come before it.

If, during the course of the meeting covered by this Notice, the Board should determine that a closed or executive session of the Board should be held or is required in relation to any agenda item included in this Notice, then such closed or executive meeting or session, as authorized by the Texas Open Meetings Act, will be held by the Board at the date, hour, and place given in this Notice concerning any and all subjects for any and all purposes permitted by Sections 551.071-551.084 of the Texas Government Code and the Texas Open Meetings Act, including, but not limited to, Section 551.071 - for the purpose of a private consultation with the Board's attorney on any or all subjects or matters authorized by law.

Persons with disabilities who plan to attend this meeting and would like to request auxiliary aids or services are requested to contact the District's paralegal at (713) 651-5589 at least three business days prior to the meeting so that appropriate arrangements can be made.



CERTIFICATE OF POSTING NOTICE OF MEETING OF BOARD OF DIRECTORS

THE STATE OF TEXAS
COUNTY OF HARRIS
HARRIS COUNTY MUNICIPAL UTILITY DISTRICT NO. 132

80000

I hereby certify that on December 10 2021, I posted the Notice of Meeting of the Board of Directors of Harris County Municipal Utility District No. 132, a true copy of which is attached hereto, in a glass enclosed bulletin board located on the grounds of the District's water plant at 8502 Rebawood, Humble, Texas, within said political subdivision, as required by law.

EXECUTED this FO day of December, 2021.

Elen Lustyten

50355440

Maher, Jane

From: The Texas Network <support@texasnetwork.com>

Sent: Friday, December 10, 2021 12:43 AM

To: Maher, Jane; Russell Lambert

Subject: RE: HCMUD No. 132 December Posting

Posted

https://www.hcmud132.com/meetings/index.html

--

Thank you!

The Texas Network support@texasnetwork.com https://texasnetwork.com

From: Maher, Jane <jane.maher@nortonrosefulbright.com>

Sent: Thursday, December 9, 2021 3:14 PM **To:** Russell Lambert <russ@texasnetwork.com>

Cc: The Texas Network <support@texasnetwork.com>

Subject: HCMUD No. 132 December Posting

Hi Russ,

Please post the attached agenda to the website and return the COP at your earliest convenience.

Thanks,

Jane Maher | Senior Paralegal Norton Rose Fulbright US LLP 1301 McKinney, Suite 5100, Houston, Texas 77010-3095, United States Tel +1 713 651 5589 | Fax +1 713 651 5246 jane.maher@nortonrosefulbright.com

NORTON ROSE FULBRIGHT

Law around the world nortonrosefulbright.com

CONFIDENTIALITY NOTICE: This email, including any attachments, is confidential and may be privileged. If you are not the intended recipient please notify the sender immediately, and please delete it; you should not copy it or use it for any purpose or disclose its contents to any other person. Norton Rose Fulbright entities reserve the right to monitor all email communications through their networks.

Norton Rose Fulbright Australia, Norton Rose Fulbright LLP, Norton Rose Fulbright Canada LLP, Norton Rose Fulbright South Africa Inc and Norton Rose Fulbright US LLP are separate legal entities and all of them are members of Norton Rose Fulbright Verein, a Swiss verein. Norton Rose Fulbright Verein helps coordinate the activities of the members but does not itself provide legal services to clients. Details of each entity, with certain regulatory information, are available at nortonrosefulbright.com.

HARRIS COUNTY M.U.D. #132 TAX ASSESSOR/COLLECTOR'S REPORT

11/30/2021

Reserve for Uncollectables (33,277.30) Adjustments <u>368.92</u>) \$ <u>21,135.81</u> Original 2021 Tax Levy \$ 479,780.16 Adjustments

\$

54,782.03

79,352.16

559,132.32

580,268.13

\$

Prior Years Taxes Collected \$ 2,456.25 2021 Taxes Collected (6.5%) 36,815.66 39,271.91

Taxes Receivable at: 11/30/2021 540,996.22

> 2021 Receivables: Debt Service

Taxes Receivable: 8/31/2021

Total Taxes Receivable

Maintenance 522,316.66

bob leared interests

11111 Katy Freeway, Suite 725 Phone: (713) 932-9011 Fax: Houston, Texas 77079-2197 (713) 932-1150

		Month of 11/2021	Fiscal to Date 6/01/2021 - 11/30/2021
Beginning Cash Balance	\$_	36,742.95	66,315.73
Receipts:			
Current & Prior Years Taxes Penalty & Interest Additional Collection Penalty Stale Dated Checks Overpayments Funds Pending Certification Refund - due to adjustments Rendition Penalty		32,900.97 43.12 47.82 35.20 9.01 3,890.83 25.91	33,320.03 921.55 906.56 860.20 186.52 4.49- 8,813.00 59.69
TOTAL RECEIPTS	\$	36,952.86	45,063.06
Disbursements:			
Atty's Fees, Delq. collection CAD Quarterly Assessment Publications, Legal Notice Refund - due to adjustments Refund - due to overpayments Transfer to General Fund Tax Assessor/Collector Fee Bank Charge Rendition Penalty CAD Portion Postage Records Maintenance Copies Envelopes - May Del Stmts Check Cost Delinquent Report Assistance Positive Pay		451.20 55.47 12.81 15,000.00 2,245.45 51.59 201.55	965.22 2,071.00 850.90 6,085.52 12.81 30,000.00 13,472.70 302.77 7.24 1,238.97 60.00 201.52 51.60 100.80 310.00 150.00
TOTAL DISBURSEMENTS	(\$	18,198.07)	(55,881.05)
CASH BALANCE AT: 11/30/2021	\$	55,497.74	55,497.74

Disbursements for month of December, 2021

Check@	Payee Description			Amount
	W/T to General Fund 12/16/21	Transfer to General Fund	\$	30,000.00
1001	HCAD	CAD Quarterly Assessment		1,043.00
1002	HS Tejas LTD	Refund - due to adjustments		16.48
1003	QEH Atascocita LLC	Refund - due to adjustments		2,061.32
1004	Espinosa Steven	Refund - due to adjustments		70.48
1005	Atascocita 1692 LLC	Refund - due to adjustments		1,494.43
1006	Walmart #744	Refund - due to adjustments		248.12
1007	McDonald & Wessendorff	Tax A/C Bond Premium		400.00
1008	Bob Leared	Tax Assessor/Collector Fee		3,547.20
TOTAL DIS	BURSEMENTS		\$	38,881.03
Remaining	Cash Balance		\$	16,616.71

AllegianceBank

HISTORICAL COLLECTIONS DATA

Year	Collections Month Of 11/2021	Adjustments To Collections 11/2021	Total Tax Collections at 11/30/2021	Total Taxes Receivable at 11/30/2021	Collection Percentage
2021 2020 2019 2018 2017 2016 2015 2014 2013 2012 2010 2009 2008 2007 2000 2009 2000 2000 2000 2000 2000	36,608.13 183.67	3,858.27-32.56-	36,815.66 565,630.85 559,359.74 531,274.52 566,389.66 567,732.77 577,188.43 596,268.19 592,701.33 698,937.26 987,519.33 1,454,093.59 1,522,906.66 1,474,164.14 1,439,191.03 1,280,418.91 1,774,756.21 2,007,456.15 1,898,821.26 1,765,848.46 1,702,889.94 1,606,559.30 1,508,261.67 1,418,394.68 1,439,047.38 1,404,559.60 1,351,231.35 1,272,691.77 1,190,627.58 1,118,809.31 1,064,724.10 1,010,235.99 1,038,281.57 1,084,280.96 1,084,794.90 1,157,367.54 1,158,289.16 970,629.19	522,316.66 3,322.02 2,873.58 1,211.55 850.63 635.05 491.64 337.11 328.81 281.88 566.48 862.60 812.42 794.53 619.95 618.59 688.28 164.64 786.24 170.52 176.40 191.10 199.19 202.86 211.83 219.32 223.73 214.91 212.39 211.68 199.63	6.584 99.416 99.489 99.772 99.8850 99.888 99.915 99.943 99.945 99.947 99.947 99.947 99.952 99.952 99.952 99.952 99.959 99.988
	(Percentage o	of collections same	period last year	8.679)

HISTORICAL TAX DATA

Year	Taxable Value	SR/CR	Tax Rate	Adjustments	Reserve for Uncollectibles	Adjusted Levy
2021	673,653,374	03 / 03	.083000	79,352.16		559,132.32
2020	646,549,583	15 / 15	.088000	76,629.86	10.62	568,952.87
2019	624,703,865	27 / 27	.090000	71,444.07		562,233.32
2018	591,654,616	35 / 35	.090000	36,116.41	3.24	532,486.07
2017	601,656,888	36 / 36	.094300	21,464.44	122.08	567,240.29
2016	591,750,572	49 / 49	.096100	23,871.57	304.60	568,367.82
2015	564,467,611	45 / 45	.102400	50,466.59	334.65	577,680.07
2014	523,571,842	51 / 51	.114000	68,403.31	266.62	596,605.30
2013	474,682,503	63 / 63	.125000	44,328.86	324.17	593,030.14
2012	451,286,318	56 / 56	.155000	40,300.52	274.77	699,219.14
2011	449,659,888	78 / 78	.220000	131,465.45	1,166.21	988,085.81
2010	434,510,941	01/56	.335000	114,475.12	655.83	1,454,956.19
2009	454,980,097	01/51	.335000	132,656.05	464.49	1,523,719.08
2008	440,463,925	02/67	.335000	165,583.65	595.67	1,474,958.67
2007	411,626,399	01/10	.350000	137,381.75	882.02	1,439,810.98
2006	366,374,335	01/82	.350000	186,042.05	1,273.32	1,281,037.50
2005	386,345,294	01 / 73	.460000	149,733.52	1,744.16	1,775,444.49
2004	358,713,310	01/39	.560000	196,911.56	1,173.77	2,007,620.79
2003	339,570,610	04/35	.560000	257,924.17	1,987.94	1,899,607.50
2002	304,739,010	07/35	.580000	238,424.45	1,467.17	1,766,018.98
2001	284,211,440	16/39	.600000	137,823.36	2,202.30	1,703,066.34
2000	247,644,090	15 / 40	.650000	137,047.67	2,936.99	1,606,750.40
L999	223,008,520	11 / 34	.677500	157,458.98	2,457.95	1,508,460.86
.998	206,110,430	32 / 32	.690000	111,247.62	3,564.55	1,418,597.54
L997	199,883,920	00/00	.720520	68,339.32	944.39	1,439,259.21
.996	188,360,160	00/00	.746000	99,171.01	387.62	1,404,778.92
.995	177,642,980	00/00	.761000	66,551.99	408.58	1,351,455.08
.994	174,220,060	00/00	.731000	18,255.63	634.49	1,272,906.68
.993	165,026,400	00/00	.722400	1,074.65	1,261.79	1,190,839.97
.992	155,553,340	00/00	.720000	197.21	962.10	1,119,020.99
.991	157,621,010	00/00	.679000	199.63	1,608.93	1,064,923.73
.990	155,659,125	00/00	.650000		1,547.84	1,010,235.99
.989	159,958,894	16 / 16	.650000	498.61-	952.63	1,038,281.57
1988	155,029,730	18 / 18	.700000	620.55-	306.60	1,084,280.96
L987	155,113,920	00/00	.700000	953.33-	49.21	1,084,794.90
L986	165,338,220	00/00	.700000			1,157,367.54
L985	165,469,880	00/00	.700000			1,158,289.16
L984	138,661,313	00/00	.700000			970,629.19

TAX RATE COMPONENTS

Year	Debt Service Rate	Debt Service Levy	Maintenance Rate	Maintenance Levy
2021			.083000	559,132.32
2020			.088000	568,952.87
2019			.090000	562,233.32
2018			.090000	532,486.07
2017	.009100	54,738.97	.085200	512,501.32
2016	.009600	56,777.61	.086500	511,590.21
2015	.015900	89,698.35	.086500	487,981.72
2014	.027500	143,917.96	.086500	452,687.34
2013	.030000	142,327.23	.095000	450,702.91
2012 2011	.060000 .125000	270,665.49 561,412.37	.095000 .095000	428,553.65
2011	.125000	1,042,356.66	.095000	426,673.44 412,599.53
2010	.240000	1,042,330.00	.095000	412,399.33
2009	.240000	1,056,686.79	.095000	418,271.88
2007	.250000	1,028,436.39	.100000	411,374.59
2006	.250000	915,026.77	.100000	366,010.73
2005	.360000	1,389,478.30	.100000	385,966.19
2004	.40000	1,434,014.82	.160000	573,605.97
2003	.400000	1,356,862.47	.160000	542,745.03
2002	.400000	1,217,944.17	.180000	548,074.81
2001	.510000	1,447,606.39	.090000	255,459.95
2000	.610000	1,507,873.39	.04000	98,877.01
1999	.637500	1,419,400.43	.04000	89,060.43
1998	.650000	1,336,360.02	.04000	82,237.52
1997	.680000	1,358,319.30	.040520	80,939.91
1996	.710000	1,336,987.94	.036000	67,790.98
1995	.727000	1,291,074.63	.034000	60,380.45
1994	.697000	1,213,701.75	.034000	59,204.93
1993	.690000	1,137,430.20	.032400	53,409.77
1992	.690000	1,072,395.08	.030000	46,625.91
1991 1990	.649000 .620000	1,017,872.63 963,609.76	.030000	47,051.10 46,626.23
1989	.620000	990,360.93	.030000	47,920.64
1988	.670000	1,037,811.82	.030000	46,469.14
1987	.670000	1,037,011.02	.030000	46,491.16
1986	.670000	1,107,766.12	.030000	49,601.42
1985	.670000	1,108,648.25	.030000	49,640.91
1984	.670000	929,030.84	.030000	41,598.35

Notes:

- \$ 3890.83 REPORTED AS TAXES COLLECTED ON PREVIOUS REPORTS.
 TRANSFERRED TO REFUND OF ADJUSTMENTS DUE TO CAD
 C/R #27, 15. MULTIPLE ACCOUNTS
 2019 32.56 2020 3858.27
- \$ 35.20 STALE DATED CHECK #1666 ISSUED 6/21. 0402-008-0460
- \$ 9.01 ONLINE OVERPAYMENT REFUND NOT ISSUED.

 TAXPAYER CAN REQUEST A REVERSAL FROM THEIR BANK/CARD COMPANY.

 9900-053-0351

Tax Exemptions:	2021	2020	2019
Homestead	.200	.200	.200
Over 65	40,000	40,000	40,000
Disabled	100,000	100,000	100,000

Last Bond Premium Paid:

Payee	Date of Check	Amount
McDonald & Wessendorff	12/14/2021	400.00
01/24/2022 - 01/24/2023		

Adjustment Summary:	2021	
10/2021	/ CORR 002	56,070.28
11/2021	/ CORR 003	23,281.88
TOTAL		79,352.16

HARRIS COUNTY M.U.D. #132 Homestead Payment Plans

		Tax	Last Payment	Last Payment	Balance
Account	no.	<u>Year</u>	Amount	<u>Date</u>	<u>Due</u>
*Total	Count 0				
(I) - BLI	Contract	(A) -	- Delinquent	Attorney	Contract

Standard Payment Plans

		Last	Last	
	Tax	Payment	Payment	Balance
Account no.	<u>Year</u>	<u>Amount</u>	<u>Date</u>	<u>Due</u>

*Total Count 0



Myrtle Cruz, Inc.

3401 Louisiana St, STE 400 .Houston, Tx 77002-9552 . (713)759-1368 . fax 759-1264 . email first_last@mcruz.com

HARRIS CO. MUD # 132	
Cash Report for Meeting of December 16th, 2021	
GENERAL OPERATING FUND (1620P) : BBVA BANK XXX3314 (:	
Previous cash balance, November 18th, 2021	26,451.31
plus: 10/14 dep corrplus: 11/03 City of Houston SPA Aug	0.01 154,121.05
Total Deposits:	154,121.06
less: 10/12 rev bank corr	60.00 150,000.00
Beginning cash balance, December 16th, 2021	30,512.37
previous cash balance 26,451.31 2 receipts 154,121.06 other disbursements < 150,060.00 ending cash balance	5
TIME DEPOSIT INVESTMENTS: Independent Bank; 1/6/2021 due 1/6/2022 @ .35% Austin Capital Bank; 1/6/2021 due 1/6/2022 @ .30% Allegiance Bank; 1/08/21 due 1/08/22 @.25% Wallis State Bank; 3/8/21 due 3/8/22 @ .25% Texan Bank; 7/8/21 due 7/8/22 @ .45% Veritex Bank; 8/20/2021 due 8/20/2022 @0.30% Spirit of Texas; 8/22/21 due 8/22/2022 @.25%	240,000.00 240,000.00 246,066.99 240,000.00 241,564.66 244,673.62 244,587.16
DEMAND DEPOSIT INVESTMENTS: BBVA Bank; MMS xxxxx0486	0.00
Logic (Texstar); xxxxxx2001	5,481,319.22
PNC Bank; 4943365943	40,495.11
previous investments 7,203,530.10 deposits 15,000.00 interest 176.66)
=	·
GENERAL OPERATING FUNDS AVAILABLE December 16th, 2021	\$7,249,219.13

HARRIS CO. MUD # 132

Cash Report for Meeting of December 16th, 2021 Page: 2

GENERAL OPERATING FUND (1620R) : CENTRAL BANK 6009166

Previous cash balance, November 18th, 2021	121,776.51
plus: 1150: water & sewer revenue. plus: 2161: customer meter deposits. plus: 4202: inspection fees. plus: 4300: reg wtr auth revenue. plus: 4330: penalties & interest-svc accts. plus: 10/08 automated chargeoff bank fee ref. plus: 10/29 interest. plus: 11/24 HC153 LS1 ck 10097 plus: 11/24 HC151 LS1 ck 1012 plus: trf frm OP PNC/BBVA.	3,124.50 2,835.20 83,550.69 6,845.47 30.00 0.40 7,853.08 2,307.86
Total Deposits :	357,838.54
less: 08/31 service charge. less: 09/30 service charge. less: 10/28 dep ret. less: 10/29 service charge. less: 10/29 dep ret. less: 11/16 dep ret. less: 11/17 check orders. less: 11/30 service charges.	15.00 15.00 95.23 121.00 55.00 67.55 464.50 304.81 88.09 65.00
less checks completed at or after last meeting: 1026 Hudson Energy; 5 acts 10/20-11/18	9,313.89
1027 Centerpoint Energy; 5 loc 10/20-11/18	188.90
1028 West Harris Co Regional Water Authority; holding	0.00
Beginning cash balance, December 16th, 2021	468,821.08
less checks to be presented at this meeting: 1029 Tim Stine; 11/18,11/16 Director fees/exp	277.05
1030 Don House; 11/18 Director fees/exp	138.52
1031 Mike Whitaker; 11/18 Director fees/exp	138.52
1032 Gregg Mielke; 11/18 Director fees/exp	138.52
1033 Darrell Jamison; 11/18 Director fees/exp	138.52
1034 Myrtle Cruz Inc; Nov bookkeeping/exp	2,225.42
1035 Myrtle Cruz Inc; cont bank depository changes	

HARRIS CO. MUD # 132

1047 CenterPoint Energy; 5 loc. 1048 West Harris County Regional Water Authority; bill 1049 BK 1960 LTD; 7132 FM1960 E Bldg A dep ref	6332 WT plants 6332 Lift Stations	1,500.00 750.00	
1037 Inframark LLC; inv 1135049/1135050 TXDOT/billing OP	6332 2878 residen eq 6332 6 <u>84</u> commerl eq	7,195.00 1,710.00	
1038 Atastocita John to Petarions Soahu, 12,374.63 6201 schedule & cost 17,374.63 6201 schedule & cost 17,944.02 6201 schedule & cost 17,944.02 6201 schedule & cost 17,944.02 6322 10210395 gen eng 6,522.55 6322 112210498/m1960wsses 8,250.00 6322 11210493/m1960wsses 8,250.00 6322 112105018RA/ERA 281.04 6322 112105018RA/ERA 281.04 6322 11210997opp/drng 2,060.95 6322 11210997opp/drng 2,060.95 6322 11210997opp/drng 2,060.95 6322 1120997opp/drng 2,060.95 6322	1037 Inframark LLC; inv 1135049/1135050 TXD 6235 Lift station #1 6235 r&m Lift stations 6332 admin 6235 r&m sewer 6135 r&m water 6135 r&m water 6135 inspections 6324 laboratory expenses 6342 chemicals wp 6235 TX DOT	ot/billing OP	
1039 BGE Inc; 11210493/97/99/501/504/506/11211186	6201 schedule B cost	21,374.63	
1041 Android Construction Serv LLC; PayEst 8 waterline replPH2. 57,543. 1042 D&M Tank LLC; PayEst 2 WP 1&2 rehab. 53,505. 1043 Ninyo & Moore; inv 255744 wtr1n repl ph2. 859. 1044 TCEQ; PHS0201594 wtr sys fee fy22. 7,308. 1045 Norton Rose Fulbright; inv 9495325259/4516-corr,Nov legal 7,571. 6320 legal fees 7,791.30 220.00- 1046 Hudson Energy; 5 loc. 502. 503. 503. 503. 503. 503. 503. 503. 503	1039 BGE Inc; 11210493/97/99/501/504/506/11 6322 10210395 gen eng 6322 11211186wp1/2reha 6322 11210493FM1960WSSBS 6322 11210497wtrlnrp12 6322 11210501RRA/ERA 6322 11210504KingsDrng	211186 6,522.55 9,905.66 8,250.00 4,800.00 281.24 6,492.35	38,312.75
1047 CenterPoint Energy; 5 loc. 1048 West Harris County Regional Water Authority; bill 1049 BK 1960 LTD; 7132 FM1960 E Bldg A dep ref	1041 Android Construction Serv LLC; PayEst 1042 p&M Tank LLC; PayEst 2 WP 1&2 rehab 1043 Ninyo & Moore; inv 255744 wtrln repl p 1044 TCEQ; PHS0201594 wtr sys fee fy22 1045 Norton Rose Fulbright; inv 9495325259/6320 legal fees 6320 TXdot corr324516	8 waterline replpH2 h2	2,674.00 57,543.78 53,505.00 859.25 7,308.35 7,571.30
1050 Chris/Caylee Debruyn; 19935 Eighteenth Fairway dep ref	1047 CenterPoint Energy; 5 loc	ority; bill ref	94.88
1054 Martin Gross; 20723 Atascocita shores, dep ref	1050 Chris/Caylee Debruyn; 19935 Eighteenth 1051 Vibrant Realty; 8207 Arrow Cove CT pyn 1052 Stephen Cernik; 20206 Atascocita Lake, 1053 Steve Whitney; 20414 Spoonwood, dep re 2161 customer meter depos 1150 less final bill	n Fairway dep ref nt ref pymt ref ef 65.00 56.00-	65.00 36.35 52.00 9.00
1056 David Bruce Brown; 19522 Gamble Oak, dep ref	1054 Martin Gross; 20723 Atascocita Shores, 1055 Claudia Arreola; 8607 Pines Place, dep 2161 customer meter depos	ref	65.00 49.00
1057 Ross Lamberth; 19607 Fairway Island, dep ref	1056 David Bruce Brown; 19522 Gamble Oak, o	dep ref	9.00
11/30-11/30	1057 Ross Lamberth; 19607 Fairway Island, o	dep ref 65.00	8.81
	11/30-11/30 13 receipts 29 current checks other disbursements	357,838.54 < 324,262.90	> > 144,558.18
GENERAL OPERATING FUNDS AVAILABLE December 16th, 2021 \$144,558	·		\$144,558.1

Operating Budget for Fiscal Year Ending 5/31/2022 Comparison as of 12/16/2021 Recap of Revenues and Expenditures

December 16, 2021 report

November 2021

	No	vember 2021				6 months	
	Cur	ent Period	Т	Annual	Fiscal	Year-to-Date	
DELENIES			Variance	I .		Budget	Variance
REVENUES	Actual	Budget	Variance	Budget	Actual	Budget	Variance
Operating Revenue	370,461.97	364,700	5,762	4,836,300	2,342,812.14	2,291,500	51,312
Water Revenue	44,872.53	65,000	(20,127)	700,000	312,563.08	400,000	(87,437)
Sewer Revenue	55,911.29	55,000	911	660,000	324,792.03	330,000	(5,208)
Surface Water Conversion	83,550.69	96,200	(12,649)	1,051,300	543,287.43	623,500	(80,213)
Shared LS(#1)	10,160.94	6,500	3,661	78,000	62,320.44	39,000	23,320
Penalty & Interest	6,845.47	6,000	845	72,000	37,408.58	36,000	1,409
Maintenance Taxes	15,000.00	0	15,000	510,000	30,000.00	0	30,000
Strategic Partnership Rev	154,121.05	136,000	18,121	1,765,000	1,032,195.68	863,000	169,196
Miscellaneous	0.00	. 0	0	0	244.90	0	245
Non-Operating Revenue	3,012.26	4,500	(1,488)	54,000	88,901.87	27,000	61,902
Taps & Inspections	2,835.20	2,500	335	30,000	85,178.95	15,000	70,179
Interest Income	177.06	2,000	(1,823)	24,000	3,722.92	12,000	(8,277)
Miscellaneous	0.00	0	0	0	0.00	0	0
TOTAL REVENUES	373,474.23	369,200	4,274	4,890,300	2,431,714.01	2,318,500	113,214
	Cur	rent Period		Annual	Fiscal	Year-to-Date	
EVDENDITUDES	•		Variance	Budget	Actual		
EXPENDITURES	Actual	Budget	Variance	Duuget	Actual	Budget	Variance
Operating	150,228.41	308,863	158,635	3,233,739	1,620,591.88	1,702,073	81,481
District Management	831.13	38,780	37,949	55,183	53,431.51	44,775	(8,657)
District Consultants	24,479.01	25,435	956	330,720	182,608.73	176,110	(6,499)
District Operations	124,918.27	244,648	119,730	2,847,836	1,384,551.64	1,481,188	96,636
Non-Operating	183,356.33	250,000	66,644	2,910,500	1,523,906.90	1,763,500	239,593
TOTAL EXPENDITURES	333,584.74	558,863	225,278	6,144,239	3,144,498.78	3,465,573	321,074
SURPLUS OR (DEFICIT)	39,889.49	(189,663)	229,552	(1,253,939)	(712,784.77)	(1,147,073)	434,288
Net Operating Income	220,233.56	55,837	164,397	1,602,561	722,220.26	589,427	132,793
Net Non-Operating Income	(180,344.07)	(245,500)		(2,856,500)	(1,435,005.03)	(1,736,500)	301,495
		0	indicates an unfa	vorable variance			
Beginning Balance	7,351,757.92				8,099,504.63		
Net Surplus or (Deficit)	39,889.49				(712,784.77)		
Deposits Received	3,124.50				12,128.05		
Deposits Refunded	(994.60)				(5,070.60)		
Ending Balance	7,393,777.31			-	7,393,777.31		
Enamy Balance	1,000,711101	0.00			.,,.		
Cash Report Balance	7,393,777.31						
Customer Deposits	204,700.54					144,558.18	OR .
Operating Reserve	2,000,000.00					7,249,219.13	
	4,000,000.00				-	7,393,777.31	
Capital Projects Reserve	· ·					1,000,111,01	
Debt Service Reserve	0.00						
Net Funds Available	1,189,076.77						

Operating Budget for Fiscal Year Ending 5/31/2022 Comparison as of 12/16/2021 Breakout of Expenditures

						6 months	
		rrent Period		Annual			Year-to-Date
	Actual	Budget	Variance	Budget	Actual	Budget	Variance
EXPENDITURES				## 400	FO 404 F4	44 77 5	
DISTRICT MANAGEMENT	831.13	38,780.00	37,949	55,183	53,431.51	44,775	(8,657)
Director Fees	900.00	900.00	0	13,350 503	7,200.00 688.47	6,900 195	(300)
Payroll Tax	-68.87 0.00	200.00 0.00	269 0	3,000	0.00	0	(493) 0
Election Expense	0.00	0.00	0	650	3,344.04	0	(3,344)
Travel Expenses/Registration Membership Dues	0.00	680.00	680	680	700.00	680	(20)
Insurance & Bonds	0.00	37,000.00	37,000	37,000	41,499.00	37,000	(4,499)
DISTRICT CONSULTANTS	24,479.01	25,435.00	956	330,720	182,608.73	176,110	(6,499)
Legal Fees	7,791.30	5,000.00	(2,791)	60,000	37,965.52	28,000	(9,966)
Auditing Fees	0.00	0.00	0	17,500	17,500.00	17,500	0
Engineering - General	3,120.67	7,000.00	3,879	92,000	44,694.13	50,000	5,306
Financial Advisor Fees	0.00	0.00	0	0	0.00	0	0
Accounting Fees	2,390.00	1,935.00	(455)	23,220	12,812.50	11,610	(1,203)
Operator	11,177.04	11,500.00	323	138,000	69,636.58	69,000.00	(637)
Operator Fees - General	11,177.04	11,500.00	323	138,000	69,636.58	69,000	(637)
Operator Fees - Special	0.00	0.00	0	0	0.00	0	0
DISTRICT OPERATIONS	124,918.27	244,648.00	119,730	2,847,836	1,384,551.64	1,481,188	96,636
Repairs and Maintenance	55,217.08	70,000.00	14,783	840,000 180,000	448,418.79 56,599.38	420,000 90,000	(28,419)
R&M - Water Plant	9,028.17	15,000.00	5,972	•	261,697.60	150,000	33,401
R&M - Water Distribution	27,946.77	25,000.00 25,000.00	(2,947)	300,000	130,121.81	150,000	(111,698)
R&M - Wastewater Collection	18,242.14	•	6,758	300,000 60,000	0.00	30,000	19,878
R&M - Storm Water Collection	0.00	5,000.00	5,000	00,000	0.00	30,000	30,000 0
R&M - General	0.00	0.00 38,698.00	0	396,886	131,357.90	164,688	
Atascocita Central Plant	39,318.65	21,360.00	(621)	256,330	128,247.78	128,160	33,330
Purchased Sewer Service "B"	21,374.63		(15)	-	103,978.17	104,028	(88) 50
Purchased Sewer Service "C"	17,944.02	17,338.00	(606)	208,056 -67,500	-100,868.05	(67,500)	
Major Repairs / Adjustments	0.00	0.00	0	30,000	40,599.18	15,000	33,368
R&M - Shared Lift Stations **	0.00 0.00	2,500.00 0.00	2,500 0	30,000	0.00	15,000	(25,599) 0
Bulk Water Purchased				6,000	3,806.46	3,000	(806)
Laboratory Fees	1,546.00 5,466.73	500.00 3,000.00	(1,046)	36,000	25,550.83	18,000	
Chemicals Permits & Assessments	7,308.35	7,000.00	(2,467) (308)	13,400	7,308.35	7,000	(7,551) (308)
WHCRWA	0.00	102,500.00	102,500	1,274,500	592,796.25	728,000	135,204
Utilities	9,502.79	9,700.00	102,300	118,300	56,264.21	59,500	3,236
Office Expense, Postage	3,884.67	4,000.00	115	51,000	25,235.30	25,500	265
District Communications	0.00	250.00	250	3,750	0.00	1,500	1,500
Drainage Channel Maint(Stuckey's)	2,674.00	6,500.00	3,826	78,000	42,404.37	39,000	(3,404)
Miscellaneous	0.00	0.00	0	0	10,810.00	0	(10,810)
NON-OPERATING	183,356.33	250,000	66,644	2,910,500	1,523,907	1,763,500	390,621
Cost of Taps and Inspections	1,515.57	1,500.00	(16)	19,000	22,199.08	10,000	(12,199
Major Projects	146,868.68	210,000.00	63,131	2,435,000	1,272,318.59	1,505,000	383,709
131-151 Interconnect	0.00	0.00	0	0	0.00	0	a
WP#2 HPT Addition	0.00	0.00	0	0	0.00	0	a
Waterline Replacement Ph. 1	0.00	0.00		0	0.00	0	0
Waterline Replacement Ph. 2	58,403.03	210,000.00		1,470,000	876,290.81	1,260,000	383,709
Waterline Replacement Ph. 3	0.00	0.00		550,000	0.00	0	Ü
Lift Station Nos. 2 & 3 Rehab	0.00	0.00	0	180,000	98,658.00	180,000	81,342
Water Plant Rehabilitation	53,505.00	0.00		120,000	98,640.00	0	(98,640
FM 1960 Utility Relocation	34,960.65	0.00		0	198,361.98	0	(198,362
Smart Meters	0.00	0.00		115,000	367.80	65,000	64,632
Weir & Slope Rebuild	0.00	0.00					
Engineering on Major Projects	34,972.08	38,500.00		456,500 0	229,389.23 0.00	248,500 0	19,111 0
WP#2 HPT Addition	0.00 4,800.00	0.00 5,000.00		60,000	50,800.00	55,000	
Waterline Replacement Ph. 2	4,800.00	12,500.00		127,000	45,560.46	75,000	4,200 29,440
Waterline Replacement Ph. 3	0.00	0.00		120,000	0.00	75,000	29,440
Waterline Replacement Ph. 4	0.00	0.00		7,500	11,615.00	7,500	
Lift Station Nos. 2 & 3 Rehab	9,905.66	5,000.00		30,000	25,750.83	15,000	(4,11:
Water Plant Rehabilitation	8,250.00	15,000.00		100,000	81,887.15	75,000	(10,75
FM 1960 Utility Relocation					430.00		(6,88
Legal-FM 1960 Utility Reloc	-220.00	1,000.00		12,000		20,000	19,57
RRA/ERA AWIA S/B 0.00 Kings River Dr Drainage Impr	-1,109.37 13,345.79	0.00 0.00		0	0.00 13,345.79	1,000 0	1,000 (13,340
			,			2 465 572	
TOTAL EXPENDITURES	333,584.74	558,863.00	225,278	6,144,239	3,144,498.78	3,465,573	472,10

HARRIS COUNTY M.U.D. # 132 Total Actuals for year end 5/31/2022 Recap of Revenues and Expenditures

REVENUES	Actuals June	Actuals July	Actuals August	Actuals September	Actuals October	Actuals November	Actuals December	Actuals January	Actuals February	Actuals March	Actuals April	Forecast May	Total Actuals
Operating Revenue	376,678	387,134	351,616	464.634	392,289	370,462	0	o o	Ō	0	. 0	0	2,342,812
Water Revenue	32,113	57,632	40,321	79,758	57,866	44,873							312,563
Sewer Revenue	49,907	55,099	50,908	59,063	53,904	55,911		•					324,792
Surface Water Conversion	71,499	87,618	81,956	121,955	96,709	83,551							543,287
Shared Lift Station (#1)	6,307	21,905	6,086	0	17,862	10,161							62,320
Penalty & Interest	5,105	5,106	6,752	6,420	7,180	6,845							37,409
Maintenance Taxes	. 0	10,000	0	5,000	0	15,000							30,000
Strategic Partnership Rev	211,645	149,631	165,594	192,437	158,767	154,121							1,032,196
Miscellaneous	102	143	0	0	0	0							245
Non-Operating Revenue	2,820	4,256	2,883	4,969	70,961	3,012	0	0	0	0	0	0	88,902
Taps & Inspections	2,406	2.385	2,245	4,525	70,782	2,835							85,179
Interest Income	415	1,870.39	638	444	179	177							3,723
Miscellaneous	0	. 0	0	0	0	0							0
TOTAL REVENUES	379,498	391,390	354,499	469,603	463,250	373,474	0	0	0	0	0	0	2,431,714
TOTAL EXPENDITURES	511,453	533,946	281,860	907,512	576,142	333,585	0	0	0	0	0	0	3,144,499
	2,			,	•								
Beginning Balance	8,099,505	7,969,427	7,827,820	7,901,549	7,464,527	7,351,758	7,393,777	7,393,777	7,393,777	7,393,777	7,393,777	7,393,777	8,099,505
SURPLUS OR (DEFICIT)	(131,954)	(142,557)	72,639	(437,909)	(112,893)	39,889	0	0	0	0	0	0	(712,785)
Deposits Received	2,352	1,480	1,090	2,032	2,050								12,128
Deposits Refunded	-475	-530	0,000	-1,145	-1.926	•							-5,071
Ending Cash Report Balance	7,969,427	7,827,820	7,901,549	7,464,527	7,351,758		7,393,777	7,393,777	7,393,777	7,393,777	7,393,777	7,393,777	7,393,777
Ending Cash Nepolt Balance	1,303,421	1,021,020	7,501,545	7,404,027	7,001,100	7,000,777	,,000,,,,,	,,000,,	.,,	.,,	1.2.2.	, ,	. ,
Cash Report Balance	7,969,427	7,827,820	7,901,549	7,464,527	7,351,758	7,393,777	7,393,777	7,393,777	7,393,777	7,393,777	7,393,777	7,393,777	7,393,777
Customer Deposits On File	204,701	204,701	204,701	204,701	204,701	204,701							1,228,203
Operating Reserve	2,000,000	2,000,000	2,000,000	2,000,000	2,000,000	2,000,000							12,000,000
Capital Projects Reserve	4,000,000	4,000,000	4,000,000	4,000,000	4,000,000								24,000,000
Debt Service Reserve	0	0	0	0	0	0	0	0	0	0	0	0	0
			1,696,849	1,259,826	1,147,057		7,393,777	7,393,777	7,393,777	7,393,777	7,393,777	7,393,777	-29,834,426
Net Funds Available	1,764,727	1,623,120	1,090,049	1,209,020	1,147,057	1,109,077	1,585,111	1,000,111	1,000,111	1,000,111	1,000,111	.,000,777	

HARRIS COUNTY M.U.D. # 132 Total Actuals for year end 5/31/2022 Breakout of Expenditures

EVERANDE (DEC	Actuals	Actuals	Actuals August	Actuals September	Actuals October	Actuals November	Actuals December	Actuals January	Actuals February	Actuals March	Actuals April	Forecast May	Total Actuals
EXPENDITURES DISTRICT MANAGEMENT	June 4,506	July 3,115	August 970	1,118	42,892	831	0	0	0	0	0	0	53,432
Director Fees	2,100	1,500	1,050	900	750	900							7,200
Payroll Tax	367	(115)	(80)	643	(57)	(69)							688
Election Expense	0	0	0	0	0	0							0 3,344
Travel Expenses/Registration	2,039	1,730	0	(425) 0	0 700	0							700
Membership Dues	0	0	0	0	41,499	0							41,499
Insurance & Bonds	U	U	U	Ü	41,400	ŭ							•
DISTRICT CONSULTANTS	38,420	29,251	25,431	33,135	31,892	24,479	0	0	0	0	0	0	182,609
Legal Fees	3,573	7,447	5,191	7,423	6,540	7,791							37,966 17,500
Auditing Fees	14,000	0	0	3,500	0	0 3,121							44,694
Engineering Fees	7,578 0	8,071 0	6,101 0	8,796 0	11,027 0	3,121							0
Financial Advisor Fees Accounting Fees	1,935	1,968	1,935	1,935	2,650	2.390							12,813
Operator	11,335	11,765	12,205	11,480	11,675	11,177	0	0	0	0	0	0	69,637
Operator Fees - General	11,335	11,765	12,205	11,480	11,675	11,177							69,637
Operator Fees - Special	0	0	0	0	0	0							0
DIOTRIOT OPERATIONS	246,721	236,355	147,128	296,875	332,555	124,918	0	0	0	0	0	0	1,384,552
DISTRICT OPERATIONS Repairs and Maintenance	24,979	92,927	61,450	161,978	51,868	55,217	0	0	0	0	0	0	448,419
R&M - Water Plant	4,492	9,920	4,416	16,599	12,143	9,028							56,599
R&M - Water Distribution	15,671	59,704	29,913	105,957	22,506	27,947							261,698
R&M - Wastewater Collection	4,816	23,303	27,121	39,422	17,218	18,242							130,122
R&M - Storm Water Collection	0	0	0	0	0	0							0
R&M - General	0	0	0	0	0	0 39,319	0	0	0	0	0	o	131,358
Atascocita Central Plant	38,552 21,375	37,992 21,375	38,282 21,375	(61,319) 21,375	38,532 21,375	21,375	U	U	U	Ů	J	ŭ	128,248
Purchased Sewer Service "B" Purchased Sewer Service "C"	17,178	16,617	16,907	18,174	17,158	17,944							103,978
Major Repairs / Adjustments	0	0	0	(100,868)	0	0							-100,868
Shared Lift Stations Operations	40,599	0	0	o o	0	0							40,599
Bulk Water Purchased	0	0	0	0	0	0							0
Laboratory Fees	536	678	606	0	441	1,546							3,806 25,551
Chemicals	3,008 0	4,580 0	2,952 0	7,066 0	2,478 0	5,467 7,308							7,308
Permits & Assessments WHCRWA	107.692	93,156	20,300	145,435	226,213	0,500							592,796
Utilities	3.841	144	19,337	11,556	11,884	9,503							56,264
Office Expense, Postage	3,780	4,880	4,201	5,941	2,550	3,885							25,235
District Communications	0	0	0	0	0	0							0
Drainage Channel Maintenenace	23,734	1,999	0	11,498	2,499	2,674							42,404 10,810
Miscellaneous*	0	0	0	14,721	(3,911)	0							0
NON-OPERATING	221,805	265,226	108,331	576,385	168,804	183,356	0	0	0	0	0	0	1,753,296
Cost of Taps and Inspections	1,541	1,135	0	3,723	14,285	1,516	_	_	_	0		0	22,199
Major Projects	168,352	215,563	1,589	618,122	121,824	146,869	0	0	0	U	0	U	1,272,319 0
131-151 Interconnect	0	0	0	0	0	0							0
WP#2 HPT Addition Waterline Replacement Ph. 1	0	0	0	0	0	0							0
Waterline Replacement Ph. 2	110,644	174,613	1,589	456,143	74,898	58.403							876,291
Waterline Replacement Ph. 3	0	0	0	0	0	0							0
Lift Station Nos. 2 & 3 Rehab	57,708	40,950	0	0	0	0							98,658
Water Plant Rehabilitation	0	0	0	0	45,135	53,505							98,640 198,362
FM 1960 Utility Relocation	0	0	0	161,979 0	1,423 368	34,961 0							368
Smart Meters	0	0	0	0	308	0							0
Weir & Slope Rebuild Engineering on Major Projects	51,912	48,527	106,742	(45,460)	32,695	34,972	0	0	0	0	0	0	458,778
WP#2 HPT Addition	07,512	0	0	0	0	0	_						229,389
Waterline Replacement Ph. 2	12,100	8,100	8,100	9,600	8,100	4,800							50,800
Waterline Replacement Ph. 3	12,500	14,090	6,470	6,250	6,250	0							45,560 0
Waterline Replacement Ph. 4	0	0	0	0	1.460	0							11,615
Lift Station Nos. 2 & 3 Rehab	1,675 0	1,105 4,364	7,375 2,355	0	1,460 9,126	9,906							25,751
Water Plant Rehabilitation FM 1960 Utility Relocation	25.637	4,364 18,000	82,442	(58,442)	6,000	8,250							81,887
Legal-FM 1960 Utility Reloc	25,057	0,000	02,442	0	650	(220)							430
RRA/ERA AWIA	ŏ	2,868	ō	(2,868)	1,109	(1,109)							0
Kings River Dr Drainage Impr	0	. 0	0	0	0	13,346							13,346
TOTAL EXPENDITURES	511,453	533,946	281,860	907,512	576,142	333,585	0	0	0	0	0	0	3,144,499

HC MUD 132 - City of Houston SPA Revenue

2013-2014	\$1,474,848.66
2014-2015	\$1,371,303.15
2015-2016	\$1,662,643.30
2016-2017	\$1,689,937.27
2017-2018	\$1,789,328.31

2018-2019				2019-2020			
Report date	Chck date	SPA date	<u>Amount</u>	Report date	Chck date	SPA date	<u>Amount</u>
7/19/2018	6/7/18	Mar 2018	177,157.32	7/18/2019	6/7/19	Mar 2019	152,017.84
8/16/2018	7/6/18	Apr 2018	132,507.43	8/15/2019	7/15/19	Apr 2019	139,490.52
9/20/2018	8/14/18	May 2018	144,374.99	9/19/2019	8/8/19	May 2019	138,741.56
10/18/2018	9/7/18	Jun 2018	158,981.06	10/17/2019	9/16/19	June 2019	161,104.01
11/15/2018	10/10/18	Jul 2018	132,991.92	11/21/2019	10/10/19	July 2019	136,418.68
12/13/2018	11/9/18	Aug 2018	132,986.54	12/19/2019	11/13/19	Aug 2019	133,792.89
1/17/2019	12/10/18	Sept 2018	147,739.96	1/16/2020	12/6/19	Sep 2019	155,461.86
2/21/2019	1/9/19	Oct 2018	145,314.89	2/20/2020	1/13/20	Oct 2019	137,557.60
3/21/2019	2/7/19	Nov 2018	129,390.52	3/19/2020	2/7/20	Nov 2019	149,539.09
4/18/2019	3/7/19	Dec 2018	196,350.53	4/16/2020	3/7/20	Dec 2019	205,115.59
5/16/2019	4/4/19	Jan 2019	113,547.83	5/21/2020	4/14/20	Jan 2020	125,736.55
6/20/2019	5/10/19	Feb 2019	132,871.83	6/18/2020	5/8/20	Feb 2020	113,811.76
	Total		\$1,744,214.82		Total		\$1,748,787.95

2020-2021				2021-2022			
Report date	Chck date	SPA date	<u>Amount</u>	Report date	Chck date	SPA date	<u>Amount</u>
7/16/2020	7/10/20	Mar 2020	147,691.11	7/15/2021	6/8/21	Mar 2021	211,645.44
8/20/2020	7/10/20	Apr 2020	122,005.57	8/19/2021	7/12/21	Apr 2021	149,631.07
9/17/2020	8/7/20	May 2020	148,029.99	9/16/2021	8/9/21	May 2021	165,594.24
10/15/2020	9/10/20	Jun 2020	169,937.67	10/21/2021	9/9/21	Jun 2021	192,436.73
11/19/2020	10/14/20	Jul 2020	138,251.12	11/18/2021	10/11/21	Jul 2021	158,767.15
12/17/2020	11/6/20	Aug 2020	138,697.72	12/16/2021	11/3/21	Aug 2021	154,121.05
1/21/2021	12/7/20	Sept 2020	164,238.83				
2/18/2021	1/8/21	Oct 2020	141,481.17				
3/18/2021	2/5/21	Nov 2020	147,791.40				
4/15/2021	3/5/21	Dec 2020	205,706.02				
5/20/2021	4/8/21	Jan 2021	130,554.68				
6/16/2021	5/7/21	Feb 2021	128,503.35				
	Total		\$1,782,888.63		Total		\$1,032,195.68

Total Collected \$14,296,147.77



Water District Bookkeeping

12/16/2021

Billing NOVEMBER 2021

HARRIS COUNTY MUNICIPAL UTILITY DISTRICT # 132

PRORATA SHARE OF COSTS FOR 8411 FM 1960 E LIFT STATION #1

Billing for invoices p	aid through cash reports for:	HC #132	HC #151	HC #153	Total	
OCTOBER 2021						1
End of Fiscal Year 5	3/31/22	2,058	380	1,292	3,729	Connections
		55.18%	10.18%	34.64%	100.00%	
	UTILITIES					CK#
10/20-11/18	Hudson Energy @8411 FM1960E	1,047.28	193.21	657.45	1,897.94	1026
	Hudson Energy @8411 FM1960E	0.00	0.00	0.00	0.00	
10/20-11/18	CenterPoint @8411 FM1960E 6989363-4	21.10	3.89	13.24	38.23	1027
	CenterPoint @8411 FM1960E 6989363-4	0.00	0.00	0.00	0.00	
	<u>OPERATIONS</u>					
10/1-10/31	Repairs and Maintenance LS1/ST	5,691.62	1,050.03	3,572.99	10,314.64	1037
NOV	Mowing LS1 Stuckeys inv	33.11	6.11	20.78	60.00	1040
	Mowing LS1 Stuckeys inv	0.00	0.00	0.00	0.00	
	CURRENT BALANCE DUE	6,793.10	1,253.24	4,264.46	12,310.81	:
	PRIOR BALANCE DUE		0.00	0.00		
	TOTAL BALANCE DUE		1,253.24	4,264.46		

Please make your check payable to: Harris County MUD #132 c/o Myrtle Cruz, Inc 3401 Louisiana Street Ste 400 Houston, TX 77002-9552

If you have any questions, please don't hesitate to call or email: Karrie Kay, bookkeeper for the district 713-759-1368 x125 kay@mcruz.com

HC MUD 132 TexStar Logic Rate Sheet

	•	Oxotal Logio Ita	011001		
					Manufact Datases
<u>Rate</u>	<u>Net.Asset.Value.</u>	<u>Deposits</u>	<u>Withdrawals</u>	<u>Account Balance</u>	<u> Market Balance</u>
0.6951	1.000280	\$2,157,027.62	-\$377,981.89	\$1,779,045.73	\$1,779,492.27
1.1643	1.020593	\$1,544,156.21	\$0.00	\$3,323,201.94	\$3,908,750.12
2.0575	1.275583	\$2,303,394.52	\$0.00	\$5,626,596.46	\$7,314,575.40
2.3387	1.150061	\$1,149,687.06	\$1,546,381.64	\$8,322,665.16	\$8,323,214.46
0.7475	1.000779	\$569,625.62	-\$2,524,678.87	\$6,367,611.91	\$6,369,719.59
0.1289	1.000160	\$705.63	\$0.00		\$6,369,336.47
0.1007	1.000150	\$0.00	\$0.00	\$6,368,317.54	\$6,369,272.79
0.0964	1.000145	\$491.79	\$0.00	\$6,368,809.33	\$6,369,732.81
0.0113	1.00013	\$966.86	\$0.00	\$6,369,776.19	\$6,370,604.26
0.0100	1.00011	\$0.00	-\$100,000.00	\$6,269,776.19	\$6,270,465.87
0.0607	1.00040	\$409.09	-\$150,000.00	\$6,120,185.28	\$6,122,633.35
0.0518	1.000055	\$305.63	-\$155,000.00	\$5,965,490.91	\$5,965,819.01
0.0389	1.000054	\$272.83	\$0.00	\$5,965,763.74	\$5,966,085.89
0.0364	1.000038	\$200.21	-\$500,000.00	\$5,465,963.95	\$5,466,171.66
0.0359	0.999950	\$178.61	\$0.00	\$5,466,142.56	\$5,465,869.25
0.0391	0.999858	\$176.66	\$15,000.00	\$5,481,319.22	\$5,480,540.87
	1.1643 2.0575 2.3387 0.7475 0.1289 0.1007 0.0964 0.0113 0.0100 0.0607 0.0518 0.0389 0.0364 0.0359	Rate Net.Asset.Value. 0.6951 1.000280 1.1643 1.020593 2.0575 1.275583 2.3387 1.150061 0.7475 1.000779 0.1289 1.000160 0.1007 1.000150 0.0964 1.000145 0.0113 1.00013 0.0100 1.00011 0.0607 1.00040 0.0518 1.000055 0.0389 1.000038 0.0359 0.999950	Rate Net.Asset.Value. Deposits 0.6951 1.000280 \$2,157,027.62 1.1643 1.020593 \$1,544,156.21 2.0575 1.275583 \$2,303,394.52 2.3387 1.150061 \$1,149,687.06 0.7475 1.000779 \$569,625.62 0.1289 1.000160 \$705.63 0.1007 1.000150 \$0.00 0.0964 1.000145 \$491.79 0.0113 1.00013 \$966.86 0.0100 1.00011 \$0.00 0.0607 1.00040 \$409.09 0.0518 1.000055 \$305.63 0.0389 1.000054 \$272.83 0.0364 1.000038 \$200.21 0.0359 0.999950 \$178.61	0.6951 1.000280 \$2,157,027.62 -\$377,981.89 1.1643 1.020593 \$1,544,156.21 \$0.00 2.0575 1.275583 \$2,303,394.52 \$0.00 2.3387 1.150061 \$1,149,687.06 \$1,546,381.64 0.7475 1.000779 \$569,625.62 -\$2,524,678.87 0.1289 1.000160 \$705.63 \$0.00 0.1007 1.000150 \$0.00 \$0.00 0.0964 1.000145 \$491.79 \$0.00 0.0113 1.00013 \$966.86 \$0.00 0.0100 1.00011 \$0.00 -\$100,000.00 0.0607 1.00040 \$409.09 -\$150,000.00 0.0389 1.000054 \$272.83 \$0.00 0.0364 1.000038 \$200.21 -\$500,000.00 0.0359 0.999950 \$178.61 \$0.00	Rate Net.Asset.Value. Deposits Withdrawals Account Balance 0.6951 1.000280 \$2,157,027.62 -\$377,981.89 \$1,779,045.73 1.1643 1.020593 \$1,544,156.21 \$0.00 \$3,323,201.94 2.0575 1.275583 \$2,303,394.52 \$0.00 \$5,626,596.46 2.3387 1.150061 \$1,149,687.06 \$1,546,381.64 \$8,322,665.16 0.7475 1.000779 \$569,625.62 -\$2,524,678.87 \$6,367,611.91 0.1289 1.000160 \$705.63 \$0.00 \$6,368,317.54 0.1007 1.000150 \$0.00 \$0.00 \$6,368,317.54 0.0964 1.000145 \$491.79 \$0.00 \$6,368,809.33 0.0113 1.00013 \$966.86 \$0.00 \$6,369,776.19 0.0607 1.00040 \$409.09 -\$150,000.00 \$6,120,185.28 0.0518 1.000055 \$305.63 -\$155,000.00 \$5,965,490.91 0.0389 1.000054 \$272.83 \$0.00 \$5,465,963.95 0.0359 <t< td=""></t<>

INVESTMENT REPORT, AUTHORIZATION AND REVIEW

Report for

Harris County MUD #132 AAAm Prepared for the reporting period ("Period") from

11/1/2021

to

11/30/2021

11

70'0'II						· · · · · · · · · · · · · · · · · · ·			
Investment Pools	Rate	Beginning Value for Period			Gain (Loss) to	Deposits or	Ending Value for Period		
fund		Book	N.A.V.	Market	Market Value	(Withdrawals)	Book	N.A.V.	Market
OP Logic (TexStar)	0.0391%	5,466,142.56	0.99995	5,465,869.25	0.00	15,176.66	5,481,319.22	0.999858	5,480,540.87
3. 23. (13. 13. 13. 13. 13. 13. 13. 13. 13. 13.	0.0391%	5,466,142.56		5,465,869.25	0.00	15,176.66	5,481,319.22		5,480,540.87

Certificates of Deposits		Purchase	Term in	Begin Value	Interest accrued	Deposits or	Ending Value	Date of	Date of
fund		Value	Days	for Period	this period	(Withdrawals)	for Period	Purchase	Maturity
OA Spirit of Texas	0.20%	244,343.38	181	244,680.77	(95.06)	0.00	244,585.72	2/22/2021	8/22/2021
OA Veritex Bank	0.30%	244,673,62	365	244,820.42	60.33	0.00	244,880.75	8/20/2021	8/20/2022
OA Wallis State Bank	0.25%	240,000.00	365	240,391.23	49.32	0.00	240,440.55	3/8/2021	3/8/2022
OA Texan Bank	0.45%	241,564.66		241,910.13		0.00	242,002.06	7/8/2021	7/8/2022
OA Allegiance Bank	0.25%	240,000.00		240,488.22		0.00	240,537.53	1/8/2021	1/8/2022
C/T / mogranico Danit	0.4806%	1,210,581.66	365	1,212,290.78		0.00	1,212,446.61		124
		.,—,							
total investments	0.0683%	6,676,724.22	365	6,678,160.03	155.83	15,176.66	6,693,765.83	wam:	23
total investments	0.000370	0,010,124.22	000	0,070,100.00	100.00	,	-,,		

Compliance Statement.

The investments (reported on above) for the Period are in compliance with the investment strategy expressed

in the District's Investment Policy and the Public Funds Investment Act.

Review.

This report and the District's Investment Policy are submitted to the Board for its review and to make any changes thereto as determined by the Board to be necessary and prudent for the management of District funds.

Signatures.

Myrtle Cruz, Inc. Vinvest.xls version 2.4

Investment Officer

(please sign & date)

Mary Jarmon - Recent PFIA Training Date: 10/20/21

Bookkeeper (Myrtle Cruz,

Karrie Kav





Harris County MUD 132
Operations Report for the month of
November
12/16/2021

Allen Jenkins Senior Account Manager

Executive Summary

Previous Meeting Action Item Status

Item	Location	Description	Status
		_	

Current Items Requiring Board Approval

Request	Location	Description	Est. Cost
Replace BP # 2	WP # 2	Pump and motor bad	\$33,222.00

Compliance Summary

- Water Distribution -- Monthly Bacteriological Samples were taken throughout the district. All came back compliant (no coliform found; no E. coli found).
- Current Annual Avg. CL2 Res.1.92 Mg/l
- Wastewater Collection All Compliant

Operations Summary:

- Potable Water Production
- Total water Billed for the month 20,170,000
- Total water Pumped for the month 24,519,000
- Accountability 85.9%
- Potable Water Distribution
- Repaired 2 water line leaks
- Replaced the Jacket heater on the generator at WP # 1
- Performed Miscellaneous repairs for TX dot Project

- Sanitary Sewer Collection
- Generator rental for LS # 1
- Cleaned LS # 1 and # 3 Per PM schedule
- Wired up District Generator at LS # 1
- Cleaned Check Valves at LS # 1
- Removed a sewer Stoppage at 20224 Sunny Shores
- Builder Services / Inspection
- Customer Care
- Delinquent letters mailed 93 on 11/8
- Delinquent Tags Hung 35 on 11/22
- Disconnects for non-Payment 21 on 11/29
- There are no accounts for Consideration to write offs this month.
- There are 6 accounts for Consideration to send to Collections this month totaling \$429.29

Date: 12-6-21



To: Allen Jenkins/ Laura Zito

Company: Inframark

E-MAILED 12-6-21

From: Cory Brown

Subject: Repair/ Replacement evaluation cost

WO# 2660359

Inframark 13931 Service Center Rd Tomball, TX 77377

Tel 713-875-6959 Maintenance Department

DISTRICT / PLANT:

HC132 Water Plant 2

EQUIPMENT/ PARTS/SERVICES:

Replace booster pump 2. 3 Stage Pump and 40hp US VHS Motor

THE FOLLOWING IS A QUOTE FOR YOUR CONSIDERATION FROM:

Inframark/ Northside Electric

VENDOR'S ESTIMATE:

\$24132.00 Replacement pump \$5590.00 Replacement motor \$3500.00 IM Labor \$33222.00 Estimated total

DISTRICT MARKUP NOT INCLUDED IN PRICING OF PARTS/ MATERIAL

Please advise me of your decision. Thank You,

Cory Brown



QUOTE

0070679 **Service Job Number:**

> Ship Date: 12/3/2021

2518 McAllister Houston, TX 77092 O: 713-869-2111 F: 713-869-2108 Specializing in electric motor sales and rebuilding for over 50 years.

So	ld	To
-	ıu	

Date:

INFRAMARK INFRASTRUCTURE SERVICES ATTN: ACCOUNTS PAYABLE

Ship To:

INFRAMARK WATER & INFRASTRUCTURE SERVICES 283 LOCKHAVEN STE 214 HOUSTON, TX 77073

283 LOCKHAVEN STE 214 HOUSTON, TX 77073 **Confirm To:** DΡ

Customer P.O.	Ship VIA CPU	Customer Number:		
Description		Qu	antity	Price
HC MUD # 132 W/P	#2, B/P # 2		\$ 2	
REPAIR FAIRBANK NO NAME TAG. 3-S	S TURBINE PUM STAGE, 8" DISCHARGE,		1	
IMPELLER HAS CR TEAR DOWN & INS CLEAN AND SAND REPLACE PUMP S	ACKS. SPECT BLAST	ANICAL SEAL FAILURE, LOWER		
	LLER ER LOCKING COLLET ET SCREWS ON SAND CO S LLERS & PAINT	DLLAR		
NEW NATIONAL TU MODEL # J11LC-03 TEST AND INSPEC LEAD TIME 10-12 V	} :T		1	24,132.00
				Continued
Quote is valid for 30 da			Net Order:	24,132.00
Net 30 terms with approprice quoted is F.O.B.			Freight Amount:	0.00
Signature:			Sales Tax:	0.00
Print Name:			Order Balance:	24.132.00



QUOTE

Service Job Number: 0070679

Ship Date: 12/3/2021

2518 McAllister Houston, TX 77092 O: 713-869-2111 F: 713-869-2108 Specializing in electric motor sales and rebuilding for over 50 years.

C ~		T	
->0	n		

INFRAMARK
INFRASTRUCTURE SERVICES
ATTN: ACCOUNTS PAYABLE
283 LOCKHAVEN STE 214
HOUSTON, TX 77073

Confirm To:

DP

Ship To:

INFRAMARK WATER & INFRASTRUCTURE SERVICES 283 LOCKHAVEN STE 214 HOUSTON, TX 77073

Customer P.O.	Ship VIA CPU	Customer Number: INFRAMA	
Description		Quantity	Price

NOTE: IF THE REPAIR AND THE REPLACEMENT OPTIONS ARE DECLINED THERE WILL BE A

TEAR DOWN AND INSPECTION FEE OF \$750.00

NOTE: WE ARE UNABLE TO QUOTE THE REPAIR OR FAIRBANKS
REPLACEMENT PUMP AS
FAIRBANKS IS NOT ABLE TO IDENTIFY THE PUMP WITHOUT THE MODEL
AND SERIAL NUMBERS.

 Quote is valid for 30 days.
 Net Order:
 24,132.00

 Net 30 terms with approved credit.
 Freight Amount:
 0.00

 Signature:
 Sales Tax:
 0.00

 Print Name:
 Order Balance:
 24,132.00



QUOTE

Service Job Number: 0070680

> Ship Date: 12/3/2021

> > 3,219.00

3,219.00

0.00

0.00

Net Order:

Sales Tax:

Freight Amount:

Order Balance:

2518 McAllister Houston, TX 77092 O: 713-869-2111 F: 713-869-2108

Specializing in electric motor sales and rebuilding for over 50 years.

So	ld	To
-	ıu	

INFRAMARK INFRASTRUCTURE SERVICES ATTN: ACCOUNTS PAYABLE 283 LOCKHAVEN STE 214 HOUSTON, TX 77073

Confirm To:

Quote is valid for 30 days.

Signature:

Date:

Print Name:

Net 30 terms with approved credit. Price quoted is F.O.B. shipping point.

Ship To:

INFRAMARK WATER & INFRASTRUCTURE SERVICES 283 LOCKHAVEN STE 214 HOUSTON, TX 77073

Customer P.O.	Ship VIA	Customer Num	her:	
	CPU	INFRAMA		
Description			Quantity	Price
HC MUD # 132, W/F	P # 2, B/P # 2 MOTOR	(
•	'HS MOTOR 'PE: RUS, ID # X10-7657286 24TP FRAME, MFG. DATE:	/ /	1	3,219.00
CONDITION FOUNI	D: MOISTURE INSIDE STAT	TOR O		
REPLACE BEARING SIGHT GLASS REPLACE OIL FILL	STATOR AND RATCHET ASSEMBLES PLUG IN VALVE ASSEMBLY & PAINT			
NEW 40HP US VHS \$5,590.00 TEST AND INSPEC LEAD TIME 2-3 DAY	Т		1	
				Cont



QUOTE

Service Job Number: 0070680

Ship Date: 12/3/2021

2518 McAllister Houston, TX 77092 O: 713-869-2111 F: 713-869-2108 Specializing in electric motor sales and rebuilding for over 50 years.

Sold To:

DP

INFRAMARK
INFRASTRUCTURE SERVICES
ATTN: ACCOUNTS PAYABLE
283 LOCKHAVEN STE 214
HOUSTON, TX 77073
Confirm To:

Ship To:

INFRAMARK WATER & INFRASTRUCTURE SERVICES 283 LOCKHAVEN STE 214 HOUSTON, TX 77073

Customer P.O.	Ship VIA	Customer Number:
	CPU	INFRAMA \\

Description Quantity Price

NOTE: IF THE REPAIR AND REPLACEMENT OPTIONS ARE DECLINED THERE WILL BE A TEAR DOWN AND INSPECTION FEE OF \$397.00

Quote is valid for 30 days. Net 30 terms with approved credit.	Net Order:	3,219.00
Price quoted is F.O.B. shipping point.	Freight Amount:	0.00
Signature:	Sales Tax:	0.00
Print Name:	Order Balance:	3,219.00
Date:		



3,159.68

1,381.14

OPERATIONS EXPENSES:		November 2021	6 MONTHS YTD
BASIC OPERATIONS		\$11,155.00	\$69,232.50
POSTAGE, MAILING, COPIES,	ETC.	3,386.16	22,874.91
WATER TAPS NO.	0 RESIDENTIAL, 0 COMMERCIAL	0.00	14,834.71
SEWER TAPS NO.	0 RESIDENTIAL, 0 COMMERCIAL	0.00	0.00
WATER PLANT MAINTENANCE		14,494.90	82,140.20
WATER LINE MAINTENANCE		64,796.14	463,637.10
SEWER LINE MAINTENANCE/	DRAINAGE DITCH	0.00	33,504.75
TEMPORARY METER		0.00	0.00
BUILDER LOT INSPECTION		0.00	0.00
LIFT STATION MAINTENANCE		15,796.15	114,514.85
ADMINISTRATIVE		22.04	443.09
CREDIT MEMO		0.00	0.00
			*
TOTAL AMOUNT INVOICED		\$109,650.39	\$801,182.11
MAINTENANCE COSTS FOR LI	ET STATION NI IMBED 1	\$11,117.49	\$94,590.56
MAINTENANCE COSTS FOR LI	FI STATION NUMBER I	Φ11,117.49	ֆ94,590.5 0
BUILDER DAMAGES	CURRENT 30-60 DAYS	60-90 DAYS	OVER 90 DY
CITY OF HOUSTON	\$0.00 \$0.00	\$0.00	\$16,369.06
WEBBER, LLC	\$0.00 \$0.00 \$0.00 \$1,153.35	\$0.00	\$0.00
WEBBER, ELC	\$0.00 \$1,133.33	\$0.00	\$0.00
	\$0.00 \$0.00	\$0.00	\$0.00
	\$0.00 \$0.00	\$0.00	\$0.00
	\$0.00 \$0.00	φυ.υυ	\$0.00
TAP ACTIVITES			
WATER TAP FEES	0 RESIDENTIAL, 3 COMMERCI	\$12,287.28	\$13,902.28
SEWER TAP FEES	0 RESIDENTIAL, 3 COMMERCIA	1,120.00	\$1,640.00
OTHER FEES/TEMP MTR	1 RESIDENTIAL, 8 COMMERCIA	56,186.12	\$56,186.12
ASSESSMENT FEES/BUILDER	•	0.00	\$0.00
ENDING NUMBER OF WATER			1742
ENDING NUMBER OF WATER			204
ENDING NUMBER OF SEWER			1853
WATER BILL RECEIVABLES			
30 DAY			\$18,647.17
60 DAY			2 150 69

WATER PLANT OPERATIONS:

60 DAY 90 DAY

	BEGINNING	ENDING	GALLONS	GALLONS
TOTAL WATER PUMPED	10/28/2021	11/24/2021	24,519,000	190,150,000
AMOUNT FLUSHED & WATER BREAK	S & 151 Interconi	nect	893,000	8,750,225
AMOUNT BILLED			20,170,000	159,302,000
ESTIMATED INTERCONNECTION USA	AGE THIS PERIO	D FROM 152	0	0
PERCENT BILLED VS. PUMPED (INCL	UDES INTERCO	NN)	85.90%	88.38%
GALLONS COMMERCIAL, APARTMEN	ITS, IRRIGATION	1	10,754,000	65,536,000
GALLONS RESIDENTAIL			12,722,000	96,747,000

HARRIS COUNTY MUNICIPAL UTILITY DISTRICT NO. 132 MAJOR MAINTENANCE SUMMARY November 2021



LIFT STATION MAINTENANCE

1. Cleaned Lift Station 1 on November 2, 2021 per preventative maintenance schedule.

Cost: \$1,632.95

2. Cleaned Lift Station 3 on November 2, 2021 per preventative maintenance schedule.

Cost: \$1,205.54

3. Generator rental for Lift Station 1 for October and November 2021.

Cost: \$6,585.14

4. Wired up district gen set and checked ATS at Lift Station 1 on November 10, 2021.

Cost: \$1,619.54

5. Cleaned check valve 1 and backwashed lift pumps 2 and 3 at Lift Station 1 on November 25, 2021.

Cost: \$1,055.41



SEWER LINE MAINTENANCE

1. Jet the sewer main to remove the sewer stoppage at 20224 Sunny Shores on November 4, 2021.

Cost: \$1,474.34



WATER LINE MAINTENANCE

1. Exposed, removed and replaced the long service line at 19911 Sweetgum Forest on September 23, 2021. Backfilled, cleaned the area and replaced the sod on October 22, 2021.

Cost: \$4,143.90

2. Dug up and reconnected 1" and 2" water line at 7927 FM 1960 on October 21, 2021. Backfilled, cleaned the area and flushed the line.

Cost: \$4,477.16

3. Installed new 1 and 2" service lines to 7811 FM 1960 East on November 17, 2021. Backfilled and cleaned the area.


Cost: \$5,720.61

4. Exposed, removed and replaced the leaking service line at 8114 Rebawood on November 5, 2021. Backfilled and dressed the area.

Cost: \$1,692.97

5. Exposed and removed the kink in the service line at 8110 Rebawood on November 10, 2021. Backfilled and cleaned the area.

Cost: \$1,055.27



WATER PLANT MAINTENANCE

1. Purchased and replaced the jacket heater for the generator at Water Plant 1 on November 4, 2021.

Cost: \$1,918.11



<u>ADMINISTRATIVE MAINTENANCE</u>

1. There are no major maintenance items to report this month.



TX DOT Repairs



PENDING

HARRIS COUNTY MUNICIPAL UTILITY DISTRICT NO. 132 HISTORICAL MAJOR MAINTENANCE SUMMARY Nov-21

	WATER PLANT #1	
REPAIR DATE	DESCRIPTION	COST
Jan-15	INSTALLED SECURITY SYSTEM	\$1,680.1
	REPAIR LEAK ON PO4 PUMP	\$685.3
Mar-15	REPLACED BP3 OVERLOAD RELAY	\$740.7
Jun-15	REPLACED MERCOID SWITCH REPLACED AIR LINE	\$975.8 \$600.4
	INSTALLED WELL LOANER MOTOR	\$1,320,2
	REPAIRED WELL 1	\$53,468.6
	WASHED AND CLEANED HPT	\$1,007.2
	INSTALLED WIRELESS PHONE SERVICE	\$741.0
Feb-16	WIRED IN BOOSTER PUMP 1	\$549.8
	INSTALLED ALTITUDE GAUGE	\$591.7
	REPLACED 12" CHECK VALVE	\$3,424.1
	INSTALL AUTO DIALER LOANER CLEAN GST 1	\$942.3 \$15.892.5
	REPAIRED ATS	\$4,949.3
	ANNUAL WELL TEST	\$550.0
Jan-17	REPAIRED AUTO DIALER	\$1,615.3
Jan-17	REPLACED SOIL AND SEED	\$1,354.6
Feb-17	REMOVED MANWAY	\$546.8
	CLEANED THE GST AND HPT	\$2,254.5
	REPAIRED BLEACH TANK DISPLAY	\$727.
Apr-17	CONNECTED AIR COMPRESSOR TO HPT	\$1,504.
Sep-17	REMOVED MANWAY REPAIRED BLEACH LINE	\$559.
	CLEANED THE GST	\$667. \$4,770.
Aug-17	REINSTALLED MANWAY	\$4,770.4
	CLEANED GST AND HPT	\$6,234.
Aug-17	REPLACED BP CONTACTS & WP2	\$6,923.
	REMOVED MANWAY	\$671.0
	CLEANED THE GST	\$1,782.
	REPLACED WELL MOTOR	\$42,445.
	REMOVED MANWAY	\$559.
Dec-17	CLEANED GST 1, HPT 1 AND 3	\$3,054.
	CLEANED WELL CONTACT	\$908.
Apr-18	REPAIRED HOA BP3 REINSTALLED MANWAY	\$624.6 \$873
	REPLACED GASKET, REINSTALLED MANW/	\$1,357.
	REPLACED BATTERIES	\$585.
May-18	REINSTALLED MANWAY	\$891.
May-18	REPLACED MANWAY GASKET	\$858.
	REMOVED MANWAY GST 2	\$836.
	CLEANED GST 2	\$5,101.
	REINSTALLED MANWAY	\$582.0
	REPLACED AIR CONDITIONER	\$1,117.
Aug-18	REPLACED AIR COMPRESSOR BELT	\$2,257.
Aug-18	REPLACED BP2 PACKING REPAIRED LEAKING AIR RELEASE VALVE	\$647.0 \$613.0
	REPLACED SOFT START	\$10,621.0
	REPLACED AIR RELEASE VALVE	\$579.
	REPAIRED WELL MOTOR	\$29,801.
May-19	REPLACED HOA SWITCH	\$877.
	REPLACED BLEACH PUMP	\$2,400.0
	REPLACED AC PRESSURE SWITCH	\$1,031.
	INSTALLED BACKUP BLEACH PUMP	\$2,400.0
Aug-19	REPLACED SOIL FROM BLEACH LEAK	\$2,453.
	ADJUST A/C BELT	\$732.
	CALIBRATE PLC	\$2,878.
	REPLACE A/C BELT WELL TESTING	\$1,274.3 \$1,210.0
	REPLACED GENERATOR BATTERIES	\$1,210.
	REPLACED BP4MOTOR	\$17,385.
	REPAIRED GENERATOR EXHAUST	\$3,755.
	PURCHASED BLEACH PUMP ROLLER	\$1,949.
	SEALED WELL BASE	\$617.
	REPAIRED BULK HEAD	\$508.
Oct-20	BYPASSED CONTROLS AND ADJUSTED SOFT START	\$1,923.
	REPAIR LANSCAPE/SPRINKLER	\$2,725.
	REPLACED HPT 3 PROBE ENCLOSURE	\$1,263.
	REPLACED A/C PRESSURE SWITCH	\$1,014.
	REPLACED WELL TIMER	\$1,652.0
	REPLACED HPT1 AIR LINE REPLACED JACKET HEATER	\$1,344.5 \$1,918.
21		\$275,285.
	TOTAL	

	WATER PLANT #2	
REPAIR DATE	DESCRIPTION	COST
DATE	DESCRIPTION	COST
	INSTALLED SECURITY SYSTEM	\$1,321.6
	REPLACED HPT PRESSURE SWITCH	\$716.8
	REPLACE VENT SCREEN ON GST 2	\$523.3
	TIGHTENED WELL PHASE CONNECTIONS	\$566.7
	RESET SOFT START	\$1,287.4
Jun-15	REPLACED BOOSTER PUMP 2 BREAKER REPLACED WELL MOTOR	\$5,977.9 \$32,302.6
	REMOVED MANWAY	\$52,302.6
	REPAIRED WELL METER	\$4,364.8
Oct 15	CLEANED HPT	\$4,354.6
	REPAIRED BOOSTER PUMP MOTOR 1	\$4,199.5
Nov-15	REPLACED GENERATOR TRANSFER SWITCH	\$18,063.2
Apr-16	REPLACED OVERLOAD BLOCK	\$1,039.5
	ANNUAL WELL TEST	\$550.0
	PULLED BOOSTER PUMP MOTOR 3	\$517.2
	DEWIRED AND WIRED BP MOTOR 3	\$1,493.6
Dec-16	REPAIRED BP MOTOR 3	\$5,696.2
Dec-16	REPLACED HPT PROBES	\$967.5
Jan-17	PULLED BP2 MOTOR	\$1,196.5
Feb-17	REINSTALLED BP MOTOR 1	\$3,631.5
May-17	INVESTIGATED GENERATOR TRANSFER	\$559.1
Aug-17	CHECKED IN WATER PLANT 1 AND 2	\$509.7
Sep-17	REINSTALLED MANWAY	\$615.1
Nov-17	CLEANED AND REINSTALL MANWAY GST 2	\$1,103.2
Sep-17	VACTORED AND CLEANED GST	\$3,995.0
	INSTALL/REMOVE TEMP WIRING	\$577.6
Feb-18	REPLACE CHEMICAL ROOM BREAKER	\$716.3
	INSTALLED LOANER BREAKER	\$1,742.5
	REPLACED BOLTS ON SECURITY LIGHT POLE	\$846.7
May-18	PUCHASED CONTROL TRANSFORMER	\$4,790.7
May-18	REPLACED BOOSTER PUMP 3 STARTER	\$4,232.1
Aug-18	REPLACED SITE GLASS AND SUPPORTS	\$736.2
	REPLACED BP MOTOR 1	\$5,992.5
Sep-18	REPAIR BP2	\$5,041.6
Nov-18	REPLACED 12" GATE VALVE	\$3,749.1
Dec-18	INSTALLED LEVEL TRANSDUCER	\$1,146.4
	REINSTALLED MANWAY	\$1,063.4
	SET GST CONTROLS	\$612.6
Feb-19	REPLACED WELL MOTOR CONTACTS	\$1,637.4
	PURCHASED AIR RELEASE VALVE	\$2,490.4
Mar-19	REINSTALLED GST 2 MANWAY	\$859.6
	GLEANED GST 2	\$4,950.0
	CLEANED AIR RELEASE VALVE	\$951.3
May-19	REPLACED TIMER	\$1,015.8
Jun-19	REPLACED BLEACH PUMP	\$2,400.0
Jun-19	REPLACED LEAKING BLEACH PIPE	\$617.1
Jul-19	INSTALLED BACKUP BLEACH PUMP	\$2,400.0
Jul-19	INSTALLED BACKUP BLEACH PUMP	\$2,400.0
Jun-19	ADJUSTED MILTRONIICS	\$1,123.2
	REPAIR AIR RELEASE VALVE	\$543.1
	REPAIRED LIGHTS/SECURITY	\$840.0
	REPAIRED AIR RELEASE VALVE	\$3,462.1
	REPLACED BLEACH PUMP TUBE	\$873.5
	INSTALL SURGE PROTECTION	\$2,964.0
	REPAIR LIGHTS	\$1,576.1
	REPLACED GST LEVEL GAUGE	\$3,365.6
	REPLACED GENERATOR BATTERIES	\$698.3
	REPLACED LED LIGHTS	\$1,452.9
	INSTALL ISOLATION VALVE HPT	\$1,182.5
	INSTALL DRAIN LINE/REPAIR PACKING	\$1,363.2
	PRESSURE WASHED HPT 2	\$1,565.3
	REPLACED GATE VALVE BOLTS BP2	\$2,066.6
Aug-21	REPLACED AIR CONDITIONER PULLED BP2	\$1,656.5 \$1,441.3
	-	
	TOTAL	\$169,697.4

	LIFT STATION #1	
REPAIR DATE	DESCRIPTION	COST
	INSTALLED SECURITY SYSTEM	\$1,288.0
	REPLACED GENERATOR BATTERIES	\$667.0
Jan-15	RESET GENERATOR ANNUCIATOR	\$610.5
Mar-15	RESET LIFT PUMP 3	\$1,482.4
Jan-16	MONITORED LIFT STATION	\$3,005.9
Feb-16	FABRICATED PANEL	\$830.6
Apr-16	INSTALLED BATTERY CHARGER	\$555.1
	DERAGGED LIFT PUMPS	\$2,080.8
	REPLACED NATURAL GAS LINE	\$1,130.4
Jun-16	MODIFIED CHECK VALVE	\$756.5
	REINSTALLED LP3	\$1,629.1
	CLEANED LIFT STATION	\$28,429.5
Aug 16	CLEANED LP 1	\$1,402.6
Aug-16	CLEANED BOTH LPS	\$1,402.6
Aug-16	PURCHASE LIFT PUMPS	\$85,987.5
Jun-16	PULL AND CLEAN LIFT PUMPS	\$1,903.7
Aug-16	PULL AND CLEAN LIFT PUMPS	\$1,903.7
Aug-16	INSTALL LP 3	\$1,280.7 \$6,292.4
	REPLACED BREAKERS AND OVERLOADS	
	PULL AND CLEAN LP 1 AND 2	\$918.1
	CLEANED LIFT STATION AFTER HURRICANE	\$9,682.8
Aug-17	REPLACED RELAYS	\$601.4
Sep-17	REPLACED VENT	\$2,133.5
Sep.17	REPLACED GENERATOR BATTERIES	\$1,091.7
Feb.18	PULLED AND CLEANED LIFT PUMPS	\$1,112.3
	PULLED AND CLEANED LIFT PUMPS	\$847.7
Jul-18	PULLED AND CLEANED LIFT PUMPS PULLED AND CLEANED LIFT PUMPS	\$955.0
	REAPRIED GUIDE RAILS	\$1,067.0
Aug-10	PULL LP2	\$1,102.0
	REPLACE DAMPENER	\$1,102.0
	CLEANED LIFT STATION	
		\$5,459.6
	REPLACED SURGE PROTECTION	\$1,088.4
Oct-18	INSTALLED CONTROL PANEL EXHAUST FAN	\$2,303.9
Nov-18	REPAIRED RAILS	\$2,661.1
Nov-18	INSTALLED SOFT START	\$2,792.4
Jan-19	REPAIRED LIFT PUMP 2	\$17,500.5
	WIRED IN AND TESTED LP2	\$566.8
Jan-19	PULLED LP 1	\$989.5
Dec-18	PURCHASED GUIDE RAIL BRACKET	\$825.0
Apr-19	REPAIRED LP 1	\$18,168.4
Apr-18	REPAIRED MIXER PUMPS	\$1,531.6
Anr-19	PULL LP 3	\$516.4
May-19	CLEANED LIFT STATION DUE TO GREASE	\$25,808.1
Jun-19	REPLACED GENERATOR BATTERIES	\$643.6
Aug-19	REPLACED LP3 CONTACTS	\$1,722.8
Oct-19	PULL LP 2	\$1,053.7
	WIRE IN AND TEST LP2	\$1,071.0
Oct-19	PICK UP/DELIVER MIXERS	\$536.0
	REPAIRED I P2 CHECK VAI VE	\$2,761.3
	ADDITIONAL LS CLEANING	\$6,068.0
	REPAIRED GUIDE RAIL	\$5,824.5
	REPLACE AUTO DIALER KEYPAD	\$1,622.7
	PURCHASED/INSTALLED MIXERS	\$22,241.9
Apr-20	PURCHASEDINSTALLED MIXERS	64.470.0
Apr-20	CLEANED LIFT PUMPS	\$1,176.3
Apr-20	REPAIRED 2" AIR RELEASE VALVE	\$509.1
May-20	DEWIRED LP 1	\$1,186.2
May-20	PULL AND CLEAN LP 1 AND 2	\$1,182.9
May-20	INSTALL SPARE LP	\$1,075.1
	CLEANED CHECK VALVE 1	\$1,279.0 \$24,109.3
Aug-20	REPAIRED LP 1	\$24,109.3
	INSTALLED RENTAL GENERATOR	\$10,441.8
Sep-20	REPLACED FLOATS	\$1,184.2
Oct-20	REPLACED MISSING GENERATOR CABLES	\$1,703.3
Nov-20	PULLED AND DELIVERED MIXERS TO SHOP	\$1,587.5
	CLEANED LS	\$8,764.3
Jan-21	GENERATOR RENTAL	\$9,026.5
	CLEANED LS	\$10,369.0
	SET UP/TAKE DOWN GENERATOR	\$1,386.5
Apr-21	GENERATOR RENTAL	\$15,552.9
	CLEANED IS	\$17,577.9
	CLEANED LS	\$9,294.9
Anr.21	ANNUAL ELECTRICAL PM	\$1,059.4
Mgv-24	GENERATOR RENTAL	\$8,023.4
wray-21	GENERATOR RENTAL GENERATOR RENTAL	\$8,023.4 \$4,011.7
mar-21	GENERATOR RENTAL	\$8,023.4
Jul-21	INSTALLED NEW VFD LP 3	\$5,473.6
Jui-21	DEWIRE AND PULL LP3	\$1,014.0
	CLEANED LS	\$9,270.7
	GENERATOR RENTAL	\$8,023.4
	CLEANED AND REPAIRED GUIDE RAILS	\$2,750.0
	GENERATOR RENTAL	\$4,217.9
Sep-21	CLEANED LP1 CHECK VALVE	\$1,457.5
Sep-21 Sep-21	REPLACED LIGHT BULBS	\$1,770.1
Sep-21 Sep-21 Aug-21		
Sep-21 Sep-21 Aug-21 Sep-21	CLEANED LS	\$6,050.8
Sep-21 Sep-21 Aug-21 Sep-21 Oct-21	CLEANED LS REPLACED CHECK VALVE 1	\$5,678.5
Sep-21 Sep-21 Aug-21 Sep-21 Oct-21	CLEANED LS	\$5,678.5
Sep-21 Sep-21 Aug-21 Sep-21 Oct-21 Nov-21 Oct-21	CLEANED LS REPLACED CHECK VALVE 1 CLEANED LS GENERATOR RENTAL	\$5,678.5 \$1,632.9 \$4,217.9
Sep-21 Sep-21 Aug-21 Sep-21 Oct-21 Nov-21 Oct-21	CLEANED LS REPLACED CHECK VALVE 1 CLEANED LS GENERATOR RENTAL	\$5,678.5 \$1,632.9 \$4,217.9
Sep-21 Sep-21 Aug-21 Sep-21 Oct-21 Nov-21 Oct-21 Nov-21	CLEANED LS REPLACED CHECK VALVE 1 CLEANED LS	\$6,050.8 \$5,678.5 \$1,632.9 \$4,217.9 \$1,619.5 \$2,367.1

TOTAL

\$480,657.43

	LIFT STATION #2	
REPAIR		
DATE	DESCRIPTION	COST
Apr-16	DERAGGED PUMPS	\$1,392.9
Mar-17	INSTALLED NEW CABLE HOLDERS	\$1,073.97
May-17	CLEANED LIFT STATION	\$859.60
Jul-17	NO POWER/TRANSFER SWITCH GLITCH	\$1,463.09
Oct-17	CLEANED ATS AFTER HURRICANE	\$582.81
Apr-18	PULLED LP3	\$715.18
Jun-18	REPLACED LP3	\$12,164.02
Jun-18	CLEANED LIFT STATION	\$2,246.24
Sep-18	REPLACED GENERATOR	\$37,950.00
Dec-18	REPLACED LP2 IMPELLER	\$3,968.13
Dec-18	REPLACED LP1 IMPELLER	\$3,982.41
	REPLACED LP 1 HANDLE	\$715.74
May-19	CLEANED LIFT STATION	\$2,020.81
Dec-19	PULL AND CLEAN LP1	\$563.91
Dec-19	UPDATE DIALER	\$537.73
Oct-20	CLEANED LIFT STATION	\$1,573.3
	TOTAL	\$71,810.2

REPAIR	LIFT STATION #3	
DATE	DESCRIPTION	COST
Feb-15 Nov-15 Mar-16 Oct-16 May-17 Aug-17 Sep-17 Sep-17 Dec-17 Apr-18 May-18 Jun-18 Sep-18 Jun-19 May-19 Oct-20 Oct-20 Oct-20 Oct-20 Oct-10 Oc	INSTALLED SECURITY SYSTEM REPLACED CONTACTS ATS REPARRED LP1 REPARRED LP1 CLEANED LS1 CLEANED LS1 CLEANED LS7 REPLACED MERCEOD SWITCH BYPASSED PUMP SET POINTS REPLACED ATS SEPLACED MERCEOD SWITCH BYPASSED PUMP SET POINTS REPLACED ATS ET UP BYPASS PUMP VACTORED LS7 REPLACED ATS CLEANED LS7 REPLACED SEPLACED ATTAINED BYPASS SEPLACED ATTAINED REPLACED FOR REPLACED SWITCH BYPASS PUMP VACTORED LS7 REPLACED FOR REPLACED ATTAINED REPLACED REPLACED ATTAINED REPLACED REP	\$1,311.01 \$640.22 \$5,357.62 \$5,357.63 \$503.15 \$550.62 \$600.32 \$1,226.54 \$2,277.65 \$3,016.55 \$1,902.74 \$3,900.00 \$4,5
	TOTAL	\$76,723.08

WATER LINE REPAIRS		Jan-18 8010 REBAWOOD - C
REPAIR DATE ADDRESS	COST	Jan-18 ATASCA OAKS HYDRANT Jan-18 20015 LEGEND OAKS - C
Jan-15 8627 PINES PLACE - C Jan-15 ATASCOCITA TRACE;ATASCOCITA RD	\$4,328.75 \$1,863.59	Jan-18 8726 TIMBER VIEW - C Feb-18 8118 PINE GREEN - C Feb-18 8603 SUMMIT PINES - C
Feb-15 W LAKE HOUSTON; FM 1960 Feb-15 20350 ALLEGRO SHORES - I	\$1,736.47 \$1,148.67	Mar-18 8338 ATASCOCITA LAKE WAY - C Mar-18 8731 PINES PLACE - C
Mar-15 8338 ATASCOCITA LAKE WAY - C Mar-15 8406 ATASCOCITA LAKE WAY - C Jun-15 21222 ATASCOCITA PLACE - I	\$2,408.44 \$2,491.30 \$2,135.64	Apr-18 8214 SHOREGROVE - C Apr-18 20503 ATASCOCITA SHORES - C Apr-18 8019 REBAWOOD - C
Jun-15 PINE ECHO; PINE SHORES - C Jun-15 KINGS RIVER: ATASCOCITA SHORES - I	\$4,643.85 \$2,467.00	Apr-18 8331 LAUREL LEAF - C Apr-18 19918 FIGHTEENTH FAIRWAY - C
Jun-15 7803 LAKE MIST - C Jun-15 20422 PERRYOAK - C Jun-15 8203 MAGNOLIA GLEN - I	\$57,350.34 \$3,480.62 \$2,861.71	Mov-18 8014 PINE CLIP - C
Jun-15 20315 ARROW COVE - C Jun-15 PINE ECHO:PINE SHORES - I	\$3,915.68 \$3,967.68	May-18 19520 PINEHURST TRAIL - C May-18 ATASCA OAKS:FM 1960-C
Jul-15 20339 ATASCOCITA SHORES - C Jul-15 CLEANED AND OPERATED VALVES Jul-15 19611 PINE CLUSTER - C	\$6,434.08 \$10,293.06 \$1,263.90	Jun-18 20007 PINEHURST BEND - I
Jul-15 19611 PINE CLUSTER - C Sep-15 7903 DEATON - C Aug-15 8003 HURST FOREST - C	\$2,727.43 \$993.98	Jun-18 8710 FM 1960
Aug-15 19711 HURSTWOOD - C Oct-15 20510 SUNNY SHORES - C Oct-15 20206 ATASCOCITA LAKE	\$993.98 \$3,199.05 \$1,366.75	Jun-18 8735 PINES PLACE - I Jun-18 8734 PINES PLACE - C Jun-18 8750 FM 1960 E
Oct-15 8334 BUNKER BEND - C Oct-15 7802 HURST FOREST - C Aug-15 8315 SHORE GROVE - C	\$7,911.10 \$1,788.86 \$514.21	Aug-18 20019 SWEETGUM FOREST - I Jul-18 8739 PINES PLACE - C Aug-18 8731 PINES PLACE - C
Oct-15 20543 ATASCOCITA SHORES - C	\$3,394.63 \$3,747.85	Aug-18 20228 SUNNY SHORES - C
Oct-15 8723 PINES PLACE - C Oct-15 20506 ATASCOCITA SHORES - C Sep-15 20310 SPOONWOOD - C Sep-15 7065 FM 1960 - I	\$3,661.83 \$11,368.97 \$1,182.14	Aug-18 8306 BUNKER BEND - C
Oct-15 7710 HURST FOREST - C Oct-15 8906 SHOREVIEW - I Oct-15 19607 AUTUMN CREEK - C	\$4,325.73 \$1,691.54	Aug-18 20015 LEGEN OAKS - C Sep-18 20327 ACAPULCO COVE - C
Oct-15 8331 LAUREL LEAF - C	\$2,661.06 \$3,068.52 \$5,227.53	Sep-18 8615 SUMMIT PINES - C
Oct-15 19523 AUTUMN CREEK - C Oct-15 6300 FM 1960 Oct-15 20319 ATASCOCITA SHORES Oct-15 19606 HURSTWOOD - C	\$5,442.06 \$9,045.70 \$2,863.62	Oct-18 20330 ATASCOCITA SHORES - I Oct-18 20320 ATSCOCITA SHORES - C
Oct-15 19606 HURSTWOOD - C Oct-15 7807 BEAVER LAKE - C Oct-15 8930 SHOREVIEW - C	\$6,303.04 \$1,034.92	Sep-18 8203 AMBER COVE - C Jan-19 20323 ALLEGRO SHORES - C Jan-19 8954 SHIREVIEW - C
Oct-15 8218 AMBER COVE - C Oct-15 8022 TWELFTH FAIRWAY - C Oct-15 19703 SWEST FOREST - C Nov-15 20407 SUNNY SHORES - C	\$1,171.50 \$12,269.95 \$1,919.39	Jan-19 20526 PERRYOAK - C Jan-19 20014 EITHGEENTH FAIRWAY - C Jan-19 20515 RIVERSIDE PINES - C
Nov-15 20407 SUNNY SHORES - C Nov-15 19515 GAMBLE OAK - C Nov-15 20006 LEGEND OAK - C	\$2,556.33 \$1,568.42 \$4,049.35	Dec-18 18918 TOWN CENTER - C
Nov-15 20339 ALLEGRO SHORES - C Dec-15 20411 PERRYOAK - I	\$4,935.76 \$1,902.17	Mar-19 8510 PINES PLACE - C Mar-19 19511 SHOREVIEW - I
Nov-15 20115 MAGNOLIA BEND - C Jan-16 8218 AMBER COVE - I Nov-15 20014 EIGHTEENTH FAIRWAY - I	\$1,644.72 \$1,903.00 \$6,256.40	Mar-19 18915 ATASCA OAKS - C Mar-19 7806 BEAVER LAKE - C
Nov-15 20014 EIGHTEENTH FAIRWAY - I Dec-15 20115 ATASCOCITA SHORES - I Jan-16 8007 SEVENTEENTH GREEN - C Jan-16 19511 SWEETGUM FOREST - C	\$4,903.00 \$2,936.31	Apr-19 8343 ATASCOCITA LAKE WAY - I Apr-19 KINGS PARKWAY;FM 1960
Nov-15 8602 PINE SHORES - I	\$2,225.98 \$2,102.09 \$556.01	May-19 8346 ATASCOCITA LAKE WAY - C May-19 DISTRICT AREA - METER TESTING
Feb-16 8230 MAGNOLIA GLEN - C Feb-16 20510 RIVERSIDE PINES - C	\$1,959.73 \$6,046.17	Jun-19 7711 PINE CUP -C Jun-19 8019 SEVENTEENTH GREEN - C
Feb-16 8003 HURST FOREST - C Nov-15 20010 EIGHTEENTH FAIRWAY - I Jan-16 8014 PINE CLIP - I	\$4,834.19 \$3,280.48 \$2,097.78	Jun-19 7211 ATASCOCITA ROAD - I
Jan-16 8014 PINE CUP - I Mar-16 20315A SUNNY SHORES - C Dec-15 8300 FM 1960 EAST - C Mar-16 19619 GAMBLE OAK - C Apr-16 8202 SHOREGROVE - C	\$2,097.78 \$3,048.30 \$2,444.82 \$3,442.58	Iul.10 7525 FM 1960 - I
Apr-16 19726 SWEET FOREST - I	\$1,601.23 \$940.57	Jul-19 KINGS PARKWAY FV - C Aug-19 8502 FM 1960 - C
May-16 8322 SHOREGROVE - I May-16 ATASCA OAKS FV - C May-16 20323 ATASCOCITA SHORES - C Mar-16 20003 PINEHURST PLACE - C	\$716.40 \$2,986.82 \$3,146.90 \$8,421.19	Aug-19 8300 FM 1960 - C
May-16 20023 ATASCOCITA SHORES - C May-16 20003 PINEHURST PLACE - C May-16 21222 ATASCOCITA PINES - C Jun-16 8202 ARROW COVE - C	\$1,603.25	Aug-19 8300 FM 1960 - I
Jun-16 8202 ARROW COVE - C Jul-16 8015 SEVENTEENTH GREEN - C Jul-16 19623 AUTUMN CREEK - C	\$5,925.15 \$2,039.37 \$7,138.91	Oct-19 19703 SWEETGUM FOREST - I
Jul-16 8722 SUMMIT PINES - I Jul-16 19511 NEHOC - I Jul-16 7807 CHERRY PLACE CT - I	\$664.23 \$1,042.55 \$2,037.52	Oct-19 8026 TWEFLTH FAIRWAY - C Oct-19 20700 ATASCOCITA SHORES - I Oct-19 SUNNY SHORES - C
May-16 7815 LAKE MIST COURT - I Jul-16 19507 AUTUMN CREEK - C Aug-16 20347 ACAPULCO COVE - C	\$6,193.83 \$2,703.02	Oct-19 20230 ATASCOCITA LAKE - C Oct-19 19619 PINE CLUSTER - C
Aug-16 7707 PINE CUP - I	\$3,782.50 \$1,962.85 \$2,270.74	Oct-19 PINES PLACE - C
Sep-16 8906 SHOREVIEW - I Sep-16 8319 SHOREVIEW - I Sep-16 8523 PINES PLACE - C	\$1,115.74 \$3,078.73	Dec-19 20123 SUNN Y SHORES - C
Oct-16 19619 AUTUMN CREEK - I Oct-16 8115 PINE GREEN - C Oct-16 20103 MAGNOLIA BEND - C	\$1,015.41 \$1,997.90 \$3,567.03	Dec-19 19514 SANDY SHORE - C Dec-19 20914 ATASCOCITA POINT - C Jan-20 8423 ATSCOCITA LAKE WAY - C
Oct-16 8322 SHOREGROVE - I Nov-16 8122 TWELFTH FAIRWAY - C Nov-16 20018 PINEHURST PLACE - C	\$2,416.66 \$2,382.16 \$969.47	Jan-20 20415 WOODSONG - I
Oct-16 6725 ATASCOCITA ROAD - C	\$3,655.78 \$3,400.30	Jan-20 7503 KINGS RIVER - C
Nov-16 19918 SWEETGUM FOREST - C Nov-16 20015 MAGNOLIA BEND - I Nov-16 6626 FM 1960 EAST - C Nov-16 8111 PINE GREEN - C Dec-16 7910 SEVENTEENTH GREEN - C	\$2,748.21 \$1,653.26 \$3,515.75	Feb-20 8015 SEVENTEENTH GREEN - C
Nov-16 8111 PINE GREEN - C Dec-16 7910 SEVENTEENTH GREEN - C Dec-16 20331 ACAPULCO COVE - C	\$2,094.02 \$4,720.61 \$4,653.77	Feb-20 19503 ATASCOCITA SHORES - I Mar-20 19907 PINEHURST TRAIL - I Mar-20 20220 ATASCOCITA SHORES - C
Dec-16 20342 ALLEGRO SHORES - C Jan-17 7514 PINEHURST TRAIL - C Jan-17 8406 ATASCOCITA LAKE WAY - C	\$4,723.76 \$2,468.99 \$2,094.11	Mar-20 8503 PINES PLACE - c
Jan-17 8406 ATASCOCTTA LARE WAY - C Dec-16 7501 FM 1960 EAST - C Feb-17 20006 LUCIA - I Jan-17 20266 IVY POINT - C	\$2,094.11 \$23,597.73 \$2,046.02	Apr-20 19623 HURSTWOOD - I
Jan-17 20266 IVY POINT - C Feb-17 8102 TWELFTH FAIRWAY - C Mar-17 8319 LAUREL LEAF - C	\$2,705.39 \$735.54 \$4,390.59	Apr-20 8502 PINES PLACE - I May-20 7811 TAMARRON COURT - C May-20 19510 SWEETGUM FOREST - C
Mar-17 20010 FAWN HOLLOW - C Mar-17 8739 PINES PLACE - C	\$2,341.45 \$6,007.08 \$2,120.55	May-20 20410 PERRYOAK - I May-20 8707 PINES PLACE - I
Apr-17 19926 EIGHTEENTH FAIRWAY - I Apr-17 19510 SUNCOVE - C May-17 8619 PINES PLACE - C May-17 20335 ACAPULCO COVE - I	\$2,603.08	May-18 1 NOBLE RUN - I
May-17 8323 LAUREL LEAF - C	\$2,286.13 \$3,258.79 \$2,803.37	May-20 20080 SUNNY SHORES - C Jun-20 7821 FM 1960 E - C
May-17 7815 MAGNOLIA COVE CT Jun-17 8750 FM 1960 E Jun-17 8811 PINE SHORES DR	\$913.13 \$768.65	Aug-20 19710 SWEET FOREST - I Jul-20 20406 DAWN MIST - I
Jun-17 20411 SPOONWOOD DR Jun-17 8735 PINES PLACE DR - C Jun-17 7411 FM 1960 E Jul-17 20323 SUNNY SHORES - I	\$2,153.64 \$3,545.23 \$1,692.04	Aug-20 20510 RIVERSIDE PINES - C Aug-20 8007 TWELFTH FAIRWAY - C
Jul-17 20323 SUNNY SHORES - I Jul-17 REPAIRED 7 COMMERCIAL METERS Jul-17 REPAIRED 5 COMMERCIAL METERS	\$1,118.25 \$2,794.00 \$577.50	Aug-20 20510 PERRYOAK - C
May-17 MATERIALS FOR 16 VALVES Jul-17 INSTALLED INTERCONNECT VALVE	\$17,811.55 \$11,438.22 \$999.10	Sep-20 FM 1960 Sep-20 20518 FOREST STREAM - C
Aug-17 8018 PINE CUP DR Aug-17 20310 Arrow Cove Dr	\$955.98 \$1.036.75	Oct-20 19818 SWEETGUM FOREST - C Oct-20 8003 SEVENTEENTH GREEN - C
Sep-17 8323 REBAWOOD - C Sep-17 8026 SEVENTEENTH GREEN - I Sep-17 7807 CHERRY PLACE CT - C	\$10,216.71 \$2,266.92 \$9,872.10	Oct-20 8002 TWELFTH FAIRWAY - I Oct-20 8300 FM 1960 - C
Oct-17 8930 SHORE VIEW - C Oct-17 8723 PINES PLACE - C	\$1,493.69 \$2,539.85	Nov-20 8311 ATASCOCITA LAKE - I Dec-20 20319 SPOONDWOOD - I
Oct-17 8030 TWELFTH FAIRWAY - C Oct-17 20422 WOODSONG - C Oct-17 19611 PINE ECHO - C	\$3,143.95 \$1,668.37 \$7,316.28	Feb-21 18918 TOWN CENTER - C Feb-21 8722 TIMBER VIEW - C
Oct-17 20510 PERRYOAK - C Jul-17 8300 FM 1960 METER Oct-17 8610 TIMBER VIEW - C	\$1,507.52 \$9,362.10 \$2,079.00	Feb-21 8019 SEVENTEENTH GREEN - C Feb-21 7806 MAGNOLIA COVE - I Mar-21 7625 FM 1960 E - C
Oct-17 8410 BUNKER BEND - C Nov-17 20430 PERRYOAK-C	\$2,578.62 \$8,210.09	Mar-21 8411 FM 1960 - C Mar-21 7710 LAGO VISTA - I
Dec-17 KINGS PARKWAY - HYDRANT - Dec-17 ATASCA OAKS - HYDRANT Dec-17 ATASCA OAKSKINGS PARKWAY - HYDRAN	\$2,139.33 \$748.31 \$3,731.55	Mar-21 19240 W LAKE HOUSTON Apr-21 7214 FM 1960
Dec-17 8423 REBAWOOD - C Dec-17 20419 ATASCOCITA SHORES	\$4,573.32 \$2,359.29	Apr-21 FM 1960 May-21 19211 W LAKE HOUSTON May-21 7501 FM 1960
		May-21 7417 FM 1960 May-21 7811 LAKE MIST - C May-21 7417 FM 1960
		Jun-21 FM 1960 Jul-21 20307 SUNNY SHORES - I Jul-21 7126 FM 1960
		Jul-21 7126 FM 1960 Jun-21 FM 1960 - 2585563 Jul-21 8602 FM 1960 Jul-21 7711 LAGO VISTA - C
		Jul-21 6300 KINGS PARKWAY Jun-21 FM 1960 - BURGER KING Jun-21 FM 1960 - PANDA EXPRESS
		Jun-21 FM 1960 - PANDA EAPRESS Jun-21 FM 1960 - MCDONALDS Jul-21 FM 1960 - 2594541 Aug-21 20214 ATASCOCITA LAKE - I
		Aug-21 6924 FM 1960 C Aug-21 6721 FM 1960 - C
		Jul-21 6300 FM 1960 - C Aug-21 8727 FM 1960 - C Sep-21 7130 FM 1960 - C
		Oct-21 19300 W LAKE HOUSTON - C Sep-21 19911 SWEETGUM FORET - C Sep-21 8123 17TH GREEN - I
		Oct-21 7927 FM 1960 EAST - C Nov-21 7811 FM 1960 EAST - C
		Nov-21 8114 REBAWOOD - I Nov-21 8110 REBAWOOD - C
TOTAL	\$384,808.40	GRAND TOTAL

\$3,008.35
\$3,048.57
\$3,058.35
\$3,448.57
\$3,375.25
\$3,106.23
\$3,248.57
\$3,106.23
\$3,248.57
\$3,106.23
\$3,248.53
\$3,248.53
\$3,248.53
\$3,248.53
\$3,248.53
\$3,248.53
\$3,248.53
\$3,248.53
\$3,248.53
\$3,248.53
\$3,248.53
\$3,248.53
\$3,248.53
\$3,248.53
\$3,248.53
\$3,248.53
\$3,248.53
\$3,248.53
\$3,248.53
\$3,248.53
\$3,248.53
\$3,248.53
\$3,248.53
\$3,248.53
\$3,248.53
\$3,248.53
\$3,248.53
\$3,248.53
\$3,248.53
\$3,248.53
\$3,248.53
\$3,248.53
\$3,248.53
\$3,248.53
\$3,248.53
\$3,248.53
\$3,248.53
\$3,248.53
\$3,248.53
\$3,248.53
\$3,248.53
\$3,248.53
\$3,248.53
\$3,248.53
\$3,248.53
\$3,248.53
\$3,248.53
\$3,248.53
\$3,248.53
\$3,248.53
\$3,248.53
\$3,248.53
\$3,248.53
\$3,248.53
\$3,248.53
\$3,248.53
\$3,248.53
\$3,248.53
\$3,248.53
\$3,248.53
\$3,248.53
\$3,248.53
\$3,248.53
\$3,248.53
\$3,248.53
\$3,248.53
\$3,248.53
\$3,248.53
\$3,248.53
\$3,248.53
\$3,248.53
\$3,248.53
\$3,248.53
\$3,248.53
\$3,248.53
\$3,248.53
\$3,248.53
\$3,248.53
\$3,248.53
\$3,248.53
\$3,248.53
\$3,248.53
\$3,248.53
\$3,248.53
\$3,248.53
\$3,248.53
\$3,248.53
\$3,248.53
\$3,248.53
\$3,248.53
\$3,248.53
\$3,248.53
\$3,248.53
\$3,248.53
\$3,248.53
\$3,248.53
\$3,248.53
\$3,248.53
\$3,248.53
\$3,248.53
\$3,248.53
\$3,248.53
\$3,248.53
\$3,248.53
\$3,248.53
\$3,248.53
\$3,248.53
\$3,248.53
\$3,248.53
\$3,248.53
\$3,248.53
\$3,248.53
\$3,248.53
\$3,248.53
\$3,248.53
\$3,248.53
\$3,248.53
\$3,248.53
\$3,248.53
\$3,248.53
\$3,248.53
\$3,248.53
\$3,248.53
\$3,248.53
\$3,248.53
\$3,248.53
\$3,248.53
\$3,248.53
\$3,248.53
\$3,248.53
\$3,248.53
\$3,248.53
\$3,248.53
\$3,248.53
\$3,248.53
\$3,248.53
\$3,248.53
\$3,248.53
\$3,248.53
\$3,248.53
\$3,248.53
\$3,248.53
\$3,248.53
\$3,248.53
\$3,248.53
\$3,248.53
\$3,248.53
\$3,248.53
\$3,248.53
\$3,248.53
\$3,248.53
\$3,248.53
\$3,248.53
\$3,248.53
\$3,248.53
\$3,248.53
\$3,248.53
\$3,248.53
\$3,248.53
\$3,248.53
\$3,248.53
\$3,248.53
\$3,248.53
\$3,248.53
\$3,248.53
\$3,248.53
\$3,248.53
\$3,248.53
\$3,248.53
\$3,248.53
\$3,248.53
\$3,248.53
\$3,248.53
\$3,248.53
\$3,248.53
\$3,248.53
\$3,248.53
\$3,248.53
\$3,248.53
\$3,248.53
\$3,248.53
\$3,248.53
\$3,248.53
\$3,248.53
\$3,248.53
\$3,248.53
\$3,248.53
\$3,248.53
\$3,248.53
\$3,248.53
\$3,248.53
\$3,248.53
\$3,248.53
\$3,248.53
\$3,248 RES - I C YAY KING KPRESS LDS LAKE - I STON - C ORET - C - C - C

HARRIS COUNTY MUNICIPAL UTILITY DISTRICT NO. 132 HISTORICAL MAJOR MAINTENANCE SUMMARY Expenses \$2000 and Over Nov-21

MATER DI ANT III				
	WATER PLANT #1			
REPAIR				
DATE	DESCRIPTION	COST		
	REPLACED MERCOID SWITCH	\$975.87		
	REPLACED AIR LINE	\$600.49		
	INSTALLED WELL LOANER MOTOR	\$1,320.23		
	REPAIRED WELL 1	\$53,468.64		
	REPLACED 12" CHECK VALVE	\$3,424.14		
	CLEAN GST 1	\$15,892.56		
	REPAIRED ATS	\$4,949.32		
	CLEANED THE GST	\$4,770.49		
	CLEANED GST AND HPT	\$6,234.49		
	REPLACED BP CONTACTS & WP2	\$6,923.54		
	REPLACED WELL MOTOR	\$42,445.70		
	CLEANED GST 1, HPT 1 AND 3	\$3,054.39		
	CLEANED GST 2	\$5,101.70		
	REPLACED AIR COMPRESSOR BELT	\$2,257.20		
	REPLACED SOFT START	\$10,621.02		
Jan-19	REPAIRED WELL MOTOR	\$29,801.20		
Jan-19	REPAIRED WELL MOTOR	\$29,801.20		
Jun-19	REPLACED BLEACH PUMP	\$2,400.00		
Jul-19	INSTALLED BACKUP BLEACH PUMP	\$2,400.00		
Aug-19	REPLACED SOIL FROM BLEACH LEAK	\$2,453.95		
Oct-19	CALIBRATE PLC	\$2,878.74		
May-20	REPAIR BP 4	\$17,385.50		
May-20	REPAIR GENERATOR EXHAUST	\$3,755.30		
Jan-21	GENERATOR RENTAL	\$9,026.56		
	TOTAL	\$261,942.23		

WATER PLANT #2			
REPAIR			
DATE	DESCRIPTION	COST	
Jun-15	REPLACED BOOSTER PUMP 2 BREAKEF	\$5,977.91	
	REPLACED WELL MOTOR	\$32,302,60	
Oct-15	REPAIRED WELL METER	\$4,364.80	
Feb-16	REPAIRED BOOSTER PUMP MOTOR 1	\$4,199.53	
Nov-15	REPLACED GENERATOR TRANSFER SWITC	\$18,063.27	
Dec-16	REPAIRED BP MOTOR 3	\$5,696.21	
	REINSTALLED BP MOTOR 1	\$3,631.57	
Sep-17	VACTORED AND CLEANED GST	\$3,995.07	
May-18	PUCHASED CONTROL TRANSFORMER	\$4,790.72	
May-18	REPLACED BOOSTER PUMP 3 STARTEF	\$4,232.10	
Sep-18	REPLACED BP MOTOR 1	\$5,992.59	
Sep-18	REPAIR BP2	\$5,041.69	
Nov-18	REPLACED 12" GATE VALVE PURCHASED AIR RELEASE VALVE	\$3,749.19	
Feb-19	PURCHASED AIR RELEASE VALVE	\$2,490.40	
	GLEANED GST 2	\$4,950.00	
	REPLACED BLEACH PUMP	\$2,400.00	
Jul-19	INSTALLED BACKUP BLEACH PUMP	\$2,400.00	
Feb-20	REPAIR AIR RELEASE VALVE	\$3,462.13	
Mar-20	INSTALL SURGE PROTECTION	\$2,964.07	
	REPLACED GST LEVEL GAUGE	\$3,365.61	
Sep-21	REPLACED GATE VALVE BOLTS BP2	\$2,066.60	
	TOTAL	\$117,739.78	

	LIFT STATION #1						
REPAIR							
DATE	DESCRIPTION	COST					
Apr-16	DERAGGED LIFT PUMPS	\$2,080.85					
Jul-16	CLEANED LIFT STATION	\$28,429.56					
Jun-16	PURCHASE LIFT PUMPS	\$85,987.55					
Sep-16	REPLACED BREAKERS AND OVERLOADS	\$6,292.44					
Aug-17	CLEANED LIFT STATION AFTER HURRICANE	\$9,682.83					
	REPLACED VENT	\$2,133.56					
Oct-18	CLEANED LIFT STATION	\$5,459.65					
Oct-18	INSTALLED CONTROL PANEL EXHAUST FAN	\$2,303.94					
Nov-18	REPAIRED RAILS	\$2,661.12					
Nov-18	INSTALLED SOFT START	\$2,792.44					
	REPAIRED LIFT PUMP 2	\$17,500.57					
Apr-19	REPAIRED LP 1	\$18,168.47					
May-19	CLEANED GREASE FROM LIFT STATION	\$25,808.13					
	REMOVE RAGS FROM LP3	\$1,278.65					
Aug-19	CLEANED GREASE FROM LIFT STATION	\$13,191.49					
Aug-19	REPLACED LP3 CONTACTS	\$1,722.82					
	REPAIRED LP2 CHECK VALVE	\$2,761.35					
	ADDITIONAL LS CLEANING	\$6,068.09					
	PURCHASED/INSTALLED MIXERS	\$22,241.95					
	REPAIRED LP 1	\$24,109.38					
	INSTALLED RENTAL GENERATOR	\$10,441.80					
Nov-20	CLEANED LS	\$8,764.38					
	CLEANED LS	\$10,369.09					
	GENERATOR RENTAL	\$15,552.90					
	GENERATOR RENTAL	\$8,023.40					
	GENERATOR RENTAL	\$3,285.34					
	GENERATOR RENTAL	\$8,023.40					
	INSTALLED NEW VFD LP 3	\$5,473.63					
	CLEANED LS	\$9,270.77					
	GENERATOR RENTAL	\$8,023.40					
	CLEANED AND REPAIRED GUIDE RAILS	\$2,750.00					
	GENERATOR RENTAL	\$4,217.95					
	CLEANED LS	\$6,050.84					
	REPLACED CHECK VALVE 1	\$5,678.55					
	GENERATOR RENTAL	\$4,217.96					
Nov-21	GENERATOR RENTAL	\$2,367.19					
	TOTAL	\$337,111.75					

DEDAID	LIFT STATION #2	
REPAIR DATE	DESCRIPTION	COST
	PLACED ATS	\$5,081.63
	PLACED LP3	\$12,164.02
Jun-18 CLE	ANED LIFT STATION	\$2,246.24
Sep-18 REF	\$37,950.00	
May-19 CLE	\$2,020.88	
TOT	AL	\$57,441.89

LIFT STATION #3	
REPAIR	
DATE DESCRIPTION	COST
Nov-15 REPAIRED LP1	\$5,357.65
Apr-18 REPLACED ATS	\$5,081.63
Sep-18 REPLACED GENERATOR	\$37,950.00
Jan-19 REPLACED FLOODED EQUIPMENT	\$8,500.00
TOTAL	¢56 000 20
TOTAL	\$56,889.28

Jan-18 20015 LEGEND OAKS - C Feb-18 8118 PINE GREEN - C \$1,313.40 \$3,106.23 Feb-18 8603 SUMMIT PINES - C \$2.019.63 Jan-18 8726 TIMBER VIEW - C Mar-18 8338 ATASCOCITA LAKE WAY - C Apr-18 8214 SHOREGROVE - C \$2,375.25 \$4,431.94 \$8,804.99 Apr-18 8019 REBAWOOD - C \$2 935 94 Apr-18 8019 REBAWOOD - C Apr-18 20419 SPOONWOOD - C Apr-18 7814 TWELFTH FAIRWAY - C May-18 8014 PINE CUP - C May-18 19520 PINEHURST TRAIL - C May-18 ATASCA OAKS;FM 1960-C Mar-18 8731 PINES PLACE - C \$3,145.69 \$4,227.35 \$3.541.21 \$6,334,31 \$3,431.57 Jun-18 20007 PINEHURST BEND - I \$2,164,48 Jun-18 8710 FM 1960 Apr-18 20503 ATASCOCITA SHORES - C Aug-18 20019 SWEETGUM FOREST - I \$4,686.21 \$6,436.23 \$3,458.34 Jul-18 8739 PINES PLACE - C \$7 779 47 Aug-18 20228 SUNNY SHORES - C Aug-18 7806 PINE GREEN - C Aug-18 ATASCOCITA SHORES \$4,672.74 \$2,125.90 \$12,704,48 Aug-18 8306 BUNKER BEND - C Aug-18 20015 LEGEN OAKS - C Sep-18 8222 AMBER COVE - C \$2,266.60 \$2,579.92 \$4,297.22 Sep-18 20327 ACAPULCO COVE - C \$4,867,77 Sep-18 8203 AMBER COVE - C Oct-18 8519 REBAWOOD - C Oct-18 20330 ATASCOCITA SHORES - I Oct-18 20320 ATSCOCITA SHORES - C \$3,181.84 \$4,589.81 \$5,149.74 \$5,654,12 Jan-19 20526 PERRYOAK - C Jan-19 20014 EITHGEENTH FAIRWAY - C \$3,133.26 \$4,308.30 \$4,679,65 Dec-18 18918 TOWN CENTER - C Mar-19 19511 SHOREVIEW - I Mar-19 7806 BEAVER LAKE - C \$8 337 57 \$3,399.42 Jan-19 20515 RIVERSIDE PINES - C \$2,197,77 Mar-19 8510 PINES PLACE - C Apr-19 8343 ATASCOCITA LAKE WAY - I Apr-19 KINGS PARKWAY;FM 1960 \$2,932.66 \$5,779.41 \$4,448,37 May-19 8303 ACAPULCO COVE - I May-19 8346 ATASCOCITA LAKE WAY - C May-19 DISTRICT AREA - METER TESTING Jun-19 7711 PINE CUP -C \$2 789 52 \$2,769.52 \$4,363.14 \$12,111.00 \$3,314.00 Jun-19 7/11 PINE CUP - C Jun-19 8019 SEVENTEENTH GREEN - C Jun-19 20007 EIGHTEENTH FAIRWAY - I Jun-19 8307 LAUREL LEAF - I \$8,023,69 \$2,899.79 Jul-19 7525 FM 1960 - I \$2.832.29 Jul-19 7625 FM 1900 - 1 Jul-19 8419 PINE SHORES - C Jul-19 KINGS PARKWAY FV - C Aug-19 8742 TIMBER VIEW - C Sep-19 8603 PINES PLACE - C \$5,084,61 \$10.641.36 \$5,173.78 \$4,298.80 \$4,164.82 Aug-19 8514 PINES PLACE - C Oct-19 8026 TWEFLTH FAIRWAY - C Oct-19 SUNNY SHORES - C \$2,476,59 Oct-19 PINE ECHO - C
Oct-19 PINE SPLACE - C
Nov-19 7011 FM 1960 - C
Dec-19 19514 SANDY SHORE - C \$2,893,00 \$8,828.37 \$3,340,57 Dec-19 20914 ATASCOCITA POINT - C Dec-19 20123 SUNN Y SHORES - C Jan-20 8423 ATSCOCITA LAKE WAY - C \$4,932.70 \$4,088.15 \$3,494,87 Jan-20 20415 WOODSONG - I \$2 375 39 Jan-20 8727 PINES PLACE - I Jan-20 7503 KINGS RIVER - C \$4,031.01 \$3,475.19 Jan-20 7702 PINEHURST SHADOW - C \$5,211,67 Feb-20 8015 SEVENTEENTH GREEN - C Feb-20 19503 ATASCOCITA SHORES - I Jan-20 8318 BUNKER BEND - C \$8,899,16 \$3,834.88 Dec-19 20266 IVY POINT - C \$3,246,32 Jan-20 8727 PINES PLACE - C Mar-20 20220 ATASCOCITA SHORES - C Mar-20 8503 PINES PLACE - c \$5.074.19 \$3,289,96 Apr-20 8114 PINE GREEN - c May-20 7811 TAMARRON COURT - C May-20 19510 SWEETGUM FOREST - C May-20 8707 PINES PLACE - I \$3,466,05 \$8,874.93 \$3,317.36 \$2,152,24 May-20 20119 ATASCOCITA SHORES - I \$3,768,72 May-20 20080 SUNNY SHORES - C Jul-20 20246 ATASCOCITA LAKE - C \$3,052.98 Aug-20 19710 SWEET FOREST - I \$3,219,16 Aug-20 19/10 SWEET FOREST - I Aug-20 21102 ATASCOCITA PINES - C Aug-20 20510 RIVERSIDE PINES - C Aug-20 8007 TWELFTH FAIRWAY - C \$3,048,76 \$3.812.63 Aug-20 19298 W LAKE HOUSTON - I \$3,330,52 Aug-20 20510 PERRYOAK - C Sep-20 20338 ATASCOCITA SHORES - C \$6,813.24 \$9,314.38 Sep-20 FM 1960 Sep-20 20518 FOREST STREAM - C \$5,203,91 \$9.852.50 Sep-20 8338 BUNKER BEND - I
Oct-20 19818 SWEETGUM FOREST - C \$2,255.06 \$4,106.41 Oct-20 8003 SEVENTEENTH GREEN - C \$4,457.91 Oct-20 8003 SEVEN I EENI H GREEN Oct-20 8002 TWELFTH FAIRWAY - I Oct-20 B300 FM 1960 - C Oct-20 FM 1960 Nov-20 8311 ATASCOCITA LAKE - I Dec-20 20319 SPOONWOOD - I Jan-21 20110 ATASCOCITA LAKE - I Feb-21 8722 TIMBER VIEW - C \$2,493.66 \$2,290.03 \$18.984.35 \$3,494.13 \$2,915.18 \$2,994.38 \$4,492,50 Mar-21 7625 FM 1960 E - I Mar-21 7710 LAGO VISTA - I Mar-21 8215 AMBER COVE - C \$3,101.73 \$3,425.63 \$4,616.04 Mar-21 19240 W LAKE HOUSTON Apr-21 7214 FM 1960 \$2,836.16 \$6,558.36 \$15,726.20 \$5,775.22 Apr-21 FM 1960 Apr-21 FM 1900 Feb-21 8019 SEVENTEENTH GREEN - C May-21 19211 W LAKE HOUSTON May-21 7501 FM 1960 \$10,233,38 \$4 346 71 May-21 7501 FM 1960
Jul-21 7711 LAGO VISTA - C
Aug-21 20214 ATASCOCITA LAKE - I
Aug-21 6924 FM 1960 C
Aug-21 7721 FM 1960 - C
May-21 7811 LAKE MIST - C
Ct-21 1930 W LAKE HOUSTON - C
Sep-21 19911 SWEETGUM FORET - C \$3,852.26 \$3,337.85 \$5,161,89 \$3,075,58 \$5,678.55 \$4,143,90 Oct-21 7927 FM 1960 EAST - C Nov-21 7811 FM 1960 EAST - C \$4 477 16 \$5.720.8

Jan-18 8010 REBAWOOD - C

\$3,666.96

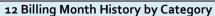
TOTAL \$1,115,364.77

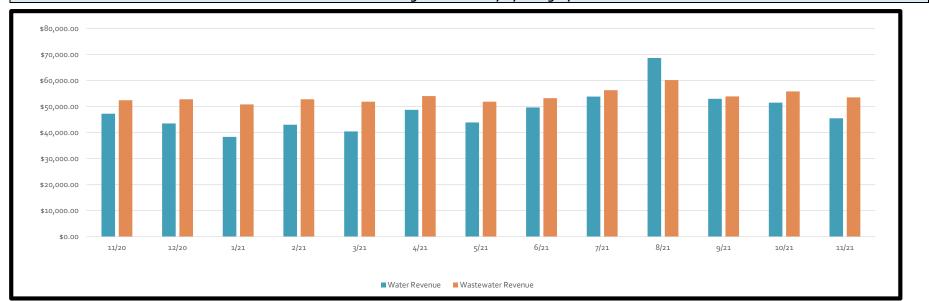
	SEWER LINE REPAIRS	
REPAIR DATE	ADDRESS	COST
DAIL	ADDICEOU	0001
Apr-15 19703 FA	IRWAY ISLAND - C	\$2,860.00
Jun-15 20019 SW	/EETGUM FOREST - C	\$4,083.24
Jun-15 7803 LAK	E MIST - C	\$3,085.06
	URSE STORM LINE	\$9,459.68
Nov-15 20314 AL	LEGRO SHORES - C	\$5,720.32
Nov-15 20511 PE	RRYOAK - C	\$3,025.00
Oct-15 8307 REE	AWOOD - C	\$8,307.75
Nov-15 8218 AME	BER COVE - I	\$2,731.44
Dec-15 20014 EIG	SHTEENTH FAIRWAY - C	\$37,580.54
Nov-15 20014 EIC	SHTEENTH FAIRWAY - C	\$3,200.86
Jun-16 LIFT STA	TION 1	\$2,453.93
Jun-16 PURCHAS	SED 18" CHECK VALVE	\$14,522.39
Jun-16 8307 REE	AWOOD - I	\$3,090.52
Jul-16 7907 PINI	GREEN - I	\$2,223.16
Jul-16 GIS Surve	ey	\$5,780.00
Aug-16 GIS Surve	ey	\$7,760.00
Sep-16 GIS Surve	ey	\$2,760.00
Jan-17 8314 BUN	IKER BEND - C	\$3,502.40
Jan-17 20303 SP	OONWOOD - C	\$2,626.80
Feb-17 19706 FA	IRWAY ISLAND - C	\$4,876.66
Mar-17 20303 SP	OONWOOD - I	\$2,531.2
Feb-17 8314 BUN	IKER BEND - C	\$2,750.00
Feb-17 20102 AT	ASCOCITA SHORES - C	\$2,750.00
May-17 20303 SP	OONWOOD - C	\$2,026.20
Aug-17 21219 KIN	IGS RIVER POINT	\$6,100.00
Aug-17 21219 KIN	IGS RIVER POINT	\$4,535.54
Dec-17 8318 BUN	IKER BEND	\$38,222.12
May-18 8731 PINI	ES PLACE	\$9,578.17
Aug-18 8743 PINI	ES PLACE	\$5,679.03
Jan-19 SUNNY S		\$7,579.12
May-19 21219 KIN	IGS RIVER POINT	\$8,863.25
Jun-19 SUNNY S	HORES:COUNTRY CLUB	\$59,876.30



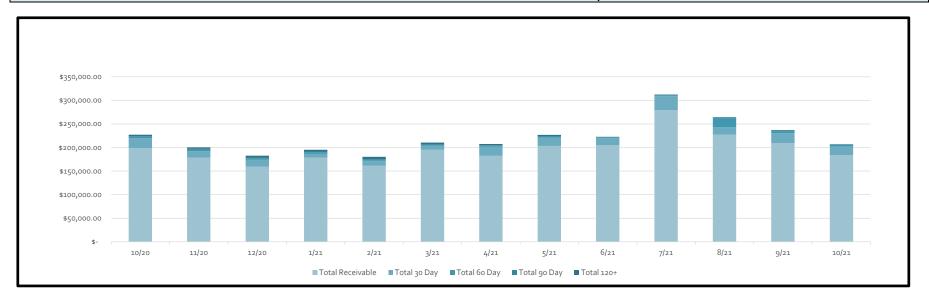
Billing Summary

Description	Nov-20	Nov-21
Number of Accounts Billed	1925	1930
Avg Water Use for Accounts Billed in gallon	13,801	11,218
Total Billed	\$ 187,456	\$ 173,984
Total Aged Receivables	\$ 11 , 050	\$ 9,757
Total Receivables	\$ 198,507	\$ 183,741





12 Month Accounts Receivable and Collections Report



Date	Total Receivable	Total 30 Day	Total 6o Day	Total 90 Day	Total 120+
10/20	\$ 198,506.68	\$ 21,431.04	\$ 3,173.50	\$ 1,185.43	\$ 2,693.59
11/20	\$ 178,479.40	\$ 13,591.84	\$ 3,645.01	\$ 1,621.40	\$ 2,940.67
12/20	\$ 159,072.11	\$ 14,742.33	\$ 2,917.17	\$ 2,216.63	37.13
1/21	\$ 178,362.15	\$ 7,863.54	\$ 3,628.70	\$ 1,448.96	\$ 3,886.01
2/21	\$ 161,052.36	\$ 9,511.84	\$ 2,541.39	\$ 2,078.68	\$ 5,178.28
3/21	\$ 195,018.61	\$ 8,321.57	\$ 1,640.85	\$ 1,751.48	\$ 3,551.58
4/21	\$ 182,130.84	\$ 19,828.14	\$ 1,834.91	\$ 671.60	\$ 2,966.88
5/21	\$ 203,480.29	\$ 17,338.39	\$ 2,454.91	\$ 1,234.54	\$ 2,261.96
6/21	\$ 204,555.19	\$ 15,069.71	\$ 1,673.91	\$ 634.49	\$ 803.40
7/21	\$ 279,055.98	\$ 29,947.72	\$ 1,240.82	\$ 703.37	\$ 1,293.96
8/21	\$ 227,040.36	\$ 16,192.74	\$ 19,280.12	\$ 531.45	\$ 1,401.04
9/21	\$ 209,399.57	\$ 21,150.49	\$ 3,748.33	\$ 1,637.04	\$ 945.19
10/21	\$ 183,740.97	\$ 18,647.17	\$ 3,159.68	\$ 565.85	\$ 815.29

Board Consideration to Write Off	\$0.00	
Board Consideration Collections	\$492.29	12/10/2021
Delinquent Letters Mailed	93	11/8/2021
Delinquent Tags Hung	35	11/22/2021
Disconnects for Non Payment	21	11/29/2021



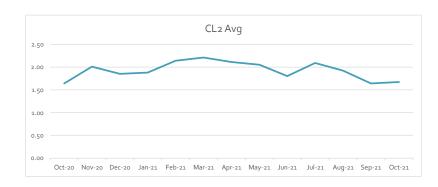
Water Production and Quality

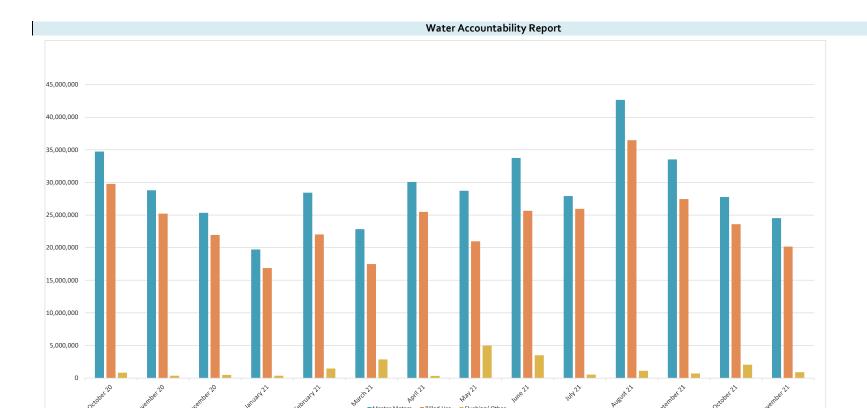
Water Quality Report - Disinfection Monitoring

Current Annual Avg

1.92

Date	CL2 Avg
Oct-20	1.64
Nov-20	2.01
Dec-20	1.85
Jan-21	1.88
Feb-21	2.14
Mar-21	2.21
Apr-21	2.11
May-21	2.05
Jun-21	1.80
Jul-21	2.09
Aug-21	1.92
Sep-21	1.64
Oct-21	1.67





Water Accountability Report Historical

Month	Read Date	Number of Connections	Calendar Month Pumped	Master Meters	Billed Use	Flushing/ Other	Gal.s Loss (-)	Accounted For %
Oct-20	10/27/20	1945	33,821,000	34,748,000	29,778,000	829,200	4,140,800	88%
Nov-20	11/25/20	1946	30,395,000	28,806,000	25,215,000	354,750	3,236,250	89%
Dec-20	12/29/20	1945	23,429,000	25,328,000	21,950,000	472,500	2,905,500	89%
Jan-21	1/27/21	1945	20,074,000	19,717,000	16,864,000	358,500	2,494,500	87%
Feb-21	2/26/21	1945	28,426,000	28,424,000	22,027,000	1,460,500	4,936,500	83%
Mar-21	3/26/21	1946	27,324,000	22,842,000	17,485,000	2,857,500	2,499,500	89%
Apr-21	4/28/21	1947	29,032,000	30,081,000	25,480,000	324,600	4,276,400	86%
May-21	5/28/21	1947	31,582,000	28,727,000	20,964,000	4,975,275	2,787,725	90%
Jun-21	6/29/21	1947	32,241,000	33,746,000	25,649,000	3,491,500	4,605,500	86%
Jul-21	7/28/21	1947	31,582,000	27,910,000	25,946,000	531,200	1,432,800	95%
Aug-21	8/30/21	1947	42,426,000	42,668,000	36,488,000	1,105,500	5,074,500	88%
Sep-21	9/29/21	1945	34,140,000	33,531,000	27,458,000	688,225	5,384,775	84%
Oct-21	10/27/21	1945	31,172,000	27,776,000	23,591,000	2,040,800	2,144,200	92%
Nov-21	11/24/21	1946	26,790,000	24,519,000	20,170,000	893,000	3,456,000	86%

*Sold 1,041,000 gallons to HC151 during freeze * 1,600,000 Kroger leak /water received from HC151 - 1,041,000

temp *2,000,000 for water break at 7811 Lake Mist + 1,000,000 flushed by contractors

DISTRICT: HARRIS COUNTY MUD 132

INVOICE NO. 1135050 - DETAIL

INVOICE DATE: 12/7/2021

12 Dec 2021 07:32:05PM CST

Work Type / Sub	Date	WO	Address	Task Details	Equipment	Labor	Materials/Other	Sales Tax	Total Costs	B/C
Category	Complete	Number			Costs	Costs	Service Costs	Total		
Administrative										
Administrative										
Services	44/45/0004	0710007	0500		* 4.00	010.55	0.1.10	# 0.00	*	
	11/15/2021	2710607	8502 Rebawood Dr	Deliver or Post Notices in a District Area; post notice	\$4.00	\$16.55	\$1.49	\$0.00	\$22.04	N
			Rebawood Di	Administrative Services Total	\$4.00	\$16.55	\$1.49	\$0.00	\$22.04	
				AD Total	\$4.00	\$16.55	\$1.49	\$0.00	\$22.04	
				AD Total	\$4.00	\$10.00	\$1.49	\$0.00	\$22.04	
Maintenance, Lift										
LS1										
General Maintenance & Repairs										
1 topullo	11/9/2021	2706415	8411 Fm 1960 Rd E	Investigate a Problem at a Lift Station; Lift pump vibration	\$12.00	\$49.65	\$0.00	\$0.00	\$61.65	N
	11/11/2021	2708236	8411 Fm 1960 Rd E	Investigate a Problem at a Lift Station; Autodialer call out power failure	\$4.00	\$16.55	\$0.00	\$0.00	\$20.55	N
	11/23/2021	2711623	8411 Fm 1960 Rd E	Winterize a Lift Station; WINTERIZE FACILITY	\$16.00	\$66.20	\$23.86	\$0.00	\$106.06	N
	11/25/2021	2720075	8411 Fm 1960 Rd E	Investigate a Problem at a Lift Station; Hc132 ls1 high level alarm	\$36.00	\$223.43	\$0.00	\$0.00	\$259.43	N
	11/25/2021	2720090	8411 Fm 1960 Rd E	Investigate a Problem at a Lift Station; high level alarm	\$32.00	\$198.61	\$0.00	\$0.00	\$230.61	N
				General Maintenance & Repairs Total	\$100.00	\$554.45	\$23.86	\$0.00	\$678.31	
Maintenance										
	10/31/2021	2699629	8411 Fm 1960 Rd E	General Repair of a Lift Station Asset; Generator rental	\$0.00	\$0.00	\$4,217.95	\$0.00	\$4,217.95	N
	11/9/2021	2702225	8411 Fm 1960 Rd E	Cellular Communications Monthly Service Fee; Sched#: 4673 SchedType: ELEC DateSched: 11/01/21	\$0.00	\$0.00	\$200.00	\$0.00	\$200.00	N
	11/10/2021	2705957	8411 Fm 1960 Rd E	General Repair of a Lift Station Asset; Task: check ATS functions and wire up district genset	\$352.00	\$943.66	\$323.88	\$0.00	\$1,619.54	N
	11/19/2021	2712030	8411 Fm 1960 Rd E	General Repair of a Lift Station Asset; WorldWide Generator rental	\$0.00	\$0.00	\$2,367.19	\$0.00	\$2,367.19	N
	11/25/2021	2720084	8411 Fm 1960 Rd E	General Repair of a Lift Station Asset; Pumps are not working	\$220.00	\$813.29	\$22.12	\$0.00	\$1,055.41	N
				Maintenance Total	\$572.00	\$1,756.95	\$7,131.14	\$0.00	\$9,460.09	
Preventative Maintenance										
	11/29/2021	2695803	8411 Fm 1960 Rd E	Three Month Communication & Alarm System PM (Electrical); Sched#: 1394 SchedType: ELEC DateSched: 11/01/21	\$48.00	\$113.23	\$15.02	\$0.00	\$176.25	N
				Preventative Maintenance Total	\$48.00	\$113.23	\$15.02	\$0.00	\$176.25	
				LS1 Total	\$720.00	\$2,424.62	\$7,170.02	\$0.00	\$10,314.64	

12 Dec 2021 07:32:05PM CST

Go Green! Think before you print.

DISTRICT: HARRIS COUNTY MUD 132

INVOICE NO. 1135050 - DETAIL

Work Type / Sub Category	Date Complete	WO Number	Address	Task Details	Equipment Costs	Labor Costs	Materials/Other Service Costs	Sales Tax Total	Total Costs	B/C
LS2	Complete	Number			00313	00313	Service Costs	Total		
General Maintenance & Repairs										
	11/11/2021	2708233	7603 Kings River Pt	Investigate a Problem at a Lift Station; call out power failure	\$4.00	\$16.55	\$0.00	\$0.00	\$20.55	N
	11/23/2021	2711624	7603 Kings River Pt	Winterize a Lift Station; WINTERIZE FACILITY	\$12.00	\$49.65	\$22.37	\$0.00	\$84.03	N
	11/23/2021	2718237	7603 Kings River Pt	Investigate a Problem at a Lift Station; back flow preventer broken.	\$8.00	\$33.10	\$0.00	\$0.00	\$41.10	N
	11/29/2021	2720288	7603 Kings River Pt	Locate a Water System Asset; BACKFLOW AT LIFT STATION IS BROKEN. PLEASE SEE WHAT IT WOULD NEED TO BE REPAIRED AND EMAIL IT OVER TO JESSICA TO GET APPROVAL FROM THE OPERATOR - CALLED IN BY	\$36.00	\$244.63	\$0.00	\$0.00	\$280.63	N
				General Maintenance & Repairs Total	\$60.00	\$343.93	\$22.37	\$0.00	\$426.31	
Inspections										
	11/30/2021	2721640	7603 Kings River Pt	Backflow Prevention Inspection - Commercial; INSPECT AFTER REPAIR / REPLACE	\$0.00	\$0.00	\$100.00	\$0.00	\$100.00	N
				Inspections Total	\$0.00	\$0.00	\$100.00	\$0.00	\$100.00	
Other Maintenance										
	11/2/2021	2671362	7603 Kings River Pt	Lift Station Cleanup; Sched#: 7058 SchedType: CSEM DateSched: 10/01/21	\$1,148.00	\$215.34	\$269.61	\$0.00	\$1,632.95	N
				Other Maintenance Total	\$1,148.00	\$215.34	\$269.61	\$0.00	\$1,632.95	
Predictive Maintenance										
	11/17/2021	2695809	7603 Kings River Pt	Annual Infrared Survey PM (Electrical) must verify work type; Sched#: 3152 SchedType: ELEC DateSched: 11/01/21	\$432.60	\$247.59	\$0.00	\$0.00	\$680.19	N
	11/24/2021	2695814	7603 Kings River Pt	One Month Generator Load Test PM (Mechanical) must verify work type; Sched#: 7309 SchedType: ELEC DateSched: 11/01/21	\$48.00	\$113.23	\$2.09	\$0.00	\$163.32	N
				Predictive Maintenance Total	\$480.60	\$360.82	\$2.09	\$0.00	\$843.51	
Preventative Maintenance										
	11/24/2021	2695804	7603 Kings River Pt	Three Month Communication & Alarm System PM (Electrical); Sched#: 1395 SchedType: ELEC DateSched: 11/01/21	\$48.00	\$113.23	\$14.19	\$0.00	\$175.42	N
				Preventative Maintenance Total	\$48.00	\$113.23	\$14.19	\$0.00	\$175.42	
				LS2 Total	\$1,736.60	\$1,033.32	\$408.26	\$0.00	\$3,178.19	

MARK LLC

DISTRICT: HARRIS COUNTY MUD 132

INVOICE DATE: 12/7/2021

INVOICE NO. 1135050 - DETAIL

Work Type / Sub	Date	WO	Address	Task Details	Equipment	Labor	Materials/Other	Sales Tax	Total Costs	B/C
Category LS3	Complete	Number			Costs	Costs	Service Costs	Total		
General										
Maintenance &										
Repairs	/ /				2		• • • •			
	11/23/2021	2711625	21310 Atascocita	Winterize a Lift Station; WINTERIZE FACILITY	\$4.00	\$16.55	\$1.49	\$0.00	\$22.04	N
			Point Dr							
				General Maintenance & Repairs Total	\$4.00	\$16.55	\$1.49	\$0.00	\$22.04	
Other Maintenance										
	11/2/2021	2671363	21310	Lift Station Cleanup; Sched#: 7059	\$848.00	\$215.34	\$142.20	\$0.00	\$1,205.54	N
			Atascocita Point Dr	SchedType: CSEM DateSched: 10/01/21						
				Other Maintenance Total	\$848.00	\$215.34	\$142.20	\$0.00	\$1,205.54	
Predictive										
Maintenance						4			4	
	11/23/2021	2695815	21310 Atascocita	One Month Generator Load Test PM (Mechanical) must verify work	\$48.00	\$113.23	\$2.09	\$0.00	\$163.32	N
			Point Dr	type; Sched#: 7310 SchedType:						
				ELEC DateSched: 11/01/21						
				Predictive Maintenance Total	\$48.00	\$113.23	\$2.09	\$0.00	\$163.32	
Preventative Maintenance										
	11/29/2021	2695805	21310 Atascocita	Three Month Communication & Alarm System PM (Electrical);	\$32.00	\$75.49	\$2.09	\$0.00	\$109.58	N
			Point Dr	Sched#: 1396 SchedType: ELEC						
				DateSched: 11/01/21						
				Preventative Maintenance Total	\$32.00	\$75.49	\$2.09	\$0.00	\$109.58	
				LS3 Total	\$932.00	\$420.61	\$147.86	\$0.00	\$1,500.47	
				LS Total	\$3,388.60	\$3,878.56	\$7,726.15	\$0.00	\$14,993.30	
Maintenance, Sewer										
Construction Maintenance										
	8/20/2021	2635783	20502	Repair, Replace, Adjust,	\$411.00	\$354.93	\$221.71	\$0.00	\$987.64	N
			Atascocita Shores Dr	Recondition a Sewer System Asset; FRONT EASEMENT,						
				RAISE MANHOLE AND BREAK						
				THE LID FREE, NON EMERGENCY,						
				X-STREET: LAKE SHORE VILLE						
				Construction Maintenance Total	\$411.00	\$354.93	\$221.71	\$0.00	\$987.64	
General										
Maintenance & Repairs										
	11/4/2021	2701227	20224 Sunny Shores Dr	Investigate a Sewer System Problem; toilets over flowing	\$144.00	\$632.68	\$0.23	\$0.00	\$776.91	N
	11/18/2021	2714364	8323 Rebawood Dr	Investigate a Sewer System Problem; investigate manhole	\$12.00	\$45.83	\$4.46	\$0.00	\$62.29	N

12 Dec 2021 07:32:05PM CST

12 Dec 2021 07:32:05PM CST

Go Green! Think before you print.

DISTRICT: HARRIS COUNTY MUD 132

INVOICE NO. 1135050 - DETAIL

Work Type / Sub	Date	WO	Address	Task Details	Equipment	Labor	Materials/Other	Sales Tax	Total Costs	B/C
Category	Complete	Number			Costs	Costs	Service Costs	Total		
	11/24/2021	2718195	19515 Gamble Oak Dr	Investigate a Sewer System Problem; Customer states per plumber after running camera there's blockage on our end	\$12.00	\$35.09	\$0.57	\$0.00	\$47.66	N
				General Maintenance & Repairs Total	\$168.00	\$713.60	\$5.26	\$0.00	\$886.86	
Grease Trap Inspections										
	11/2/2021	2698578	7351 Fm 1960 E	Grease Trap Installation & Inspections - Commercial;	\$0.00	\$0.00	\$135.00	\$0.00	\$135.00	Z
	11/23/2021	2716698	6700 Fm 1960 E Sonic	Grease Trap Installation & Inspections - Commercial;	\$0.00	\$0.00	\$135.00	\$0.00	\$135.00	N
				Grease Trap Inspections Total	\$0.00	\$0.00	\$270.00	\$0.00	\$270.00	
Other Maintenance										
	11/4/2021	2701747	20224 Sunny Shores Dr	Sewer System Main Line Cleaning; Jet S/S line backed up	\$898.00	\$562.74	\$13.61	\$0.00	\$1,474.34	N
				Other Maintenance Total	\$898.00	\$562.74	\$13.61	\$0.00	\$1,474.34	
				MS Total	\$1,477.00	\$1,631.27	\$510.57	\$0.00	\$3,618.84	
Maintenance, Water										
Construction Maintenance										
	9/17/2021	2619075	7411 Fm 1960 E	Locate a Water System Asset; front easement, non emergency, cross street atascocita rd	\$175.50	\$203.60	\$2.97	\$0.00	\$382.07	N
	9/17/2021	2660332	7355 Fm 1960 E Irr 1	Repair, Replace, Adjust, Recondition a Water System Asset; Lowe's - set 1 1/2" smart meter	\$351.00	\$231.52	\$83.55	\$0.00	\$666.07	N
	9/23/2021	2662130	19911 Sweetgum Forest Dr	Repair, Replace, Adjust, Recondition a Water System Asset; NON EMERGENCY** FRONT EASE** TAP LINE REPAIR** X- 17TH GREEN DR	\$1,404.00	\$1,379.32	\$128.58	\$0.00	\$2,911.90	N
	9/24/2021	2664074	8123 17th Green Dr	Repair a Water System Service Line; Repair tapline Cross street is 12 Fairway Front easement non emergency	\$877.50	\$840.41	\$152.68	\$0.00	\$1,870.59	N
	10/21/2021	2685688	7927 Fm 1960 E	Repair, Replace, Adjust, Recondition a Water System Asset; Reconnect 1" PVC line and repair leak.	\$1,420.00	\$2,876.31	\$180.85	\$0.00	\$4,477.16	N
	11/17/2021	2689148	7811 Fm 1960 E	Repair, Replace, Adjust, Recondition a Water System Asset; Words of life Church - Move meter out of right of way and reconnect to costumer line	\$2,141.75	\$2,986.90	\$591.95	\$0.00	\$5,720.61	N

INFRAMARK, LLC 12 Dec 2021 07:32:05PM CST

Go Green! Think before you print.

DISTRICT: HARRIS COUNTY MUD 132

INVOICE NO. 1135050 - DETAIL

Work Type / Sub	Date	WO	Address	Task Details	Equipment	Labor	Materials/Other	Sales Tax	Total Costs	B/C
Category	Complete	Number			Costs	Costs	Service Costs	Total		
	11/5/2021	2692052	8114 Rebawood Dr	Repair a Water System Service Line; Non emergency > Cross street fawn hallow ct > Front repairing a long tapline that's leaking	\$789.75	\$865.43	\$37.80	\$0.00	\$1,692.97	N
	11/10/2021	2706478	8110 Rebawood Dr	Repair a Water System Service Line; The work that's going to be done is they're going to check to see if they pinched the line which is causing the customer to have low pressure front easement xstreet fawn hollow ct non emergency	\$502.50	\$545.02	\$7.76	\$0.00	\$1,055.27	N
	11/9/2021	2707668	HC132 District Area	Hauling and Clean-up of Spoil Materials (concrete, asphalt, dirt, etc.); haul of concrete from job site)	\$251.25	\$272.51	\$2.97	\$0.00	\$526.73	
				Construction Maintenance Total	\$7,913.25	\$10,201.01	\$1,189.10	\$0.00	\$19,303.36	
CSI Inspections										ĺ
	11/2/2021	2698576	7351 Fm 1960 E	Customer Service Inspection - Fixture - Commercial; Scheduled: 11/2 - afternoon. Customer Service Inspection with Harris County Health Form	\$0.00	\$0.00	\$300.00	\$0.00	\$300.00	N
	11/23/2021	2716695	6700 Fm 1960 E Sonic	Customer Service Inspection - Fixture - Commercial; Scheduled: Tuesday 11/23 - Morning. Customer Service Inspection with Health Form	\$0.00	\$0.00	\$250.00	\$0.00	\$250.00	N
				CSI Inspections Total	\$0.00	\$0.00	\$550.00	\$0.00	\$550.00	
General Maintenance & Repairs										
	11/5/2021	2699635	7025 Fm 1960 E	Investigate a Water System Problem; Überrito Mexican Grill is experiencing low water pressure. Water softner is bypass . pls inv	\$8.00	\$23.40	\$0.57	\$0.00	\$31.97	N
	11/3/2021	2699831	8300 Fm 1960 E	Turn Off Water Service-Customer Requested for Repair; cci to req t/off for repairs around 10am	\$0.00	\$0.00	\$25.00	\$0.00	\$25.00	N
	11/3/2021	2700095	HC132 District Area	Billing Turn Off Multi-Address WO- See Bulk Accounts tab for list of Addresses;	\$0.00	\$0.00	\$150.00	\$0.00	\$150.00	N
	10/29/2021	2700468	HC132 District Area	AMR Administrative Duties;	\$0.00	\$128.41	\$0.00	\$0.00	\$128.41	N
	11/3/2021	2700533	20039 18th Fairway Dr	Turn On Water Service After Disconnect for Non Payment; cs email request to reconnect	\$0.00	\$0.00	\$25.00	·	\$25.00	
	11/3/2021	2700756	6400 Fm 1960 E	Investigate Water System Leak; cs email reporting leak at meter	\$12.00	\$23.40	\$2.06	\$0.00	\$37.46	Z

12 Dec 2021 07:32:05PM CST

Go Green! Think before you print.

DISTRICT: HARRIS COUNTY MUD 132

DIGITALOT : TIPARANO GOGINTT MIGD TO

INVOICE NO. 1135050 - DETAIL

Work Type / Sub Category	Date Complete	WO Number	Address	Task Details	Equipment Costs	Labor Costs	Materials/Other Service Costs	Sales Tax Total	Total Costs	B/C
	11/3/2021	2701043	8526 Pines Place Dr	Customer Move In - Read Meter, Reconnect or Turn On Service;	\$0.00	\$0.00	\$25.00	\$0.00	\$25.00	N
	11/3/2021	2701221	8011 17th Green Dr	Turn On Water Service After Disconnect for Non Payment; cs email request	\$0.00	\$0.00	\$25.00	\$0.00	\$25.00	N
	11/4/2021	2701259	8526 Pines Place Dr	No Water Call, Investigate Problem; CUSTOMER HAS NO WATER PLS INV.	\$8.00	\$23.40	\$0.00	\$0.00	\$31.40	N
	11/4/2021	2701451	HC132 District Area	Billing Turn Off Multi-Address WO- See Bulk Accounts tab for list of Addresses;	\$0.00	\$0.00	\$50.00	\$0.00	\$50.00	N
	11/4/2021	2701505	19522 Gamble Oak Dr	Customer Move Out - Read Meter, Disconnect or Turn Off Service;	\$0.00	\$0.00	\$25.00	\$0.00	\$25.00	N
	11/4/2021	2701759	20027 Legend Oak Dr	AMR Communication Error; ACTIVATION NEEDED ERROR- CONFIRM METER & ENDPOINT #, GET READ, FLUSH LINE TO ACTIVATE EP, IF UNABLE TO FLUSH USE HANDHELD TO ACTIVATE.	\$4.00	\$11.70	\$0.00	\$0.00	\$15.70	N
	11/5/2021	2701761	7355 Fm 1960 E Irr 1	AMR Communication Error; ACTIVATION NEEDED ERROR- CONFIRM METER & ENDPOINT #, GET READ, FLUSH LINE TO ACTIVATE EP, IF UNABLE TO FLUSH USE HANDHELD TO ACTIVATE.	\$4.00	\$11.70	\$0.00	\$0.00	\$15.70	N
	11/8/2021	2701770	26 Kings River Ct	AMR Communication Error; ACTIVATION NEEDED ERROR- CONFIRM METER & ENDPOINT #, GET READ, FLUSH LINE TO ACTIVATE EP, IF UNABLE TO FLUSH USE HANDHELD TO ACTIVATE.	\$8.00	\$23.40	\$0.00	\$0.00	\$31.40	N
	11/8/2021	2701772	7359 Fm 1960 E Irr 1	AMR Communication Error; ACTIVATION NEEDED ERROR- CONFIRM METER & ENDPOINT #, GET READ, FLUSH LINE TO ACTIVATE EP, IF UNABLE TO FLUSH USE HANDHELD TO ACTIVATE.	\$8.00	\$23.40	\$0.00	\$0.00	\$31.40	N
	11/8/2021	2701775	7208 Fm 1960 E Irr 1	AMR Communication Error; ACTIVATION NEEDED ERROR- CONFIRM METER & ENDPOINT #, GET READ, FLUSH LINE TO ACTIVATE EP, IF UNABLE TO FLUSH USE HANDHELD TO ACTIVATE.	\$8.00	\$23.40	\$0.00	\$0.00	\$31.40	N

12 Dec 2021 07:32:05PM CST

Go Green! Think before you print.

DISTRICT: HARRIS COUNTY MUD 132

INVOICE NO. 1135050 - DETAIL

Work Type / Sub Category	Date Complete	WO Number	Address	Task Details	Equipment Costs	Labor Costs	Materials/Other Service Costs	Sales Tax Total	Total Costs	B/C
	11/8/2021	2701778	6945 Fm 1960 E	AMR Communication Error; ACTIVATION NEEDED ERROR- CONFIRM METER & ENDPOINT #, GET READ, FLUSH LINE TO ACTIVATE EP, IF UNABLE TO FLUSH USE HANDHELD TO ACTIVATE.	\$8.00	\$23.40	\$0.00		\$31.40	N
	11/8/2021	2701781	7029 Fm 1960 E	AMR Communication Error; ACTIVATION NEEDED ERROR- CONFIRM METER & ENDPOINT #, GET READ, FLUSH LINE TO ACTIVATE EP, IF UNABLE TO FLUSH USE HANDHELD TO ACTIVATE.	\$4.00	\$11.70	\$0.00	\$0.00	\$15.70	N
	11/8/2021	2701784	7407 FM 1960 E	AMR Communication Error; ACTIVATION NEEDED ERROR- CONFIRM METER & ENDPOINT #, GET READ, FLUSH LINE TO ACTIVATE EP, IF UNABLE TO FLUSH USE HANDHELD TO ACTIVATE.	\$4.00	\$11.70	\$0.00	\$0.00	\$15.70	N
	11/4/2021	2701920	20939 Atascocita Point Dr	Turn On Water Service After Disconnect for Non Payment;	\$0.00	\$0.00	\$25.00	\$0.00	\$25.00	N
	11/4/2021	2702089	8306 Acapulco Cove Dr	Investigate a Water System Problem; investigate meter	\$8.00	\$23.40	\$1.72	\$0.00	\$33.12	N
	11/5/2021	2702278	20506 Spoonwood Dr	Turn On Water Service After Disconnect for Non Payment;	\$0.00	\$0.00	\$25.00	\$0.00	\$25.00	N
	11/8/2021	2702794	20939 Atascocita Point Dr	Read Meter, Check For Leaks, Customer Requested;	\$8.00	\$23.40	\$0.23	\$0.00	\$31.63	N
	11/5/2021	2702810	8207 Amber Cove Dr	Customer Move Out - Read Meter, Disconnect or Turn Off Service;	\$0.00	\$0.00	\$25.00	\$0.00	\$25.00	N
	11/5/2021	2702825	8207 Amber Cove Dr	Customer Move In - Read Meter, Reconnect or Turn On Service;	\$0.00	\$0.00	\$25.00	\$0.00	\$25.00	N
	11/5/2021	2703337	20343 Atascocita Shores Dr	Investigate Water System Leak; leak at meter	\$8.00	\$23.40	\$2.06	\$0.00	\$33.45	N
	11/8/2021	2704289	7815 12th Fairway Ln	Customer Move Out - Read Meter, Disconnect or Turn Off Service;	\$0.00	\$0.00	\$25.00	\$0.00	\$25.00	N
	11/10/2021	2705205	20339 Atascocita Shores Dr	Investigate Water System Leak; investigate leak	\$8.00	\$23.40	\$2.32	\$0.00	\$33.72	N
	11/8/2021	2705206	20339 Atascocita Shores Dr	Relocate, Repair, Replace or Recondition Water System Asset; replace broken meter nipple	\$12.00	\$35.09	\$10.02	\$0.00	\$57.11	N
	11/8/2021	2705207	20339 Atascocita Shores Dr	Repair, Replace or Adjust a Water Meter Box Assembly; replace broken box	\$4.00	\$11.70	\$21.29	\$0.00	\$36.99	N
_	11/9/2021	2705462	18903 Atasca Oaks Dr	Customer Move Out - Read Meter, Disconnect or Turn Off Service;	\$0.00	\$0.00	\$25.00	\$0.00	\$25.00	N
	11/9/2021	2705601	18903 Atasca Oaks Dr	Customer Move In - Read Meter, Reconnect or Turn On Service;	\$0.00	\$0.00	\$25.00	\$0.00	\$25.00	N

12 Dec 2021 07:32:05PM CST

Go Green! Think before you print.

DISTRICT: HARRIS COUNTY MUD 132

INVOICE NO. 1135050 - DETAIL

Work Type / Sub Category	Date Complete	WO Number	Address	Task Details	Equipment Costs	Labor Costs	Materials/Other Service Costs	Sales Tax Total	Total Costs	B/C
	11/11/2021	2705688	20003 Sweetgum Forest Dr	Investigate Water System Leak; Leak at meter	\$8.00	\$23.40	\$2.29	\$0.00	\$33.69	N
	11/9/2021	2705757	HC132 District Area	Meet and/or Assist Consultants or Contractors at a Water System; Meeting with construction crew to turn off a old main valve	\$12.00	\$35.09	\$0.57	\$0.00	\$47.67	N
	11/9/2021	2705760	HC132 District Area	Turn Off, Disconnect Water Service for Non Payment - Vacant With Usage, NSF Returned Check, or Delinquent List - From Billing Department; country club/ sunny shores meter-24338626 read-42715.0	\$0.00	\$0.00	\$25.00	\$0.00	\$25.00	N
	11/11/2021	2705786	8110 Rebawood Dr	Investigate a Water System Problem; cci to report low pressure	\$12.00	\$35.09	\$0.57	\$0.00	\$47.66	N
	11/9/2021	2705863	HC132 District Area	Meet and/or Assist Consultants or Contractors at a Water System; meet with contractors	\$12.00	\$45.83	\$0.57	\$0.00	\$58.40	N
	11/9/2021	2706073	HC132 District Area	Meet and/or Assist Consultants or Contractors at a Water System; Met with allied to do a pressure test	\$28.00	\$106.94	\$0.00	\$0.00	\$134.94	N
	11/10/2021	2706480	8202 Arrow Cove Ct	Investigate Water System Leak; neighbor reported leak from house	\$20.00	\$70.18	\$0.57	\$0.00	\$90.75	N
	11/9/2021	2706487	20003 Sweetgum Forest Dr	Investigate Water System Leak; Pls have water turned on , and pls investigate leak at meter customer had plumber out prior to calling us and he stated the leak is on our side	\$8.00	\$35.09	\$0.00	\$0.00	\$43.09	N
	11/9/2021	2706488	20003 Sweetgum Forest Dr	No Water Call, Investigate Problem; Pls have water turned on , and pls investigate leak at meter customer had plumber out prior to calling us and he stated the leak is on our side	\$4.00	\$17.55	\$0.00	\$0.00	\$21.55	N
	11/10/2021	2706553	20014 Pinehurst Bend Dr	Customer Move Out - Read Meter, Disconnect or Turn Off Service;	\$0.00	\$0.00	\$25.00	\$0.00	\$25.00	N
	11/29/2021	2706622	HC132 District Area	Check for Zero Usage (Stuck or Broken Meter, Separate WO to Replace) Multi-Address WO - See Bulk Accounts tab for list of Addresses;	\$232.00	\$678.49	\$0.00	\$0.00	\$910.49	N
	11/10/2021	2706855	20014 Pinehurst Bend Dr	Customer Move In - Read Meter, Reconnect or Turn On Service;	\$0.00	\$0.00	\$25.00	\$0.00	\$25.00	N
	11/10/2021	2706953	20114 Pinehurst Dr	No Water Call, Investigate Problem; customer reports no water, please investigate.	\$4.00	\$11.70	\$0.00	\$0.00	\$15.70	N

12 Dec 2021 07:32:05PM CST

Go Green! Think before you print.

DISTRICT: HARRIS COUNTY MUD 132

INVOICE NO. 1135050 - DETAIL

Work Type / Sub	Date	WO	Address	Task Details	Equipment	Labor	Materials/Other	Sales Tax	Total Costs	B/C
Category	Complete	Number			Costs	Costs	Service Costs	Total		
	11/10/2021	2707120	8527 Pines Place Dr	Turn On Water Service After Disconnect for Non Payment; Please re-connect from turn off.	\$0.00	\$0.00	\$25.00	\$0.00	\$25.00	N
	11/10/2021	2707158	20327 Atascocita Shores Dr	Meet and/or Assist Consultants or Contractors at a Water System; Meeting with JW from android construction and golf course club house	\$8.00	\$23.40	\$0.57	\$0.00	\$31.97	N
	11/11/2021	2707866	Country Club Dr @ Sunny Shores Dr	Customer Move Out - Read Meter, Disconnect or Turn Off Service;	\$0.00	\$0.00	\$25.00	\$0.00	\$25.00	N
	11/11/2021	2707923	Country Club Dr @ Sunny Shores Dr	Customer Move In - Read Meter, Reconnect or Turn On Service;	\$0.00	\$0.00	\$25.00	\$0.00	\$25.00	N
	11/11/2021	2708110	8527 Pines Place Dr	No Water Call, Investigate Problem;	\$4.00	\$11.70	\$0.00	\$0.00	\$15.70	N
	11/11/2021	2708453	HC132 District Area	Meet and/or Assist Consultants or Contractors at a Water System; locate valves for tie in	\$44.00	\$168.05	\$0.00	\$0.00	\$212.05	N
	11/11/2021	2708819	20114 Pinehurst Dr	Customer Move Out - Read Meter, Disconnect or Turn Off Service; mtr # 24338626 front entracne country club / sunny shore per allan	\$0.00	\$0.00	\$25.00	\$0.00	\$25.00	N
	11/11/2021	2708820	20114 Pinehurst Dr	Customer Move In - Read Meter, Reconnect or Turn On Service;	\$0.00	\$0.00	\$25.00	\$0.00	\$25.00	N
	11/15/2021	2710260	20350 Allegro Shores Ln	Customer Move Out - Read Meter, Disconnect or Turn Off Service;	\$0.00	\$0.00	\$25.00	\$0.00	\$25.00	N
	11/15/2021	2710928	20003 Sweetgum Forest Dr	Investigate a Water System Problem; Investigate issue	\$16.00	\$61.11	\$0.57	\$0.00	\$77.68	N
	11/17/2021	2710981	20239 Atascocita Shores Dr	Investigate Water System Leak; Customer reporting water around meter - Please call customer to let them know if leak on their side	\$20.00	\$58.49	\$0.80	\$0.00	\$79.29	N
	11/17/2021	2711083	20003 Sweetgum Forest Dr	Relocate, Repair, Replace or Recondition Water System Asset; Replacing a curb stop	\$24.00	\$70.19	\$48.52	\$0.00	\$142.71	N
	11/17/2021	2711231	20003 Sweetgum Forest Dr	Repair, Replace or Adjust a Water Meter Box Assembly; Replacing a broken box	\$4.00	\$11.70	\$22.77	\$0.00	\$38.47	N
	11/16/2021	2711520	6925 Fm 1960 E	Customer Move Out - Read Meter, Disconnect or Turn Off Service;	\$0.00	\$0.00	\$25.00	\$0.00	\$25.00	N
	11/16/2021	2711521	6925 Fm 1960 E Irr 1	Customer Move Out - Read Meter, Disconnect or Turn Off Service;	\$0.00	\$0.00	\$25.00	\$0.00	\$25.00	N
	11/16/2021	2711572	6925 Fm 1960 E	Customer Move In - Read Meter, Reconnect or Turn On Service;	\$0.00	\$0.00	\$25.00	\$0.00	\$25.00	N
	11/16/2021	2711573	6925 Fm 1960 E Irr 1	Customer Move In - Read Meter, Reconnect or Turn On Service;	\$0.00	\$0.00	\$25.00	\$0.00	\$25.00	N
	11/16/2021	2712060	HC132 District Area	Investigate a Water System Problem; investigate issue for engineer	\$56.00	\$213.88	\$0.00	\$0.00	\$269.88	N

12 Dec 2021 07:32:05PM CST

Go Green! Think before you print.

DISTRICT: HARRIS COUNTY MUD 132

INVOICE NO. 1135050 - DETAIL

Work Type / Sub Category	Date Complete	WO Number	Address	Task Details	Equipment Costs	Labor Costs	Materials/Other Service Costs	Sales Tax Total	Total Costs	B/C
Sutsgory	11/16/2021	2712066	8515 Pines Place Dr	Investigate Water System Leak; hydrant leaking in front of the house	\$20.00	\$58.49	\$2.06		\$80.55	N
	11/17/2021	2712744	7132 Fm 1960 E Bldg A	Customer Move Out - Read Meter, Disconnect or Turn Off Service;	\$0.00	\$0.00	\$25.00	\$0.00	\$25.00	N
	11/17/2021	2712745	20350 Allegro Shores Ln	Customer Move Out - Read Meter, Disconnect or Turn Off Service;	\$0.00	\$0.00	\$25.00	\$0.00	\$25.00	N
	11/17/2021	2712794	7132 Fm 1960 E Bldg A	Customer Move In - Read Meter, Reconnect or Turn On Service;	\$0.00	\$0.00	\$25.00	\$0.00	\$25.00	N
	11/17/2021	2712795	20543 Atascocita Shores Dr	Customer Move In - Read Meter, Reconnect or Turn On Service;	\$0.00	\$0.00	\$25.00	\$0.00	\$25.00	N
	11/17/2021	2713257	HC132 District Area	Hang Tags in District Area (Delinquent, NSF, customer service notice, boil water notices (active & resend), VWU); Hang tags for apartments that are going to be out of water tomorrow night	\$12.00	\$35.09	\$0.69	\$0.00	\$47.79	N
	11/18/2021	2713439	6925 Fm 1960 E	Meet and/or Assist Consultants or Contractors at a Water System; assist with locating meter	\$8.00	\$23.40	\$0.57	\$0.00	\$31.97	N
	11/18/2021	2713985	20723 Atascocita Shores Dr	Customer Move Out - Read Meter, Disconnect or Turn Off Service;	\$0.00	\$0.00	\$25.00	\$0.00	\$25.00	N
	11/18/2021	2714041	20723 Atascocita Shores Dr	Customer Move In - Read Meter, Reconnect or Turn On Service;	\$0.00	\$0.00	\$25.00	\$0.00	\$25.00	N
	11/18/2021	2714436	HC132 District Area	Meet and/or Assist Consultants or Contractors at a Water System; Met with business that will be effected by the removal of the old water main	\$12.00	\$45.83	\$0.57	\$0.00	\$58.40	N
	11/22/2021	2714484	HC132 District Area	Investigate a Water System Problem; Try to find leak in 132	\$76.00	\$250.90	\$0.00	\$0.00	\$326.90	N
	11/19/2021	2714715	8738 Summit Pines Dr	Customer Move Out - Read Meter, Disconnect or Turn Off Service;	\$0.00	\$0.00	\$25.00	\$0.00	\$25.00	N
	11/22/2021	2714822	HC132 District Area	Investigate a Water System Problem; 3rd esp on pinehurst spr Checked mtr for Dylan	\$12.00	\$35.09	\$0.00	\$0.00	\$47.09	N
	11/19/2021	2714823	HC132 District Area	Investigate a Water System Problem; Atascocita shores/fm1960 Checked for Mtrs for Dylan	\$4.00	\$11.70	\$0.00	\$0.00	\$15.70	N
	11/19/2021	2714824	HC132 District Area	Investigate a Water System Problem; Dug in box to find what mtr was for Dylan Atascocita shores	\$16.00	\$46.79	\$1.49	\$0.00	\$64.28	N
	11/19/2021	2714926	20335 Acapulco Cove Dr	Investigate Water System Leak; Customer stopped me and asked me to investigate a leak	\$44.00	\$150.15	\$2.06	\$0.00	\$196.21	N

12 Dec 2021 07:32:05PM CST

Go Green! Think before you print.

DISTRICT: HARRIS COUNTY MUD 132

INVOICE NO. 1135050 - DETAIL

Work Type / Sub Category	Date Complete	WO Number	Address	Task Details	Equipment Costs	Labor Costs	Materials/Other Service Costs	Sales Tax Total	Total Costs	В/С
Jacogory	11/19/2021	2715147	20239 Atascocita Shores Dr	Read Meter, Check For Leaks, Customer Requested; check for leak, test accuracy, tag door	\$8.00	\$23.40	\$0.23		\$31.63	N
	11/19/2021	2715489	7132 Fm 1960 E Bldg A	Investigate a Water System Problem; Please investigate sinking concrete near storm drain in parking lot (marked w/ yellow tape) near Burn Boot Camp.	\$8.00	\$23.40	\$2.97	\$0.00	\$34.37	N
	11/22/2021	2716357	20414 Spoonwood Dr	Customer Move Out - Read Meter, Disconnect or Turn Off Service;	\$0.00	\$0.00	\$25.00	\$0.00	\$25.00	N
	11/22/2021	2716358	20514 Atascocita Shores Dr	Customer Move Out - Read Meter, Disconnect or Turn Off Service;	\$0.00	\$0.00	\$25.00	\$0.00	\$25.00	N
	11/22/2021	2716786	20414 Spoonwood Dr	Customer Move In - Read Meter, Reconnect or Turn On Service;	\$0.00	\$0.00	\$25.00	\$0.00	\$25.00	N
	11/23/2021	2716857	HC132 District Area	Meet and/or Assist Consultants or Contractors at a Water System; meet with weber	\$36.00	\$137.50	\$0.00	\$0.00	\$173.50	N
	11/23/2021	2717724	19607 Fairway Island Dr	Customer Move Out - Read Meter, Disconnect or Turn Off Service;	\$0.00	\$0.00	\$25.00	\$0.00	\$25.00	N
	11/23/2021	2717725	19507 Sandy Shore Ln	Customer Move Out - Read Meter, Disconnect or Turn Off Service;	\$0.00	\$0.00	\$25.00	\$0.00	\$25.00	N
	11/29/2021	2718122	8515 Pines Place Dr	Meet and/or Assist Consultants or Contractors at a Water System; Met with Charlie about the hydrant	\$12.00	\$35.09	\$0.57	\$0.00	\$47.66	N
	11/24/2021	2718386	20527 Perryoak Dr	Investigate Water System Leak; The customer reported water coming from the meter	\$12.00	\$35.09	\$2.06	\$0.00	\$49.15	N
	11/24/2021	2718728	8202 Arrow Cove Ct	Meet and/or Assist Consultants or Contractors at a Water System; Meet with Mako crew the turn off the main	\$32.00	\$93.59	\$0.57	\$0.00	\$126.16	N
	11/24/2021	2719643	8738 Summit Pines Dr	Customer Move In - Read Meter, Reconnect or Turn On Service;	\$0.00	\$0.00	\$25.00	\$0.00	\$25.00	N
	11/24/2021	2719738	20514 Atascocita Shores Dr	Customer Move In - Read Meter, Reconnect or Turn On Service;	\$0.00	\$0.00	\$25.00	\$0.00	\$25.00	N
	11/24/2021	2719783	HC132 District Area	Meet and/or Assist Consultants or Contractors at a Water System; Meet with engineer	\$40.00	\$152.78	\$0.00	\$0.00	\$192.78	N
	11/24/2021	2719890	8123 17th Green Dr	Investigate Water System Leak; CCI LEAK AT METER	\$8.00	\$23.40	\$2.06	\$0.00	\$33.46	N
	11/24/2021	2720022	8123 17th Green Dr	Investigate a Water System Problem; Investigate problem	\$20.00	\$87.30	\$0.00	\$0.00	\$107.30	N
	11/27/2021	2720179	8422 Bunker Bend Dr	Investigate Water System Leak; cci to report a main line break	\$24.00	\$105.94	\$2.06	\$0.00	\$132.00	N
	11/30/2021	2721878	19722 Sweet Forest Ln	Investigate Poor Water Quality of a Water System; water is discolored sediment water pls investigate	\$24.00	\$70.19	\$2.06	\$0.00	\$96.24	N
	10/4/2021	2722119	HC132 District Area	Investigate a Water System Problem; Pcard was for wo 2674039, but wo is closed	\$0.00	\$0.00	\$16.74	\$0.00	\$16.74	N
	11/19/2021	2724202	HC132 District Area	AMR Administrative Duties;	\$0.00	\$85.60	\$0.00	\$0.00	\$85.60	N

DISTRICT: HARRIS COUNTY MUD 132

INVOICE NO. 1135050 - DETAIL

INVOICE DATE: 12/7/2021

Work Type / Sub	Date	WO	Address	Task Details	Equipment	Labor	Materials/Other	Sales Tax	Total Costs	B/C
Category	Complete	Number			Costs	Costs	Service Costs	Total		
				General Maintenance & Repairs Total	\$1,068.00	\$3,688.01	\$1,329.79	\$0.00	\$6,085.80	
Inspections										
	11/9/2021	2698417	6700 Fm 1960 E Sonic	Backflow Prevention Inspection - Commercial; TEST UNIT AFTER REPAIR/REPLACE.	\$0.00	\$0.00	\$100.00	\$0.00	\$100.00	N
				Inspections Total	\$0.00	\$0.00	\$100.00	\$0.00	\$100.00	
Lab Fees or Laboratory Sampling										
	10/29/2021	2672744	HC132 District Area	Purchase Laboratory Services for Water System Asset;	\$0.00	\$0.00	\$677.60	\$0.00	\$677.60	N
	10/18/2021	2706006	HC132 District Area	Purchase Laboratory Services for Water System Asset;	\$0.00	\$0.00	\$242.86	\$0.00	\$242.86	N
	10/18/2021	2708670	HC132 District Area	Purchase Laboratory Services for Water System Asset;	\$0.00	\$0.00	\$625.54	\$0.00	\$625.54	N
				Lab Fees or Laboratory Sampling Total	\$0.00	\$0.00	\$1,546.00	\$0.00	\$1,546.00	
Maintenance				. 5						
	11/23/2021	2712946	8515 Pines Place Dr	General Repair of a Water System Asset; replace hydrant	\$110.00	\$271.10	\$2.92	\$0.00	\$384.02	N
				Maintenance Total	\$110.00	\$271.10	\$2.92	\$0.00	\$384.02	
Subcontract Services										
	10/22/2021	2688792	8123 17th Green Dr	Purchase Subcontracted Services for Construction; Level and sod	\$0.00	\$0.00	\$721.60	\$0.00	\$721.60	N
	11/12/2021	2688793	20208 Atascocita Shores Dr	Purchase Subcontracted Services for Construction; Level and sod	\$0.00	\$0.00	\$220.00	\$0.00	\$220.00	N
	10/22/2021	2707174	19911 Sweetgum Forest Dr	Purchase Subcontracted Services for Construction; Level and sod	\$0.00	\$0.00	\$1,232.00	\$0.00	\$1,232.00	N
				Subcontract Services Total	\$0.00	\$0.00	\$2,173.60	\$0.00	\$2,173.60	
Taps & Inspections										
	11/9/2021	2698412	6700 Fm 1960 E Sonic	Backflow Prevention Repairs - Commercial; REPAIR UNTI THAT HAS NOT BEEN REPAIRED BY CUSTOMER LETTER MAILED 07/13 - FEBCO 765 1" - SERIAL H693884 - FAILED DUE TO BROKEN BOBBIT AND HYDRANT NEEDS TO BE ON OUT FLOW	\$48.00	\$319.08	\$128.49		\$495.57	N
				Taps & Inspections Total	\$48.00	\$319.08	\$128.49	\$0.00	\$495.57	
				MW Total	\$9,139.25	\$14,479.19	\$7,019.90	\$0.00	\$30,638.34	
Maintenance, Water										
WP1										
Chemicals										
	9/23/2021	2647244	8502 Rebawood Dr	Purchase Chemicals for Water Plant;	\$0.00	\$0.00	\$1,830.62	\$0.00	\$1,830.62	N

12 Dec 2021 07:32:05PM CST

12 Dec 2021 07:32:05PM CST

Go Green! Think before you print.

DISTRICT: HARRIS COUNTY MUD 132

INVOICE NO. 1135050 - DETAIL

Work Type / Sub Category	Date Complete	WO Number	Address	Task Details	Equipment Costs	Labor Costs	Materials/Other Service Costs	Sales Tax Total	Total Costs	B/C
	10/29/2021	2672554	8502 Rebawood Dr	Purchase Chemicals for Water Plant;	\$0.00	\$0.00	\$1,449.64		\$1,449.64	N
				Chemicals Total	\$0.00	\$0.00	\$3,280.26	\$0.00	\$3,280.26	
General Maintenance & Repairs										
	11/2/2021	2699541	8502 Rebawood Dr	Cleaning at a Water Plant; General plant cleaning	\$12.00	\$49.65	\$0.00	\$0.00	\$61.65	N
	11/2/2021	2699574	8502 Rebawood Dr	Investigate a Problem at a Water Plant; Booster pump leak	\$12.00	\$49.65	\$0.00	\$0.00	\$61.65	N
	11/10/2021	2706426	8502 Rebawood Dr	Winterize a Water Plant; Winterizing plant	\$40.00	\$173.78	\$46.46	\$0.00	\$260.24	N
	11/10/2021	2706468	8502 Rebawood Dr	Investigate a Problem at a Water Plant; Air compressor failure	\$8.00	\$33.10	\$0.00	\$0.00	\$41.10	N
	11/11/2021	2708235	8502 Rebawood Dr	Investigate a Problem at a Water Plant; Autodialer call out power failure	\$8.00	\$33.10	\$0.00	\$0.00	\$41.10	N
	11/16/2021	2712363	8502 Rebawood Dr	Investigate a Problem at a Water Plant; Broken site glass	\$12.00	\$49.65	\$0.00	\$0.00	\$61.65	N
	11/17/2021	2713415	8502 Rebawood Dr	Investigate a Problem at a Water Plant; Autodialer failure	\$12.00	\$49.65	\$0.00	\$0.00	\$61.65	N
	11/22/2021	2717063	8502 Rebawood Dr	Meet and/or Assist Consultants or Contractors at a Water Plant; meet contractor	\$16.00	\$66.20	\$0.00	\$0.00	\$82.20	N
	11/22/2021	2717074	8502 Rebawood Dr	General Repairs of an Asset at a Water Plant; fill hydro tank for samples	\$32.00	\$140.68	\$0.00	\$0.00	\$172.68	N
	11/28/2021	2720202	8502 Rebawood Dr	Investigate a Problem at a Water Plant; Autodialer call out low gst	\$52.00	\$322.74	\$0.00	\$0.00	\$374.74	N
	11/29/2021	2721871	8502 Rebawood Dr	Investigate a Problem at a Water Plant; Autodialer call out gst low	\$40.00	\$206.88	\$0.00	\$0.00	\$246.88	N
				General Maintenance & Repairs Total	\$244.00	\$1,175.08	\$46.46	\$0.00	\$1,465.55	
Maintenance		Ī								
	11/4/2021	2474506	8502 Rebawood Dr	General Repair of a Water System Asset; Low coolant temp alarm on generator	\$224.00	\$1,063.99	\$630.12	\$0.00	\$1,918.11	N
	11/5/2021	2701841	8502 Rebawood Dr	General Repair of a Water Plant Asset; repack bp4	\$137.50	\$373.72	\$0.00	\$0.00	\$511.22	N
	11/9/2021	2702226	8502 Rebawood Dr	Cellular Communications Monthly Service Fee; Sched#: 4676 SchedType: ELEC DateSched: 11/01/21	\$0.00	\$0.00	\$375.00	\$0.00	\$375.00	N
	11/17/2021	2712956	8502 Rebawood Dr	General Repair of a Water Plant Asset; Repair broken site glass on h p t 2	\$165.00	\$406.64	\$16.70	\$0.00	\$588.34	N
	11/23/2021	2717909	8502 Rebawood Dr	General Repair of a Water Plant Asset; Reinstall manway on h p t	\$165.00	\$406.64	\$54.16	\$0.00	\$625.80	N
				Maintenance Total	\$691.50	\$2,251.00	\$1,075.98	\$0.00	\$4,018.48	
Predictive Maintenance										

12 Dec 2021 07:32:05PM CST

Go Green! Think before you print.

DISTRICT: HARRIS COUNTY MUD 132

INVOICE NO. 1135050 - DETAIL

Work Type / Sub Category	Date Complete	WO Number	Address	Task Details	Equipment Costs	Labor Costs	Materials/Other Service Costs	Sales Tax Total	Total Costs	B/C
Category	11/29/2021	2695816	8502 Rebawood Dr	One Month Generator Load Test PM (Mechanical) must verify work type; Sched#: 7311 SchedType: ELEC DateSched: 11/01/21	\$64.00	\$150.97	\$2.09	\$0.00	\$217.06	N
				Predictive Maintenance Total	\$64.00	\$150.97	\$2.09	\$0.00	\$217.06	
Preventative Maintenance										
Mairiteriance	11/29/2021	2695806	8502	Three Month Communication &	\$64.00	\$150.97	\$13.36	\$0.00	\$228.33	N
	11/20/2021	200000	Rebawood Dr	Alarm System PM (Electrical); Sched#: 1397 SchedType: ELEC DateSched: 11/01/21	ψο 1.00	ψ100.07	ψ10.00	ψ0.00	Ψ220.00	
				Preventative Maintenance Total	\$64.00	\$150.97	\$13.36	\$0.00	\$228.33	
				WP1 Total	\$1,063.50	\$3,728.02	\$4,418.15	\$0.00	\$9,209.66	
WP2										
Chemicals										
	10/27/2021	2672547	19441 W Lake Houston Pkwy	Purchase Chemicals for Water Plant;	\$0.00	\$0.00	\$2,186.47	\$0.00	\$2,186.47	N
				Chemicals Total	\$0.00	\$0.00	\$2,186.47	\$0.00	\$2,186.47	
General Maintenance & Repairs										
	11/2/2021	2699117	19441 W Lake Houston Pkwy	Meet and/or Assist Consultants or Contractors at a Water Plant; Meet contractor	\$52.00	\$281.36	\$0.00	\$0.00	\$333.36	N
	11/4/2021	2702036	19441 W Lake Houston Pkwy	Meet and/or Assist Consultants or Contractors at a Water Plant; Meet contractor	\$16.00	\$66.20	\$0.00	\$0.00	\$82.20	N
	11/7/2021	2704104	19441 W Lake Houston Pkwy	Investigate a Problem at a Water Plant; Autodialer call out	\$20.00	\$124.13	\$0.00	\$0.00	\$144.13	N
	11/8/2021	2705046	19441 W Lake Houston Pkwy	General Repairs of an Asset at a Water Plant; Isolate gst for draining	\$32.00	\$132.40	\$0.00	\$0.00	\$164.40	N
	11/10/2021	2706897	19441 W Lake Houston Pkwy	General Repairs of an Asset at a Water Plant; Lower and drain gst	\$36.00	\$223.43	\$0.00	\$0.00	\$259.43	N
	11/12/2021	2708241	19441 W Lake Houston Pkwy	General Repairs of an Asset at a Water Plant; Drain gst	\$52.00	\$281.36	\$0.00	\$0.00	\$333.36	N
	11/11/2021	2708275	19441 W Lake Houston Pkwy	Winterize a Water Plant; winterize plant	\$8.00	\$49.65	\$23.86	\$0.00	\$81.51	N
	11/18/2021	2714542	19441 W Lake Houston Pkwy	Meet and/or Assist Consultants or Contractors at a Water Plant; meet contractor	\$16.00	\$66.20	\$0.00	\$0.00	\$82.20	N
	11/18/2021	2714554	19441 W Lake Houston Pkwy	General Repairs of an Asset at a Water Plant; manually operate air compressor	\$36.00	\$148.95	\$0.00	\$0.00	\$184.95	N
	11/20/2021	2715928	19441 W Lake Houston Pkwy	Investigate a Problem at a Water Plant; low plant runtime	\$16.00	\$99.30	\$0.00	\$0.00	\$115.30	N
	11/21/2021	2716274	19441 W Lake Houston Pkwy	Investigate a Problem at a Water Plant; excessive plant run time	\$20.00	\$124.13	\$0.00	\$0.00	\$144.13	N
	11/29/2021	2721814	19441 W Lake Houston Pkwy	Investigate a Problem at a Water Plant; Autodialer call out	\$40.00	\$190.33	\$0.00	\$0.00	\$230.33	N
				General Maintenance & Repairs	\$344.00	\$1,787.44	\$23.86	\$0.00	\$2,155.30	

INFRAMARK, LLC 12 Dec 2021 07:32:05PM CST

DISTRICT: HARRIS COUNTY MUD 132

INVOICE NO. 1135050 - DETAIL

INVOICE DATE: 12/7/2021

Work Type / Sub Category	Date Complete	WO Number	Address	Task Details	Equipment Costs	Labor Costs	Materials/Other Service Costs	Sales Tax Total	Total Costs	B/C
Maintenance										
	11/12/2021	2708252	19441 W Lake Houston Pkwy	General Repair of a Water Plant Asset; Remove manway from g s t 2	\$220.00	\$542.19	\$17.96	\$0.00	\$780.15	N
				Maintenance Total	\$220.00	\$542.19	\$17.96	\$0.00	\$780.15	
Predictive Maintenance										
	11/29/2021	2695817	19441 W Lake Houston Pkwy	One Month Generator Load Test PM (Mechanical) must verify work type; Sched#: 7312 SchedType: ELEC DateSched: 11/01/21	\$48.00	\$113.23	\$2.09	\$0.00	\$163.32	N
				Predictive Maintenance Total	\$48.00	\$113.23	\$2.09	\$0.00	\$163.32	
				WP2 Total	\$612.00	\$2,442.86	\$2,230.38	\$0.00	\$5,285.24	
				WP Total	\$1,675.50	\$6,170.88	\$6,648.52	\$0.00	\$14,494.90	
				Invoice Total	\$15,684.35	\$26,176.44	\$21,906.63	\$0.00	\$63,767.42	

INFRAMARK, LLC

DISTRICT: HARRIS COUNTY MUD 132

12 Dec 2021 07:32:05PM CST

Go Green! Think before you print.

INVOICE DATE: 12/7/2021

INVOICE NO. 1135049 - DETAIL

Work Type / Sub Category	Date Complete	WO Number	Address	Task Details	Equipment Costs	Labor Costs	Materials/Other Service Costs	Sales Tax Total	Total Costs	B/C
Maintenance, Lift					000.0					
LS1										
General Maintenance & Repairs										
·	11/24/2021	2719084	8411 Fm 1960 Rd E	Meet and/or Assist Consultants or Contractors at a Lift Station; MEET CONTRACTOR	\$116.00	\$686.85	\$0.00	\$0.00	\$802.85	N
				General Maintenance & Repairs Total	\$116.00	\$686.85	\$0.00	\$0.00	\$802.85	
				LS1 Total	\$116.00	\$686.85	\$0.00	\$0.00	\$802.85	
				LS Total	\$116.00	\$686.85	\$0.00	\$0.00	\$802.85	
Maintenance, Water										
Construction Maintenance										
	10/18/2021	2679853	7927 Fm 1960 E	Repair, Replace, Adjust, Recondition a Water System Asset; Make new 2" tap, set new meter and tie back into the house line	\$1,591.25	\$2,520.13	\$1,058.56	\$0.00	\$5,169.94	N
	11/17/2021	2712256	7625 Fm 1960 E	Repair, Replace, Adjust, Recondition a Water System Asset; Sun Auto service - Reconnect meter to costumer line	\$1,005.00	\$1,826.23	\$600.64	\$0.00	\$3,431.87	N
				Construction Maintenance Total	\$2,596.25	\$4,346.35	\$1,659.21	\$0.00	\$8,601.81	
General Maintenance & Repairs										
	11/17/2021	2712529	HC132 District Area	Meet and/or Assist Consultants or Contractors at a Water System; Met with contractor to do tie in	\$404.00	\$1,985.74	\$1.49	\$0.00	\$2,391.23	N
	11/19/2021	2715056	HC132 District Area	Meet and/or Assist Consultants or Contractors at a Water System; Met with contractor	\$240.00	\$1,298.59	\$0.00	\$0.00	\$1,538.59	N

INFRAMARK, LLC

DISTRICT: HARRIS COUNTY MUD 132

12 Dec 2021 07:32:05PM CST

Go Green! Think before you print.

INVOICE NO. 1135049 - DETAIL

Work Type / Sub	Date	WO	Address	Task Details	Equipment	Labor	Materials/Other	Sales Tax	Total Costs	B/C
Category	Complete	Number			Costs	Costs	Service Costs	Total		
				General Maintenance & Repairs	\$644.00	\$3,284.33	\$1.49	\$0.00	\$3,929.82	
				Total						
Subcontract Services										
	11/1/2021	2681505		Purchase Subcontracted Services for Construction; SCOTTISH INN- TX HOT TAPS- DIVERT FIRE LINE AND MOVE VALVE AND DOM/IRRIG METER OUT OF	\$0.00	\$0.00	\$21,626.18	\$0.00	\$21,626.18	N
				Subcontract Services Total	\$0.00	\$0.00	\$21,626.18	\$0.00	\$21,626.18	
				MW Total	\$3,240.25	\$7,630.68	\$23,286.87	\$0.00	\$34,157.80	
				Invoice Total	\$3,356.25	\$8,317.53	\$23,286.87	\$0.00	\$34,960.65	

HC 132 Pymts for 1/1/21 - 1/31/21

225	CC ACH	CC Instapay	IVR - CC		Instapay - Eck	Bank ACH	IVR - Eck	Uscan	Ureceivables	Wal
	132	33	49	82	4	442	52	388	388	
					HC 132 Pymts f	OF 2/1/21 - 2/28/21	Total Pa	yments	1800	
Web - CC	CC ACH	CC Instapay	IVR - CC	Web - Eck	Instapay - Eck	Bank ACH	IVR - Eck	Uscan	Ureceivables	Wal
211	140	33	44	93	4	444	53	365	367	- (
					HC 132 Pymts f	or 3/1/21 - 3/31/21	Total Pa	yments	1760	
Web - CC		CC Instapay	IVR - CC		Instapay - Eck	Bank ACH	IVR - Eck	Uscan	Ureceivables	Wal
237	139	28	35	92	11	444	48	421	380	
					HC 132 Pymts fo	or 4/1/21 - 4/30/21	Total Pa	yments	1843	
Web - CC		CC Instapay	IVR - CC		Instapay - Eck	Bank ACH	IVR - Eck	Uscan	Ureceivables	Wal
217	138	30	36	87	4	449	47	396	373	- (
					HC 132 Pymts f	or 5/1/21 - 5/31/21	Total Pa	yments	1783	
Web - CC	CC ACH	CC Instapay	IVR - CC	Web - Eck	Instapay - Eck	Bank ACH	IVR - Eck	Uscan	Ureceivables	Wal
226	140	34	39	89	8	456	55	377	371	
						or 6/1/21 - 6/30/21			1804	
Web - CC 235	149	CC Instapay 30	IVR - CC 46	Web - Eck 85	Instapay - Eck 7	Bank ACH 450	IVR - Eck 50	Uscan 381	Ureceivables 353	Wal
				HC 1	32 Pymts for 7/1,	/21 - 7/31/21	Total Pa	yments	1791	
Web - CC		CC Instapay	IVR - CC			Bank ACH	IVR - Eck	Uscan	Ureceivables	
232 159 31 41 89 6 453 49 396 365										
				HC 13	32 Pymts for 8/1	/21 - 8/31/21	Total Pa	yments	1821	
Wah - CC	CC ACH	C Instana	IVP - CC							
Web - CC 226	CC ACH	CC Instapay	IVR - CC		Instapay - Eck	Bank ACH 460	Total Pa	Uscan 393	1821 Ureceivables 367	
				Web - Eck 85	Instapay - Eck	Bank ACH 460	IVR - Eck	Uscan 393	Ureceivables	
226	155	28	43	Web - Eck 85 HC 13	Instapay - Eck 10 2 Pymts for 9/1	Bank ACH 460 /21 - 9/30/21	IVR - Eck 50 Total Pa	Uscan 393 yments	Ureceivables 367 1817	
226 Web - CC				Web - Eck 85 HC 13	Instapay - Eck	Bank ACH 460	IVR - Eck	Uscan 393	Ureceivables 367	
226	155	28	43 IVR - CC	Web - Eck 85 HC 13	Instapay - Eck 10 2 Pymts for 9/1/ Instapay - Eck	Bank ACH 460 (21 - 9/30/21 Bank ACH 462	IVR - Eck 50 Total Pa	Uscan 393 yments Uscan 374	Ureceivables 367 1817 Ureceivables	
226 Web - CC 246	155 CC ACH 163	C Instapay	43 IVR - CC 47	Web - Eck 85 HC 13	Instapay - Eck 10 12 Pymts for 9/1/ Instapay - Eck 8 2 Pymts for 10/1/	Bank ACH 460 (21 - 9/30/21 Bank ACH 462 (21 - 10/31/21	IVR - Eck 50 Total Pa IVR - Eck 49 Total Pa	Uscan 393 yments Uscan 374 yments	Ureceivables 367 1817 Ureceivables 358 1854	
226 Web - CC 246	155 CC ACH 163	28	43 IVR - CC	Web - Eck 85 HC 13	10 10 12 Pymts for 9/1/ Instapay - Eck 8	Bank ACH 460 (21 - 9/30/21 Bank ACH 462	IVR - Eck 50 Total Pa IVR - Eck 49	Uscan 393 yments Uscan 374	Ureceivables 367 1817 Ureceivables 358	
226 Web - CC 246 Web - CC	155 CC ACH 163	C Instapay	43 IVR - CC 47	Web - Eck 85	Instapay - Eck 10 12 Pymts for 9/1/ Instapay - Eck 8 2 Pymts for 10/1/ Instapay - Eck	Bank ACH 460 221 - 9/30/21 Bank ACH 462 221 - 10/31/21 Bank ACH 457	IVR - Eck 50 Total Pa IVR - Eck 49 Total Pa	Uscan 393 yments Uscan 374 yments Uscan 373	Ureceivables 367 1817 Ureceivables 358 1854 Ureceivables	
226 Web - CC 246 Web - CC	155 CC ACH 163	C Instapay	43 IVR - CC 47	Web - Eck 85	Instapay - Eck 20 22 Pymts for 9/1/ Instapay - Eck 8 2 Pymts for 10/1/ Instapay - Eck 7	Bank ACH 460 221 - 9/30/21 Bank ACH 462 221 - 10/31/21 Bank ACH 457	IVR - Eck 50	Uscan 393 yments Uscan 374 yments Uscan 373	Ureceivables 367 1817 Ureceivables 358 1854 Ureceivables 358	
226 Web - CC 246 Web - CC 226	155 CC ACH 163 CC ACH 156	28 C Instapa, 48 C Instapa, 24	1VR - CC 47 1VR - CC 41	Web - Eck 85	Instapay - Eck 10 2 Pymts for 9/1/ Instapay - Eck 8 2 Pymts for 10/1/ Instapay - Eck 7	Bank ACH 460 221 - 9/30/21 Bank ACH 462 221 - 10/31/21 Bank ACH 457	IVR - Eck 50 Total Pa IVR - Eck 49 Total Pa IVR - Eck 62 Total Pa	Uscan 393 yments Uscan 374 yments Uscan 373 yments	Ureceivables 367	

IVR - CC = Customer made a credit card payment by phone

Web - Eck = Customer made a payment by check online

Instapay Eck Customer used the scan code on bill to make a payment with check

Bank ACH = Customer set up for recurring draft with their bank account

IVR - Eck = Customer made a payment by check by phone

Uscan = Customer mailed in payment to PO Box on remit stub

Ureceivables Customer has set up payment through their bank and it is a wire transfer

Walk-in = Customer came in to one of our payment offices and made payment with check, cashiers check or money order

HC132 - InfraSMART (Scheduled Maintenance Asset Reliability Tracker)

Sched#	District	Asset ID	Asset Description	Asset Address	Activity Code	Activity Description	Interval	Last Comp	Next Sched
	HC132	HC132-LS1	Harris County MUD # 132 - Lift Station # 1			Cellular Communications Monthly Service Fee	1-M	12/3/2021	1/1/2022
	HC132	HC132-LS1	Harris County MUD # 132 - Lift Station # 1	8411 Fm 1960 Rd E			1-M	12/8/2021	1/1/2022
	HC132	HC132-LS1	Harris County MUD # 132 - Lift Station # 1	Rd E		Lift Station Cleanup	1-M	10/20/2021	1/1/2022
	HC132	HC132-LS2	Harris County MUD # 132 - Lift Station # 2	Pt		One Month Generator Load Test PM (Mechanical) must verify	1-M	12/8/2021	1/1/2022
	HC132	HC132-LS3	Harris County MUD # 132 - Lift Station # 3	Point Dr	PM1MGENLD	One Month Generator Load Test PM (Mechanical) must verify	1-M	12/8/2021	1/1/2022
	HC132	HC132-WP1	Harris County MUD # 132 - Water Plant # 1	8502 Rebawood Dr		Load Test PM (Mechanical) must verify	1-M	12/8/2021	1/1/2022
	HC132	HC132-WP1	Harris County MUD # 132 - Water Plant # 1	8502 Rebawood Dr	MTXCCCOM	Cellular Communications Monthly Service Fee	1-M	12/3/2021	1/1/2022
	HC132	HC132-WP2	Harris County MUD # 132 - Water Plant # 2	19441 W Lake Houston Pkwy		One Month Generator Load Test PM (Mechanical) must verify	1-M	12/8/2021	1/1/2022
	HC132	HC132-WP1- GST1	HC132-WP1-GST1 is Ground Storage Tank #1 (GST1) for Water Treatment Plant #1 (WP1) in Harris County MUD # 132 (HC132).	8502 Rebawood Dr	P	1Y Water Storage Unit Inspection	12-M		1/26/2022
<u>7959</u>	HC132	HC132-WP1- GST2	HC132-WP1-GST2 is Ground Storage Tank # 2 (GST2) for Water Treatment Plant # 1 (WP1) in Harris County MUD # 132 (HC132).	8502 Rebawood Dr	ENV1YWSIN P	1Y Water Storage Unit Inspection	12-M		1/26/2022
<u>7960</u>	HC132	HC132-WP1- HPT1	HC132-WP1-HPT1 is Hydro- pneumatic Pressure Tank # 1 (HPT1) for Water Treatment Plant # 1 (WP1) in Harris County MUD # 132 (HC132).	8502 Rebawood Dr	ENV1YWSIN P	1Y Water Storage Unit Inspection	12-M		1/26/2022
	HC132	HC132-WP1- HPT2	HC132-WP1-HPT2 is Hydro- pneumatic Pressure Tank # 2 (HPT2) for Water Treatment Plant # 1 (WP1) in Harris County MUD # 132 (HC132).	8502 Rebawood Dr	P	1Y Water Storage Unit Inspection	12-M		1/26/2022
7962	HC132	HC132-WP1- HPT3	HC132-WP1-HPT3 is Hydro- pneumatic Pressure Tank # 3 (HPT3) for Water Treatment Plant # 1 (WP1) in Harris County MUD # 132 (HC132).	8502 Rebawood Dr	ENV1YWSIN P	1Y Water Storage Unit Inspection	12-M		1/26/2022

12 Dec 2021 07:29:35PM CST

Sched#	District	Asset ID	Asset Description	Asset Address	Activity Code		Interval	Last Comp	Next Sched
	HC132	HC132-WP2- GST1	HC132-WP2-GST1 is Ground Storage Tank # 1 (GST1) for Water Treatment Plant # 2 (WP2) in Harris County MUD # 132 (HC132).	19441 W Lake Houston Pkwy	ENV1YWSIN P	1Y Water Storage Unit Inspection	12-M		1/26/2022
	HC132	HC132-WP2- HPT1	HC132-WP2-HPT1 is Hydro- pneumatic Pressure Tank # 1 (HPT1) for Water Treatment Plant # 2 (WP2) in Harris County MUD # 132 (HC132).	19441 W Lake Houston Pkwy	P	1Y Water Storage Unit Inspection	12-M		1/26/2022
	HC132	HC132-LS1	Harris County MUD # 132 - Lift Station # 1	8411 Fm 1960 Rd E	PM3MADLR	Three Month Communication & Alarm System PM (Electrical)	3-M	11/29/2021	2/1/2022
	HC132	HC132-LS1	Station # 1	8411 Fm 1960 Rd E	PM1YTRSW	Annual Transfer Switch PM (Electrical) must verify work type	12-M	2/7/2020	2/1/2022
	HC132	HC132-LS1	Harris County MUD # 132 - Lift Station # 1	Rd E	PM6MMCKLV	Six Month Check Valve PM (Mechanical) must verify work type	6-M	8/16/2021	2/1/2022
<u>7478</u>	HC132	HC132-LS1	Harris County MUD # 132 - Lift Station # 1	Rd E	PMLSCLEAN	Lift Station Cleanup	6-M	8/30/2021	2/1/2022
6286	HC132	HC132-LS2	Harris County MUD # 132 - Lift Station # 2	7603 Kings River Pt	PM6MMCKLV	Six Month Check Valve PM (Mechanical) must verify work type	6-M	8/16/2021	2/1/2022
5070	HC132	HC132-LS2	Harris County MUD # 132 - Lift Station # 2	Pt	PM1YTRSW	Annual Transfer Switch PM (Electrical) must verify work type	12-M	3/12/2021	2/1/2022
	HC132	HC132-LS2	Station # 2	7603 Kings River Pt	PM3MADLR	Three Month Communication & Alarm System PM (Electrical)	3-M	11/24/2021	2/1/2022
	HC132	HC132-LS3	Station # 3	21310 Atascocita Point Dr	PM3MADLR	Three Month Communication & Alarm System PM (Electrical)	3-M	11/29/2021	2/1/2022
<u>5071</u>	HC132	HC132-LS3	Harris County MUD # 132 - Lift Station # 3	21310 Atascocita Point Dr	PM1YTRSW	Annual Transfer Switch PM (Electrical) must verify work type	12-M	3/12/2021	2/1/2022
	HC132	HC132-WP1	Harris County MUD # 132 - Water Plant # 1	8502 Rebawood Dr	PM3MADLR	Three Month Communication & Alarm System PM (Electrical)	3-M	11/29/2021	2/1/2022
	HC132	HC132-WP1	Harris County MUD # 132 - Water Plant # 1	8502 Rebawood Dr	PM1YTRSW	Annual Transfer Switch PM (Electrical) must verify work type	12-M	3/12/2021	2/1/2022
1398	HC132	HC132-WP2	Harris County MUD # 132 - Water Plant # 2	19441 W Lake Houston Pkwy	PM3MADLR	Three Month Communication & Alarm System PM (Electrical)	3-M	12/2/2021	2/1/2022

12 Dec 2021 07:29:35PM CST

Sched#	District	Asset ID	Asset Description	Asset Address	Activity Code		Interval	Last Comp	Next Sched
	HC132	HC132-WP2	Harris County MUD # 132 - Water Plant # 2	19441 W Lake Houston Pkwy	PM1YTRSW	Annual Transfer Switch PM (Electrical) must verify work type	12-M	3/12/2021	2/1/2022
	HC132	HC132-LS1	Harris County MUD # 132 - Lift Station # 1	Rd E	L	Annual Generator Electrical Load Test for a Generator	12-M	3/25/2020	3/1/2022
	HC132	HC132-LS1	Harris County MUD # 132 - Lift Station # 1	Rd E		Annual Submersible Pump PM (Mechanical) must verify work type	12-M	4/14/2021	3/1/2022
	HC132	HC132-LS1	Harris County MUD # 132 - Lift Station # 1	Rd E		Six Month Mechanical Lubrication PM (Mechanical)	6-M	5/26/2021	3/1/2022
	HC132	HC132-LS1	Harris County MUD # 132 - Lift Station # 1	Rd E	PM1YMCHL	Annual Mechanical Lubrication PM (Mechanical)	12-M	5/26/2021	3/1/2022
	HC132	HC132-LS2	Harris County MUD # 132 - Lift Station # 2	Pt		Six Month Mechanical Lubrication PM (Mechanical)	6-M	9/10/2021	3/1/2022
	HC132	HC132-LS2	Harris County MUD # 132 - Lift Station # 2	Pt	PM1YMCHL	Annual Mechanical Lubrication PM (Mechanical)	12-M	3/24/2021	3/1/2022
<u>3646</u>	HC132	HC132-LS2	Harris County MUD # 132 - Lift Station # 2	7603 Kings River Pt	PM1YGNLDE L	Annual Generator Electrical Load Test for a Generator	12-M	3/30/2021	3/1/2022
<u>3115</u>	HC132	HC132-LS2	Harris County MUD # 132 - Lift Station # 2	7603 Kings River Pt		Annual Submersible Pump PM (Mechanical) must verify work type	12-M	3/15/2021	3/1/2022
<u>3647</u>	HC132	HC132-LS3	Harris County MUD # 132 - Lift Station # 3	21310 Atascocita Point Dr	PM1YGNLDE L	Annual Generator Electrical Load Test for a Generator	12-M	3/30/2021	3/1/2022
	HC132	HC132-LS3	Harris County MUD # 132 - Lift Station # 3	Point Dr	PM1YMCHL	Annual Mechanical Lubrication PM (Mechanical)	12-M	3/24/2021	3/1/2022
	HC132	HC132-LS3	Harris County MUD # 132 - Lift Station # 3	Point Dr		Annual Submersible Pump PM (Mechanical) must verify work type	12-M	3/15/2021	3/1/2022
	HC132	HC132-LS3	Harris County MUD # 132 - Lift Station # 3	Point Dr	PM6MMECHL	Six Month Mechanical Lubrication PM (Mechanical)	6-M	9/9/2021	3/1/2022
	HC132	HC132-WP1	Harris County MUD # 132 - Water Plant # 1	8502 Rebawood Dr		Six Month Mechanical Lubrication PM (Mechanical)	6-M	9/14/2021	3/1/2022
3638	HC132	HC132-WP1	Harris County MUD # 132 - Water Plant # 1	8502 Rebawood Dr	PM1YMCHL	Annual Mechanical Lubrication PM (Mechanical)	12-M	3/23/2021	3/1/2022

12 Dec 2021 07:29:35PM CST

Sched#	District	Asset ID	Asset Description	Asset Address	Activity Code	Activity Description	Interval	Last Comp	Next Sched
	HC132	HC132-WP1	Harris County MUD # 132 - Water Plant # 1	8502 Rebawood Dr	L	Annual Generator Electrical Load Test for a Generator	12-M	3/29/2021	3/1/2022
	HC132	HC132-WP2	Harris County MUD # 132 - Water Plant # 2	19441 W Lake Houston Pkwy	PM1YGNLDE L	Annual Generator Electrical Load Test for a Generator	12-M	3/26/2021	3/1/2022
	HC132	HC132-WP2	Harris County MUD # 132 - Water Plant # 2	19441 W Lake Houston Pkwy	PM1YMCHL	Annual Mechanical Lubrication PM (Mechanical)	12-M	3/23/2021	3/1/2022
4939	HC132	HC132-WP2	Harris County MUD # 132 - Water Plant # 2	19441 W Lake Houston Pkwy		Six Month Mechanical Lubrication PM (Mechanical)	6-M	9/21/2021	3/1/2022
	HC132	HC132-WP1	Harris County MUD # 132 - Water Plant # 1	8502 Rebawood Dr	PM3MMCHL	Three Month Mechanical Lubrication PM (Mechanical)	3-M	6/24/2021	3/1/2022
	HC132	HC132-WP2	Harris County MUD # 132 - Water Plant # 2	19441 W Lake Houston Pkwy	PM3MMCHL	Three Month Mechanical Lubrication PM (Mechanical)	3-M	6/7/2021	3/1/2022
3101	HC132	HC132-LS1	Harris County MUD # 132 - Lift Station # 1	Rd E	PM1YESCN	Annual Electrical System & MCC PM (Electrical)	12-M	4/15/2021	4/1/2022
3102	HC132	HC132-LS2	Station # 2	7603 Kings River Pt	PM1YESCN	Annual Electrical System & MCC PM (Electrical)	12-M	4/2/2021	4/1/2022
7058	HC132	HC132-LS2	Harris County MUD # 132 - Lift Station # 2	7603 Kings River Pt	PMLSCLEAN	Lift Station Cleanup	6-M	11/2/2021	4/1/2022
3103	HC132	HC132-LS3	Harris County MUD # 132 - Lift Station # 3	21310 Atascocita Point Dr	PM1YESCN	Annual Electrical System & MCC PM (Electrical)	12-M	4/2/2021	4/1/2022
<u>7059</u>	HC132	HC132-LS3	Harris County MUD # 132 - Lift Station # 3	21310 Atascocita Point Dr	PMLSCLEAN	Lift Station Cleanup	6-M	11/2/2021	4/1/2022
<u>3104</u>	HC132	HC132-WP1	Harris County MUD # 132 - Water Plant # 1	8502 Rebawood Dr	PM1YESCN	Annual Electrical System & MCC PM (Electrical)	12-M	4/13/2021	4/1/2022
	HC132	HC132-WP1	Harris County MUD # 132 - Water Plant # 1	8502 Rebawood Dr	PM1YCHMFD	Annual Chemical Feed System PM (Chlorination) must verify	12-M	5/4/2021	4/1/2022
	HC132	HC132-WP2	Harris County MUD # 132 - Water Plant # 2	19441 W Lake Houston Pkwy	PM1YESCN	Annual Electrical System & MCC PM (Electrical)	12-M	4/14/2021	4/1/2022
3292	HC132	HC132-WP2	Harris County MUD # 132 - Water Plant # 2	19441 W Lake Houston Pkwy	PM1YCHMFD	Annual Chemical Feed System PM (Chlorination) must verify	12-M	5/4/2021	4/1/2022

Harris County Municipal Utility District No. 132							
DISPOSITION	NUMBER OF CALLS	PERCENTAGE					
Adjustment Requests	0	0.00%					
Billing Inquiries	17	11.41%					
Call Back no Answer	1	0.67%					
COVID19	0	0.00%					
Current Resident/Pulled Meter	3	2.01%					
Delinquency	25	16.78%					
Escalation	0	0.00%					
General Account Inquiries	29	19.46%					
High Consumption	4	2.68%					
IVR/AVR Payment Inquiries	0	0.00%					
Misapplied Payment	0	0.00%					
Miscellaneous	4	2.68%					
MVI	14	9.40%					
MVI/MVO	4	2.68%					
MVO	13	8.72%					
New Service	11	7.38%					
No Water	2	1.34%					
Outbound call to Area Manager/ Other De	2	1.34%					
Password Reset	0	0.00%					
Payment Plan	0	0.00%					
Policy Dispute	0	0.00%					
Reread	0	0.00%					
Service Outages/Leaks	11	7.38%					
Smart Meter Inquiries	2	1.34%					
Tax Assessor	1	0.67%					
Trash Inquiry	0	0.00%					
Water Quality Concern	6	4.03%					

Sample	PWSID	PWS Name	Sample Site	County	Collection	Collection	Collector	Analysis	System	Sample	Source	Chlorine	Total	E. coli
ID	1 44010	1 WS Name	Sample Site	County	Date	Time	Collector	Time	Type	Туре	Jource	mg/L	Coliform	L. con
11210489	1010616	HC MUD 132	7722 Twelth Fairway	Harris	11/03/21	12:06	RD	18:00	Public	Distribution	Well	2.50	not found	not found
11210490	1010616	HC MUD 132	20327 Sunny Shore	Harris	11/03/21	12:13	RD	18:00	Public	Distribution	Well	1.20	not found	not found
11210491	1010616	HC MUD 132	20335 Atascocita Shores	Harris	11/03/21	12:21	RD	18:00	Public	Distribution	Well	1.77	not found	not found
11210492	1010616	HC MUD 132	8338 Bunker Bend	Harris	11/03/21	12:29	RD	18:00	Public	Distribution	Well	2.40	not found	not found
11210493	1010616	HC MUD 132	8702 Summit Pines	Harris	11/03/21	12:36	RD	18:00	Public	Distribution	Well	2.50	not found	not found
11211847	1010616	HC MUD 132	7722 Twelfth Fairway	Harris	11/12/21	10:23	RD	16:35	Public	Distribution	Well	2.50	not found	not found
11211848	1010616	HC MUD 132	Woods on Fairway 16	Harris	11/12/21	10:30	RD	16:35	Public	Distribution	Well	2.40	not found	not found
11211849	1010616	HC MUD 132	8602 Pine Shores	Harris	11/12/21	10:38	RD	16:35	Public	Distribution	Well	2.30	not found	not found
11211850	1010616	HC MUD 132	8702 Summit Pines	Harris	11/12/21	10:45	RD	16:35	Public	Distribution	Well	2.40	not found	not found
11211859	1010616	HC MUD 132	7068 FM 1960 24 Fitness	Harris	11/12/21	11:53	RD	16:35	Public	Distribution	Well	2.60	not found	not found



ENGINEER'S REPORT

Date: December 16, 2021

To: Harris County MUD No. 132 Board of Directors

From: Nicholas N. Bailey, P.E.

BGE, Inc.

9. Approve Engineer's Report:

a. Annual Tank Evaluations: Update

Tank	Next	Age/Last	Comments
	Evaluation	Recoat	
WP2 welded GST	N/A	2011/2021	2021: Full rehab currently underway.
WP1 HPT1	July-22	1997/2018	2021: Exterior and interior. Good overall condition.
WP1 HPT3	July-22	2010/2018	2021: Exterior and interior. Good overall condition.
WP1 bolted GST	July-22	1996/2018	2021: Exterior and interior. Fair overall condition.
WP2 HPT1	Oct-21	2014/2014	2020: Exterior and interior. Fair overall condition. No corrective action recommended at this time.
WP1 HPT2	N/A	1998/2021	2021: Full rehab currently underway.
WP2 bolted GST	Sep-21	1994/Unknown	2020: Overall fair exterior condition with mild corrosion present. Exterior inspection only.
WP1 welded GST	Sep-21	2010/2010	2020: Exterior only. Fair overall condition.
WP2 HPT2	May-22	2019	2021: Exterior and interior: Good overall condition.

We performed additional tank inspections this fall and are preparing the evaluation reports.

b. Capital Improvement Projects:

Engineer's Report Harris County MUD No. 132 December 16, 2021 Page 2 of 5

i. Waterline Replacement, Phase 2: ACTION ITEM

The contractor, Android Construction Services, LLC, continues waterline installation on the project. We are presenting and recommending payment of Pay Estimate No. 8 in the amount of \$57,543.78 to Android Construction Services, LLC, as well as payment of an invoice in the amount of \$859.25 to Ninyo & Moore for construction materials testing services (copies attached). We are also presenting and recommending approval of Change Order No. 3 in the amount of \$20,355.65 for material changes and cost increases for the remaining 6" PVC pipe and additional project materials. A project schedule provided by the contractor, with updates as of the end of November, is also attached for your review.

The scope of Phase 2 includes replacement of the waterlines in the Pinehurst of Atascocita Sect 2, Atascocita Villas Sect 1, Club Point at Pinehurst of Atascocita Sect 3, and Atascocita Shores Section 2 platted subdivision sections.

ii. Waterline Replacement, Phase 3: Update

We have final approval now from Harris County on the construction plans, and we are addressing additional comments from City of Houston. The scope of Phase 3 includes Pinehurst of Atascocita Section 1, Pinehurst of Atascocita Section 9, and Golf Villas of Atascocita (Pinehurst of Atascocita Section 3, Reserve A).

iii. Rehabilitation of Lift Station Nos. 2 and 3: Update

The contractor, T. Gray Utility & Rehab, has completed work at Lift Station No. 3 and has now received the remaining materials for Lift Station No. 2. They expect to remobilize in early January to complete the project, with estimated completion in early February. We do not have a pay estimate to present at today's meeting.

iv. Rehabilitation of Water Plant Facilities: ACTION ITEM

The contractor, D&M Tank, LLC, continues work on the project. We are presenting and recommending payment of Pay Estimate No. 2 in the amount of \$53,505.00 to D&M Tank, LLC (copy attached).

The scope of the project includes rehabilitation of the Welded Ground Storage Tank (GST) at Water Plant No. 2 (WP2) and the Hydropneumatic Tank No. 2 (HPT2) at Water Plant No. 1 (WP1).

Engineer's Report Harris County MUD No. 132 December 16, 2021 Page 3 of 5

v. Lift Station No. 1 Driveway: Update

As discussed at last month's meeting, TxDOT has set temporary pavement along FM1960 in front of the lift station at a location and elevation that makes the driveway into the facility very steep. This hinders the ability of Inframark and its contractors to access the facility and often requires them to shut down a lane of traffic on FM1960 when entering and exiting.

I have discussed the situation with reps for TxDOT, and they say that the permanent pavement elevation will actually be lower than the original elevations. However, this permanent pavement work on the north side of FM1960 likely won't occur until the end of next year. We have also determined that HCMUD132 owns a strip of property to the east of the existing lift station fence. We've put together the attached exhibit showing possible site pavement improvements, including installation of a new driveway to the east of the existing one. Inframark has indicated that they'd like to see access improvements to the facility.

vi. Kings River Road Drainage: Update

We have now submitted construction plans to Harris County for review. The project scope consists of lowering of the roadside ditch on the south side of Kings River Road, which will help facilitate drainage in the areas behind the houses on the east side of Kings Crown Ct. The construction plans will need to be approved and permitted through Harris County, as the proposed work will be located within the county road ROW.

vii. Point Holes 8 and 9 Drainage Improvements: ACTION ITEM

We opened bids for this project on Tuesday, December 14, and six bids were received. The lowest bid was submitted by Compact TX Contracting, Inc. in the amount of \$69,928.00. Attached is the bid tab with Recommendation of Award letter.

The project as currently designed involves drainage improvements with swales (no pipe) across Point Holes 8 and 9, which will help take flow out of the Sunny Shores drainage system. An Access Easement and Construction Agreement with the golf course has now been fully executed. It is the intention to have the work start in January.

Engineer's Report Harris County MUD No. 132 December 16, 2021 Page 4 of 5

Additional Drainage Areas: Update

Below is our list of areas of potential drainage improvements:

1. Drainage Channel Outfall to Atascocita Shores – We remain concerned about the area of the drainage channel between the bulkhead/weir and the outfall at Atascocita Shores Drive, especially in light of the recent fill that has been placed on the adjacent parcel to its south. There are a number of areas where a significant amount of dirt and silt have built up, which impedes the drainage capabilities of the channel and reduces the amount of storage capacity in the channel during large rainfall events. I will keep an eye out for partnership programs with Harris County. Under the redistricting plan, HCMUD132 and the Atascocita area will now be under Precinct 3.

c. AWIA 2018 Requirements: ACTION ITEM

We have revised some sections of the Emergency Response Plan (ERP) in response to feedback received by the board at last month's meeting. Attached is the revised ERP, which we prepared in accordance with the AWIA 2018 requirements. We are requesting that the board approve the ERP and authorize us to certify completion to the EPA. The deadline for such certification is December 31, 2021.

d. Sunoco Pipeline – Proposed Temporary Workspace: ACTION ITEM

A representative from Sunoco Pipeline reached out regarding obtaining a temporary work space easement across the front driveway property of Water Plant No. 1, adjacent to West Lake Houston Parkway. Attached is an exhibit and draft easement document provided by the pipeline company. They have offered compensation in the amount of \$44,498.00 for granting of the temporary easement.

e. Atascocita Joint Operations Board: Update

The board meets next Tuesday. They will soon be bidding the WWTP rehabilitation work.

- f. Development Plan Reviews: No Update
- g. Review and Authorize Capacity Commitments: No Update

Engineer's Report Harris County MUD No. 132 December 16, 2021 Page 5 of 5

ACTION ITEMS:

- 1. Approve Pay Estimate No. 8 to Android Construction Services, LLC for the Waterline Replacement, Phase 2.
- 2. Approve Change Order No. 3 with Android Construction Services, LLC for the Waterline Replacement, Phase 2.
- 3. Approve Invoice to Ninyo & Moore for construction materials testing services for the Waterline Replacement, Phase 2.
- 4. Approve Pay Estimate No. 2 to D&M Tank, LLC for the Water Plant 1 and 2 Rehabilitation.
- 5. Review bid results for Point Holes 8 and 9 Drainage Improvements and consider awarding the contract to Compact TX Contracting, Inc.
- 6. Approve Emergency Response Plan and authorize certification of completion to EPA.
- 7. Consider granting temporary work space easement to Sunoco Pipeline.



December 6, 2021

Harris County MUD No. 132 c/o Myrtle Cruz Inc 3401 Louisiana Street, Suite 400 Houston, Texas 77002

Attention: Karrie Kay

Re: Pay Estimate No. 8
Harris County MUD 132
Waterline Replacement Phase 2
BGE Job No. 7587-00

Dear Ms. Kay:

Enclosed herewith is Pay Estimate No. 8 from Android Construction Services, LLC for work performed on the referenced project for the period indicated. I have reviewed the quantities completed and submitted for payment, and recommend that this estimate be processed for payment. The enclosed estimate is for your further handling and processing.

Should you have any questions regarding this pay estimate, please contact me at 281-558-8700.

Sincerely,

Gary L. Goessler, PE Project Manager, Construction Management TBPE Registration No. F-1046

cc: Joe Gordin – Android Construction Services, LLC
Kathleen Ellison – Norton Rose Fulbright US LLP
Jane Maher – Norton Rose Fulbright US LLP
Nick Bailey, PE – BGE
Kyle Adams, PE – BGE

Waterline Replacement Phase 2

Contractor: Android Construction Services, LLC

Angleton, Texas 77515 16195 S Hwy 288

Harris County MUD No. 132	c/o Myrte Cruz Inc	3401 Louisiana Street, Suite 400	Houston, Texas 77002	
Owner:				

3401 Louisiana Street, Suite 400 Houston, Texas 77002	Street, 77002	Suite 400	Angleton, Texas 7
Attention:	Wer	Wendi Devita	Attention: J
Pay Estimate No.	80		BGE Job No. 7
Original Contract Amount:	69	1,875,397.00	Estimate Period:
Change Orders:	₩	28,635.00	Contract Date:
Current Contract Amount:	€9-	1,904,032.00	Notice to Proceed:
Completed to Date:	69	1,303,405.00	Contract Time:
Retainage 10%	69	130,340.50	Time Charged:
Balance:	€9	1,173,064.50	Requested Time Extensions: Approved Extensions:
Less Previous Payments:	69	(1,212,350.74)	Time Remaining:
Materials on Hand from PE1 Materials on Hand from PE5 Less Materials on Hand:	69 69 69	329,824.00 188,367.44 (421,361.42)	

32 Calendar Days 0 Calendar Days

-23 Calendar Days

210 Calendar Days 233 Calendar Days

11/01/21 - 11/30/21

Joe Gordin

7587-00

March 29, 2021

April 12, 2021

Recommended for Approval:

57,543.78

69

Current Payment Due:

Gary L. Goessler, PE Project Manager, Construction Management TBPE Registration No. F-1046



INVOICE

Mr. Nick Bailey BGE, INC. 1450 Lake Robbins Drive, Suite 310 The Woodlands, TX 77380

December 1, 2021

Project No:

700806006

Invoice No:

255744

Construction Materials Testing and Observation Services Harris County MUD No. 132 Waterline Replacement Phase 2 Pine Echo Drive Humble, Texas

Invoice for materials testing services for the referenced project through October 29, 2021. Services included: field services, laboratory testing, report preparation and project management.

Tax ID No. 33-0269828

Professional Services

01	Field Services				
		Hours	Rate	Amount	
Cordova, Marco	10/20/2021	4.00	60.00	240.00	
Totals		4.00		240.00	
Total Lab	oor				240.00
04	Data Processing				
		Hours	Rate	Amount	
Processor					
looper, Tiffany	10/25/2021	.25	45.00	11.25	
Totals		.25		11.25	
Total Lab	oor				11.25
11	Project Coordination				
		Hours	Rate	Amount	
Operations Manager	•				
(eys, Joe	8/23/2021	₋ 25	90.00	22.50	
Keys, Joe	8/26/2021	.25	90.00	22.50	
Ceys, Joe	10/19/2021	.50	90.00	45.00	
Ceys, Joe	10/20/2021	.50	90.00	45.00	
Ceys, Joe	10/27/2021	50	90.00	45.00	
	Processor Hooper, Tiffany Total Lak	Processor Hooper, Tiffany 11 Project Coordination Operations Manager Keys, Joe Keys,	Hours Inician Cordova, Marco 10/20/2021 4.00 Totals 4.00 Total Labor O4 Data Processing Hours Processor Hooper, Tiffany 10/25/2021 .25 Totals .25 Total Labor 11 Project Coordination Hours Operations Manager Keys, Joe 8/23/2021 .25 Keys, Joe 8/26/2021 .25 Keys, Joe 10/19/2021 .50 Keys, Joe 10/20/2021 .50 Keys, Joe 10/20/2021 .50	Hours Rate Inician Cordova, Marco 10/20/2021 4.00 60.00 Totals 4.00 Total Labor 04 Data Processing Hours Rate Processor Hooper, Tiffany 10/25/2021 .25 45.00 Total Labor 11 Project Coordination Hours Rate Operations Manager Keys, Joe 8/23/2021 .25 90.00 Keys, Joe 8/26/2021 .25 90.00 Keys, Joe 10/19/2021 .50 90.00 Keys, Joe 10/20/2021 .50 90.00 Keys, Joe 10/20/2021 .50 90.00 Keys, Joe 10/20/2021 .50 90.00	Hours Rate Amount Cordova, Marco 10/20/2021 4.00 60.00 240.00 Totals 4.00 240.00 Total Labor 04 Data Processing Hours Rate Amount Processor Hooper, Tiffany 10/25/2021 2.5 45.00 11.25 Totals 2.5 11.25 Total Labor 11 Project Coordination Hours Rate Amount Processor 12 45.00 11.25 Totals 2.5 11.25 Total Labor 11 Project Coordination Hours Rate Amount Operations Manager Keys, Joe 8/23/2021 2.5 90.00 22.50 Keys, Joe 8/26/2021 2.5 90.00 22.50 Keys, Joe 10/19/2021 5.0 90.00 45.00 Keys, Joe 10/20/2021 5.5 90.00 45.00 Keys, Joe 10/20/2021 5.5 90.00 45.00



Contrabates	& Environmental	C-:	Camarillanda
Georgennical	s Environmentai	Sciences	Consultants

Project	700806006	BGE/HCMUD 132 W PHASE 2/CMT	L REPLACE	MENT	Invoice	255744
Τe	chnician					
	Johnson, Andrew Totals Total Labo	10/21/2021	.25 2.25	60.00	15.00 195.00	
Task	17	Laboratory Testing				
Sie	terberg Limits eve Analysis - 200 Wash andard Proctor Density Total Units		1.0 Te	st @ 65.00 st @ 60.00 : @ 200.00	65.00 60.00 200.00 325.00)
Task	21	Reimbursables				
10/2 Vehicle	ar Density Gauge 29/2021 e Charge 29/2021			rs @ 12.00 rs @ 10.00	48.00 40.00	
	Total Units				88.00	88.00
		TOTAL THIS INVO	OICE			\$859.25

Contract Summary

Previously Invoiced	\$1,589.25
Amount This Invoice	\$859.25
Total Invoiced	\$2,448.50
Contract Amount	\$38,900.00
Funds Remaining	\$36,451.50
Percent Billed	6%

Harris County MUD No. 132

CHANGE ORDER

ANDROID CONSTRUCTION SERVICES, LLC ATTENTION: JOE GORDIN Contractor is directed to make the following changes in the Contract Documents: Description of Change in Scope of Work: See attached summary Reason for Change Order: Unanticipated conditions encountered during construction of project. Change in Contract Price: Original Contract Time: Original Contract Time: Original Contract Time: 21.0 Calendar Days Net Changes from Previous Change Orders 28,635.00 Net Change from Previous Change Orders O Calendar Days
Contractor: Android Construction Services, LLC Attention: Joe Gordin Contractor is directed to make the following changes in the Contract Documents: Description of Change in Scope of Work: See attached summary Reason for Change Order: Unanticipated conditions encountered during construction of project. Change in Contract Price: Original Contract Price: Original Contract Time: 1,875,397.00 Changes from Previous Change Orders Net Changes from Previous Change Orders
ATTENTION: JOE GORDIN JOB NO. 7587-00 Contractor is directed to make the following changes in the Contract Documents: Description of Change in Scope of Work: See attached summary Reason for Change Order: Unanticipated conditions encountered during construction of project. Change in Contract Price: Original Contract Price: Original Contract Time: Original Contract Time 210 Calendar Days Net Changes from Previous Change Orders Net Changes from Previous Change Orders
teason for Change Order: Unanticipated conditions encountered during construction of project. Change in Contract Price: Original Contract Price 1,875,397.00 Change in Contract Time: Original Contract Time 210 Calendar Days Net Changes from Previous Change Orders
Contract Price Prior to This CO 1,904,032,00 Contract Time Prior to This CO 210 Calendar Days
Net Increase (Decrease) of This CO 20,355.65 Net Increase (Decrease) of This CO 0 Calendar Days
Contract Price With All Approved Change Orders 1,924,387.65 Contract Time With All Approved Change Order 210 Calendar Days

TBPE Registration No. F-1046

Harris County MUD No. 132 Waterline Replacement Phase 2 BGE Job No. 7587-00 CO3-Summary

<u>ltem</u>	Quantity	<u>Unit</u>		Unit Cost	<u>Total</u>
ADD:					
6" Certa-Lok in lieu of Diamond-Lok PVC	1.00	LS	\$	8,760.00	\$ 8,760.00
Additional Mega-Lugs and Sleeves	1.00	LS	\$	11,595.65	\$ 11,595.65
	GRA	ND TOT	AL:		\$ 20,355.65

CERTIFICATE OF INTERESTED PARTIES

FORM 1295

1 of 1

		r		ONLY			
	Complete Nos. 1 - 4 and 6 if there are interested parties. Complete Nos. 1, 2, 3, 5, and 6 if there are no interested parties.	CER	OFFICE USE ONLY CERTIFICATION OF FILING Certificate Number:				
1	Name of business entity filing form, and the city, state and coun of business.		-820403				
	Android Construction Services, LLC ANGLETON, TX United States		Date i	Filed:			
2	Name of governmental entity or state agency that is a party to the being filed.	he contract for which the form is		Acknowledged:	- 1		
	Harris County Municipal Utility District No. 132						
3	description of the services, goods, or other property to be provided under the contract.						
	1-2020 ID #7587-00 Water Line Replacement Phase 2 - Change Oro Materials Mega-Lugs & Sleeves for Successful Completion of	der No. 3 - Cost Increase for remain of the Project	ing 6"		onai finterest		
4 City, State, Country (place of business) (check applicable)							
L		Angleton, TX United States		Controlling	Intermediary		
A	ndroid Construction Services LLC	Angleton, 17 Officed States					
Γ							
r							
-							
-							
F							
ŀ							
ŀ		1		1	L		
5 Check only if there is NO Interested Party.							
6	UNSWORN DECLARATION			Echruany	12 1060		
	My name is Monique Gordin	and my date of	of birth i	s_rebluary	12, 1300		
	My address is 16195 S Hwy 288 B	Angleton (city)	(state)	(zip code)	(country)		
	(street)		(21215)	(mily sound)	()		
	I declare under penalty of perjury that the foregoing is true and corr	rect. unty. State ofTexas, on th	. A+h	day of Novem	ner on 21		
	Executed in Brazoria Cou	inty. State of, on th	e <u>+•⊓</u>	_day of _Novern			
		Moreon 10 A	_				
		Signature of authorized agent of co (Declarant)	ontractii	ng business entity			



December 7, 2021

Harris County MUD No. 132 c/o Myrtle Cruz Inc 3401 Louisiana Street, Suite 400 Houston, Texas 77002

Attention: Karrie Kay

Re: Pay Estimate No. 2

Harris County MUD 132

Water Plant 1 and 2 Rehabilitation

BGE Job No. 8955-00

Dear Ms. Kay:

Enclosed herewith is Pay Estimate No. 2 from D&M Tank LLC for work performed on the referenced project for the period indicated. I have reviewed the quantities completed and submitted for payment, and recommend that this estimate be processed for payment. The enclosed estimate is for your further handling and processing.

Should you have any questions regarding this pay estimate, please contact me at 281-558-8700.

Sincerely,

Gary L. Goessler, PE

Project Manager, Construction Management

TBPE Registration No. F-1046

cc: Mario Vela Jr – D&M Tank LLC
Mario Vela – D&M Tank LLC
Kathleen Ellison – Norton Rose Fulbright US LLP
Jane Maher – Norton Rose Fulbright US LLP
Nick Bailey, PE – BGE
Kyle Adams, PE – BGE
Aaron Orozco, PE – BGE

G:\TXH\Projects\DIstricts\HCMUD132\B955-00-WP1_2_Rehab\PW\03_Constr\07_Pay_Est\PE2.docx

Water Plant 1 and 2 Rehabilitation

6901 Mansfield Cardinal Road

Contractor: D&M Tank LLC

Kennedale, Texas 76060

Attention: Mario Vela Jr.

Harris County MUD No. 132	c/o Myrtle Cruz Inc	3401 Louisiana Street, Suite 400	Houston Texas 77002
Owner:			

	787
1	
· thoughton.	

Pay Estimate No.	2		BGE Job No.	8955-00
Original Contract Amount:	÷	257,880.00	Estimate Period:	11/01/21 - 11/30/21
Change Orders:	69	3	Contract Date:	Octber 6, 2021
Current Contract Amount:	ti ea	257,880.00	Notice to Proceed:	October 18, 2021
Completed to Date:	€>	109,600.00	Contract Time:	180 Calenda
Retainage 10%	€9	10,960.00	Time Charged:	44 Calenda
Balance:	69	98,640.00	Approved Extensions:	0 Calenda
Less Previous Payments:	€9	45,135.00	Time Remaining:	136 Calenda
Current Payment Due:	₩	53,505.00		

180 Calendar Days

44 Calendar Days

0 Calendar Days

136 Calendar Days

Recommended for Approval:

Gary L. Goessler, PE

Project Manager, Construction Management TBPE Registration No. F-1046



December 15, 2021

Harris County Municipal Utility District No. 132 c/o Norton Rose Fulbright US LLP 1301 McKinney, Suite 5100 Houston, TX 77010

Re: Recommendation of Award

Golf Course Drainage Improvements

BGE Job No. 8506-00

Dear Board of Directors:

On Tuesday, December 14, 2021, six bid proposals were received on the above referenced project. Compact TX Contracting, Inc. submitted the lowest total bid in the amount of \$69,928.00.

The contractor has successfully completed numerous similar projects for developments in Houston and the surrounding areas. Based on the bid submitted, it is recommended that Compact TX Contracting, Inc. be authorized to perform this work for the proposed amount of \$69,928.00, contingent upon approved construction plans and verification of their bonds and insurance coverage.

Upon your approval, we will begin immediately to prepare and circulate the appropriate contract documents for execution. Should you have any questions or require any additional information, please call me at 281-558-8700. Please find attached a copy of the bid tabulation.

Sincerely,

Nicholas N. Bailey, PE Senior Project Manager

cc: Ms. Kathleen Ellison – Norton Rose Fulbright US LLP

Ms. Jane Maher - Norton Rose Fulbright US LLP

Mr. Kyle Adams – BGE, Inc.

BGE CM – Houston TCEQ – Houston

Golf Course Drainage Improvements

Bid Tabulation

Bid Date: Wednesday, December 15, 2021 BGE Job No. 8506-00

BIDDERS	Unit A: Site Preparation	Unit B: Drainage System	Unit C: Disposal of Swale Excavation	Unit D: Extra Pay Items	TOTAL BID	
Compact TX Contracting	\$22,500.00	\$21,928.00	\$20,000.00	\$5,500.00	\$69,928.00	
Rally Construction	\$7,500.00	\$52,958.00	\$8,000.00	\$4,900.00	\$73,358.00	
Greenscapes Six	\$6,500.00	\$30,820.00	\$30,000.00	\$17,000.00	\$84,320.00	
Solid Bridge Construction	\$19,600.00	\$49,268.00	\$27,000.00	\$13,300.00	\$109,168.00	
G. W. Phillips Concrete	\$26,500.00	\$35,192.00	\$34,000.00	\$22,300.00	\$117,992.00	
Aranda Industries	\$3,750.00	\$216,900.00	\$30,000.00	\$10,150.00	\$260,800.00	

Golf Course Drainage Improvements

Bid Tabulation

Bid Date: Wednesday, December 15, 2021

BGE Job No. 8506-00

G:\TXH\Projects\Districts\HCMUD132\8506-00-Point_Holes_8&9_Drainage\LD\03_Constr\01_Bid_Phase\{2021-12-14_DRAINAIGE_IMPROV_BIDTAB_AA (Golf Course Drainage Improvements).xlsx]BIDTAB (2)

Denotes Mathematical Errors			Compact	TX Contracting		Rally C	onstructi	on		Green	scape	s Six
		QUANTITY	UNIT	ITEM		JNIT	IT	EM		UNIT		ITEM
II	<u>EM</u>	& UNIT	COST	TOTAL		OST	TO	TAL		COST		TOTAL
UI	IIT A: SITE PREPARATION											
1.	Site Preparation: To remove stumps, logs, vegetation, fences, rubbish, debris, organic matter and other objectionable material per the specifications.	2.0 AC	\$ 11,000.00	\$ 22,000.00	\$ 3	,000.00	\$ 6	,000.00	\$ 3	3,000.00	\$	6,000.00
	,	2.0 7.0	Ψ 11,000.00	<u> </u>	Ψ 0,	,000.00		,000.00	1	,000.00		0,000.00
2.	Remove existing tree (to be disposed of by others)	1.0 EA	\$ 500.00	\$ 500.00	\$ 1,	,500.00	\$ 1	,500.00	\$	500.00	<u> </u>	500.00
	TOTAL, UNIT A			\$ 22,500.00			\$ 7	7,500.00			<u>\$</u>	6,500.00
<u>UI</u>	IIT B: DRAINAGE SYSTEM											
1.	Remove exisitng inlet structures and plug existing storm pipes	4 EA	\$ 1,000.00	\$ 4,000.00	\$	950.00	\$ 3	,800.00	\$1	,000.00	_\$_	4,000.00
2.	Proposed Swale (to be seeding/sod by others)	2,004 LF	\$ 5.00	\$ 10,020.00	\$	17.50	\$ 35	,070.00	\$	10.00	<u> \$ </u>	20,040.00
3.	Remove and Replace existing concrete sidewalk	60 SY	\$ 100.00	\$ 6,000.00	\$	150.00	\$ 9	,000.00	\$	60.00	_\$_	3,600.00
4.	Demuck Existing Swale	318 LF	\$ 6.00	_\$ 1,908.00	\$	16.00	\$ 5	,088.00	\$	10.00	\$	3,180.00
	TOTAL, UNIT B			\$ 21,928.00			\$ 52	2,958.00			\$	30,820.00

Golf Course Drainage Improvements

Bid Tabulation Bid Date: Wednesday, December 15, 2021 BGE Job No. 8506-00

G:\TXH\Projects\Districts\HCMUD132\8506-00-Point_Holes_8&9_Drainage\LD\03_Constr\01_Bid_Phase\(2021-12-14_DRAINAIGE_IMPROV_BIDTAB_AA (Golf Course Drainage Improvements).xlsx|BIDTAB (2)

Denotes Mathematical Errors		Compact 1	X Contracting		Rally C	onstruction	Greenscapes Six			
	QUANTITY	UNIT	ITEM	1	UNIT	ITEM	UNIT	ITEM		
ITEM	& UNIT	COST	TOTAL	П	COST	TOTAL	COST	TOTAL		
UNIT C: DISPOSAL OF SWALE EXCAVATION 1. OFF-SITE Disposal of Excess Swale Excavation per Grading Plan (including hauling and stockpiling) (Any inquiries regarding this quantity shall be made a minimum of 72 hours prior to bid opening. No adjustments will be made to this quantity after bids are opened) TOTAL, UNIT C UNIT D: EXTRA PAY ITEMS	1,000 CY	\$ 20.00	\$ 20,000.00 \$ 20,000.00		\$ 8.00	\$ 8,000.00 \$ 8,000.00	\$ 30.0			
Miscellaneous Excavation (\$4.00 per CY minimum)	100 CY	\$ 10.00	\$ 1,000.00		\$ 4.00	\$ 400.00	\$ 30.0	0 \$ 3,000.00		
Class "A" Reinforced Concrete (6-inch thick) (\$20.00 per SY minimum)	50 SY	\$ 20.00	\$ 1,000.00		\$ 20.00	\$ 1,000.00	\$ 70.0	3,500.00		
Bank Sand Backfill (\$18.00 per CY minimum)	50 CY	\$ 18.00	\$ 900.00		\$ 18.00	\$ 900.00	\$ 20.0	0 \$ 1,000.00		
4. Cement Stabilized Sand (\$22.00 per CY minimum)	50 CY	\$ 22.00	\$ 1,100.00		\$ 22.00	\$ 1,100.00	\$ 40.0	9 2,000.00		
5. Clearing (\$1,000.00 per AC minimum)	1 AC	\$ 1,000.00	\$ 1,000.00		\$1,000.00	\$ 1,000.00	\$4,500.0	90 \$ 4,500.00		

Golf Course Drainage Improvements

Bid Tabulation Bid Date: Wednesday, December 15, 2021 BGE Job No. 8506-00

G:\TXH\Projects\Districts\HCMUD132\8506-00-Point_Holes_8&9_Drainage\LD\03_Constr\01_Bid_Phase\[2021-12-14_DRAINAIGE_IMPROV_BIDTAB_AA (Golf Course Drainage Improvements).xlsx\BIDTAB (2)

Denotes Mathematical Errors		Compact	TX Contracting		Rally C	onstruction	Gree	Greenscapes Six				
	QUANTITY	UNIT	ITEM	П	UNIT	ITEM	UNIT	ITEM				
ITEM	& UNIT	COST	TOTAL		COST TOTAL		COST	TOTAL				
6. Offsite Disposal of Unsuitable Material (\$5.00 per CY minimum) TOTAL, UNIT D	100 CY	\$ 5.00	\$ 500.00 \$ 5,500.00		\$ 5.00	\$ 500.00 \$ 4,900.00	\$ 30.00	\$ 3,000.00 \$ 17,000.00				
SUMMARY												
Unit A: Site Preparation			\$ 22,500.00			\$ 7,500.00		\$ 6,500.00				
Unit B: Drainage System			\$ 21,928.00			\$ 52,958.00		\$ 30,820.00				
Unit C: Disposal of Swale Excavation			\$ 20,000.00			\$ 8,000.00		\$ 30,000.00				
Unit D: Extra Pay Items			\$ 5,500.00			\$ 4,900.00		\$ 17,000.00				
TOTAL BID			\$ 69,928.00			\$ 73,358.00		\$ 84,320.00				

Golf Course Drainage Improvements

Bid Tabulation

Bid Date: Wednesday, December 15, 2021

BGE Job No. 8506-00

G:\TXH\Projects\Districts\HCMUD132\8506-00-Point_Holes_8&9_Drainage\LD\03_Constr\01_Bid_Phase\[2021-12-14_DRAINAIGE_IMPROV_BIDTAB_AA (Golf Course Drainage Improvements).xlsx]BIDTAB (2)

Denotes Mathematical Errors			Solid Bridge Construction			G. W. Phi	Ilips Concrete	Arano	Aranda Industries		
		QUANTITY	UNIT	ITEM		UNIT	ITEM	UNIT	ITEM		
III	EM	& UNIT	COST	TOTAL		COST	TOTAL	COST	TOTAL		
U	NIT A: SITE PREPARATION										
1.	Site Preparation: To remove stumps, logs, vegetation, fences, rubbish, debris, organic matter and other objectionable material per the specifications.	2.0 AC	\$ 8,700.00	\$ 17,400.00		\$ 12,000.00	\$ 24,000.00	\$ 1,500.00	\$ 3,000.00		
2.	Remove existing tree (to be disposed of by others)	1.0 EA	\$ 2,200.00	\$ 2,200.00		\$ 2,500.00	\$ 2,500.00	\$ 750.00	\$ 750.00		
	TOTAL, UNIT A			\$ 19,600.00			\$ 26,500.00		\$ 3,750.00		
U	NIT B: DRAINAGE SYSTEM										
1.	Remove exisitng inlet structures and plug existing storm pipes	4 EA	\$ 2,480.00	\$ 9,920.00		\$ 800.00	\$ 3,200.00	\$ 7,500.00	\$ 30,000.00		
2.	Proposed Swale (to be seeding/sod by others)	2,004 LF	\$ 13.00	\$ 26,052.00		\$ 12.00	\$ 24,048.00	\$ 80.00	\$ 160,320.00		
3.	Remove and Replace existing concrete sidewalk	60 SY	\$ 105.00	\$ 6,300.00		\$ 90.00	\$ 5,400.00	\$ 125.00	\$ 7,500.00		
4.	Demuck Existing Swale	318 LF	\$ 22.00	\$ 6,996.00		\$ 8.00	\$ 2,544.00	\$ 60.00	\$ 19,080.00		
	TOTAL, UNIT B			\$ 49,268.00			\$ 35,192.00		\$ 216,900.00		

Golf Course Drainage Improvements

Bid Tabulation

Bid Date: Wednesday, December 15, 2021

BGE Job No. 8506-00

Denotes Mathematical Errors		Solid Bridge Construction			G. W. Phi	Ilips Concrete		Aranda Industries			
1		QUANTITY	UNIT	ITEM	l	UNIT	ITEM		UNIT		ITEM
III	EM .	& UNIT	COST	TOTAL		COST	TOTAL		COST		TOTAL
U	NIT C: DISPOSAL OF SWALE EXCAVATION										
1.	OFF-SITE Disposal of Excess Swale Excavation per Grading Plan (including hauling and stockpiling) (Any inquiries regarding this quantity shall be made a minimum of 72 hours prior to bid opening. No adjustments will be made to this quantity after bids are opened)	1,000 CY	\$ 27.00	\$ 27,000.00		\$ 34.00	\$ 34,000.00		\$ 30.00	\$	30,000.00
1				7	1			ı			
ı	TOTAL, UNIT C			\$ 27,000.00	П		\$ 34,000.00			\$	30,000.00
UN	NIT D: EXTRA PAY ITEMS										
1.	Miscellaneous Excavation (\$4.00 per CY minimum)	100 CY	\$ 10.00	\$ 1,000.00		\$ 6.00	\$ 600.00		\$ 4.00	\$	400.00
2.	Class "A" Reinforced Concrete (6-inch thick) (\$20.00 per SY minimum)	50 SY	\$ 20.00	\$ 1,000.00		\$ 80.00	\$ 4,000.00		\$ 85.00	\$	4,250.00
3.	Bank Sand Backfill (\$18.00 per CY minimum)	50 CY	\$ 18.00	\$ 900.00		\$ 18.00	\$ 900.00		\$ 18.00	\$	900.00
4.	Cement Stabilized Sand (\$22.00 per CY minimum)	50 CY	\$ 22.00	\$ 1,100.00		\$ 28.00	\$ 1,400.00		\$ 22.00	_\$	1,100.00
5.	Clearing (\$1,000.00 per AC minimum)	1 AC	\$ 7,000.00	\$ 7,000.00		\$12,000.00	\$ 12,000.00		\$ 1,000.00	\$	1,000.00

Golf Course Drainage Improvements

Bid Tabulation

Bid Date: Wednesday, December 15, 2021

BGE Job No. 8506-00

G:\TXH\Projects\Districts\HCMUD132\8506-00-Point_Holes_8&9_Drainage\LD\03_Constr\01_Bid_Phase\(2021-12-14_DRAINAIGE_IMPROV_BIDTAB_AA (Golf Course Drainage Improvements).xlsx)BIDTAB (2)

Denotes Mathematical Errors		Solid Bridg	e Construction		G. W. Phil	lips Concrete	Aranda Industries				
	QUANTITY	UNIT	ITEM	Γ	UNIT	ITEM	UNIT	ITEM			
ITEM	& UNIT	COST	TOTAL		COST	TOTAL	COST	TOTAL			
6. Offsite Disposal of Unsuitable Material (\$5.00 per CY minimum) TOTAL, UNIT D	100 CY	\$ 23.00	\$ 2,300.00 \$ 13,300.00		\$ 34.00	\$ 3,400.00 \$ 22,300.00	\$ 25.00	\$ 2,500.00 \$ 10,150.00			
SUMMARY		į.									
Unit A: Site Preparation			\$ 19,600.00			\$ 26,500.00		\$ 3,750.00			
Unit B: Drainage System			\$ 49,268.00			\$ 35,192.00		\$ 216,900.00			
Unit C: Disposal of Swale Excavation			\$ 27,000.00			\$ 34,000.00		\$ 30,000.00			
Unit D: Extra Pay Items			\$ 13,300.00			\$ 22,300.00		\$ 10,150.00			
TOTAL BID			\$ 109,168.00			\$ 117,992.00		\$ 260,800.00			

MUD - 132 - WATER LINE REPLACEMENT - PHASE 2 - ESTIMATED SCHEDULE	BORE PIPE LF	STEEL CASING - LF	FIRE HYDRANT S	VALVES	BAC TEE / PRESSURE TEST	HOUSE SERVICES	WET CONNECTION	RESTORATION
ATASCOCITA SHORES DRIVE SHEETS 9 - 22 - FROM STA 0.0 TO 54.00	100%	100%	100%	100%		SEE	NOTES	
SUNNY SHORE DRIVE SHEETS 23 - 33 - FROM STA 0.00 TO 44.00	100%	100%	100%	100%				
SPOONWOOD DRIVE SHEETS 34 - 37 - FROM STA 0.0 TO 16.50	100%		100%	100%				
PERRYOAK DRIVE SHEETS 38 - 41 - FROM STA 0.00 TO 15.00	100%	100%	75%	100%				
IVY POINT CIRCLE SHEETS 42 - 43 - FROM STA 0.00 TO 5.98	100%		100%	100%				
REBAWOOD DRIVE FROM STA 0.0 TO 2.00 & LAURAL LEAF DRIVE - FROM STA 0.25 TO 1.45 - SHEET 44	100%		100%	100%				
MAGNOLIA GLENN DRIVE SHEETS 45 - 47 - FROM STA 0.40 TO 10.82	100%	100%	100%	100%				
AMBER COVE DRIVE SHEETS - 48 - 50 - FROM STA 0.40 TO 13.60	0%	0%	25%	29%				
ARROW COVE DRIVE SHEETS -51 - 52 - FROM STA 0.60 TO 9.40	0%	0%	25%					
ARROW COVE COURT SHEET 53 - FROM STA 0.40 TO 2.60	0%	0%	25%					
ACAPULCO COVE DRIVE SHEET 54 - 56 - FROM STA 0.60 TO 13.86	0%	0%	0%	33%				
ACAPULCO COVE COURT SHEET 57 - FROM STA 0.80 TO 2.80	0%		0%					
ALLEGRO SHORES LANE SHEETS 58 - 60 - FROM STA 0.60 TO 10.50	100%	100%	100%	100%				
ATASCOCITA POINT DRIVE SHEET 60 - FROM STA 0.00 TO 2.00	100%	100%						
SHOREGROVE DRIVE - FROM STA 0.00 TO 2.00 & LAKESHORE VILLA DRIVE STA 0.00 TO 1.23 - SHEET 61	100%	100%	100%					
EAST CLUB POINT DRIVE - FROM STA 0.00 TO 1.50 & WEST CLUB POINT DRIVE STA 0.00 TO 1.68 - SHEET 62	100%	100%						
BASELINE A	100%	100%						
BASELINE B - NO STELL CASING WILL BE INSTALLED BETWEEN HOUSES								
BASELINE C - THIS IS WHERE THE PIPE WILL BE INSTALLED ON ALLEGRO NEAR POOL AND CUL DE SAC GOLF COURSE								
TOTAL PERCENTAGE COMPLETE	69.00%	67.00%	70.97%	69.71%	0.00%	13.76%		
As of December 01, 2021 - Total Quantity Completed	17,050.00	1217	22	57	1	14	0	

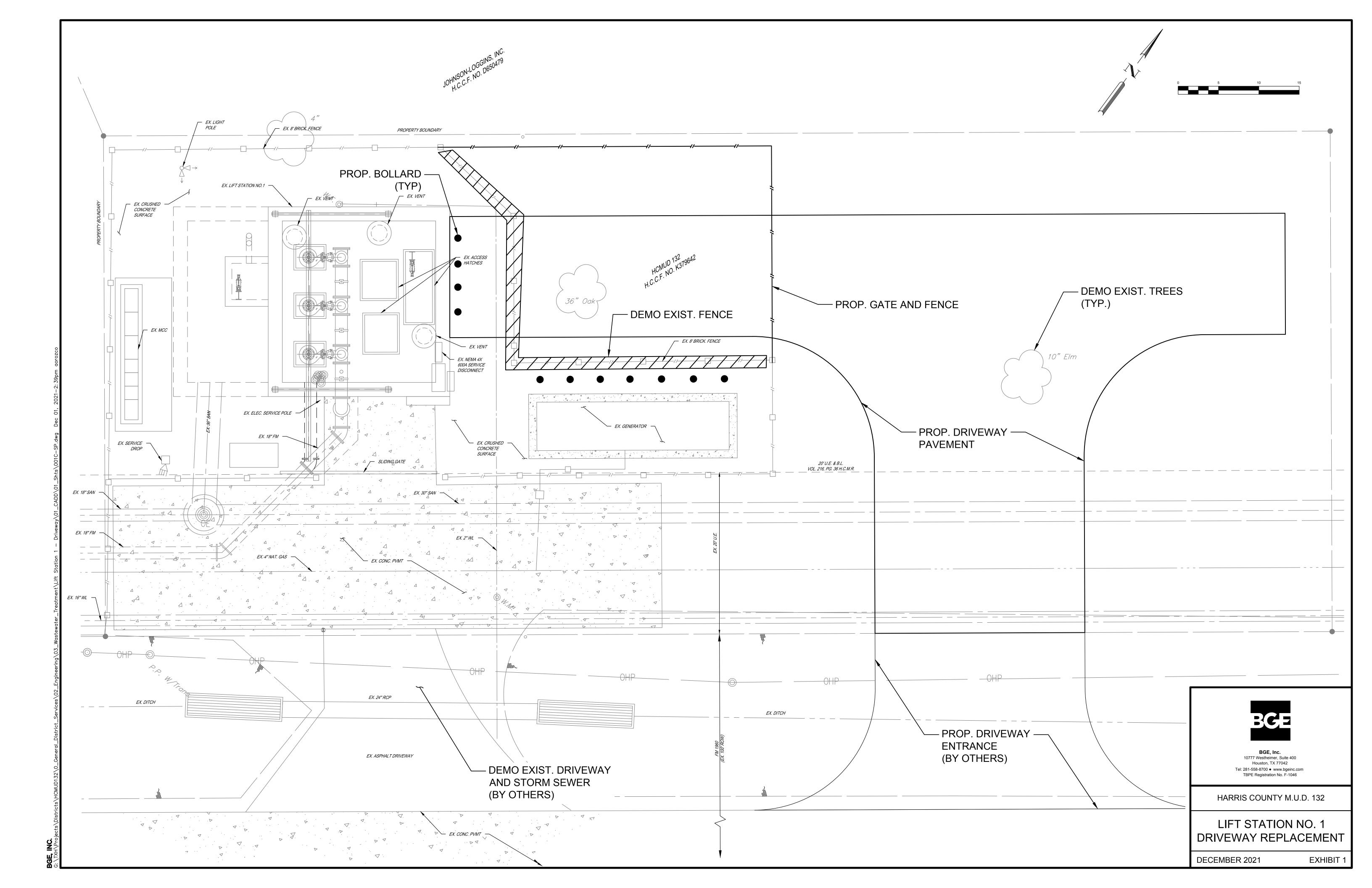
Note:

- *As of Today 11/29/2021 we have completed all the Pipe Except on Alcapulco Cove Dr. & Court, Arrow Cove Dr. & Court, & Amber Cove Dr.
- *11/29/2021 We will continue to install Steel Casing at Golf Court & Sunny Shores
- *11/29/2021 Begin Bac Tee on Sunny Shores and West Club and continue on
- *11/29/2021 Begin Bac Tee on Sunny Shores to West Club and continue on
- *12/08/2021 Begin Bac Tee on West Club to Golf Course
- *12/13/2021 Begin Bac Tee on Golf Course to Atascocita Shores Dr. to Shoregrove Dr.
- 12/15/2021 Begin Bac Tee at the Intersection of Sunny Shore Dr. & Atascocita Shores Dr. to Spoonwood Dr.
- *12/20/2021 Begin Bac Tee all the way down Spoonwood Dr.
- 12/22/2021 Thru Mid January We will Continue to Complete the rest of the Bac Tee Testing
- *12/09/2021 We will began to Installing Pipe on Alcapulco Cove Dr. to the Intersection of Alcapulco Cove Court
- *12/10/2021 We will began to Install Pipe on Arrow Cove Dr. for approximatly 500 LF
- *12/13/2021 We will go back to the Intersection on Alcapulco Cove Dr & Alcapulco Cove Court and Install Pipe on to the Intersection of Alcapulco Cove Dr and Amber Cove Dr.
- *12/14/2021 We will install Pipe at the Intersection of Atascocita Shores Dr. & Amber Cove Drive to Arrow Cove Drive
- *12/15/2021 We will go to the Intersection of Amber Cove Dr. And Arrow Cove Dr. and Install the rest of the Pipe on Arrow Cove Dr.
- *12/16/2021 12/21/2021 We will go back to the of Amber Cove Dr. And Arrow Cove Dr. and Install the rest of the Pipe on Amber Cove Dr to the End
- *12/22/2021- We will install Pipe on the Cul-De-Sac of Alcapulco Cove Court
- *12/23/2021- We will install Pipe on the Cul-De-Sac of Arrow Cove Court
- *12/27/2021 12/30/2021 Install Pipe & Casing on Allegro Between the Yard & Pool
- *12/09/2021 The rest of the 2" Blow Off & Box will be Installed during the Pipe Installation
- *12/03/2021 We will start Installing Water Services starting at Address 20023 Sunny Shores Dr. and Continue to Install Water Services thru Mid February

Mid February to Beginning of March - We will begin to do all Wet Connect, Cut Plug and Abandon, Plug and Clamp, & Tie Ends

- *12/12/2021 Restoration will begin startin 20023 Sunny Shores and Continue along as the Services are Completed and Continue through Mid March
- * Fire Hydrants will be completed During the Pipe Installation

Estimated Completion Date - March 31, 2022



TEMPORARY WORK SPACE EASEMENT

THIS TEMPORARY WORK SPACE EASEMENT ("Temporary Easement") made this _____ day of ______, by **HARRIS COUNTY MUNICIPAL UTILITY DISTRICT NO. 132**, a political subdivision of the State of Texas organized by Order of the Texas Water Rights Commission (predecessor to the Texas Commission on Environmental Quality) pursuant to Article XVI, Section 59 of the Constitution of Texas and operating pursuant to Chapters 49 and 54, Texas Water Code, as amended, having an address at 1301 McKinney, Suite 5100, Houston, Texas 77010 (hereinafter called "Grantor" whether one or more).

For and in consideration of Ten Dollars (\$10.00) and other good and valuable consideration, the receipt and sufficiency of which is hereby acknowledged, Grantor does hereby grant, bargain, sell, convey and deliver unto **SUNOCO PIPELINE L.P.**, a Texas Limited Partnership, with an office at 1300 Main Street, Houston, Texas 77002, its successors and assigns (hereinafter collectively, referred to as "Grantee"), a non-exclusive temporary work space easement, being 0.442 acres in size and as approximately shown on Exhibit "B", attached hereto and made a part hereof, for Grantee and its successors, assigns, agents, employees and other representatives during the construction to maintain, use, repair, replace, modify, alter and restore the pipelines ("Temporary Easement Area") located within the following property in Harris County, Texas more particularly described below, together with all other rights as may be reasonably necessary for the full use and enjoyment thereof.

Being all that particular tract or parcel of land owned by Grantor or to which Grantor may have rights in said tract or parcel of land, containing 1.327 acres, more or less, being more specifically described in Harris County Film Code No. 360106, Harris County Map Records in the office of the Recorder of Deeds of Harris County, Texas (the "Property").

The consideration received for this Temporary Easement includes payment for reasonable anticipated damages caused by the use of the Temporary Easement.

In addition to the purposes set forth above, the rights granted under this Easement shall belong to the Grantee and its agents, employees, designees, contractors, guests, invitees, successors and assigns, and all those acting by or on behalf of it for the purposes of establishing, laying, constructing, reconstructing, installing, realigning, modifying, replacing, improving, altering, substituting, operating, maintaining, accessing, surveying, and inspecting.

Grantee's use of the Temporary Easement Area shall be for a period (the "Term") commencing on the date upon which Grantor executes this Easement ("Execution Date") and terminating on the earlier of (i) the date upon which Grantee completes its work and has no further use for the Temporary Easement Area, or (ii) the date that is twenty-four (24) months from the Execution Date.

Grantee shall have the right to clear and keep the Temporary Easement Area cleared of all trees, brush, undergrowth, buildings, structures, improvements or other obstructions, though Grantee has no obligation to do so. Except for damages arising for the foregoing and excluding reasonable anticipated damages for which consideration has already been paid, Grantee shall repair any and all extraordinary damage done to the Temporary Easement Area caused by the exercise of any rights granted hereby. Further, Grantee shall restore the Temporary Easement Area and adjacent surface area disturbed during Grantee's use, as much as is reasonably practicable, to substantially the same condition that existed immediately preceding Grantee's use of the Temporary Easement Area.

Grantor shall not, during the Term of the Temporary Easement, (a) place any building, structure, improvement, trees, bushes or other obstruction within or upon the Temporary Easement, (b) alter the ground surface or grade of the Temporary Easement Area, or (c) take any other action inconsistent with the rights granted to Grantee hereunder.

Grantee shall have the right, at its option and cost, to install gates in any fences crossing said Temporary Easement Area. Upon the expiration of this Temporary Easement, Grantee shall restore the ground surface as nearly as practicable.

All fixtures, equipment, and improvements placed on or fixed to the Property by Grantee shall remain the property of Grantee and Grantee shall have the right to remove any or all of its property from the Temporary Easement Area.

Grantor represents and warrants to Grantee that Grantor is the owner in fee simple of the lands above described and the persons signing this agreement are all those necessary to convey the rights set forth herein.

Grantee understands that Grantor has not inspected the condition of the Temporary Easement and surrounding properties. Grantee's right to enter the Property and utilize the road is on an "AS IS" basis and at the sole risk of Grantee with respect to the condition of the Temporary Easement Area in its current condition, with all defects, if any.

Grantee may freely assign the rights hereby granted, either in whole or in part. This Temporary Easement and all of its terms, provisions and obligations therein shall be covenants running with the land affected thereby and shall inure to the benefit of and be binding upon Grantor and Grantee and their respective heirs, executors, administrators, successors and assigns.

This Temporary Easement may be executed in several counterparts, each of which shall be an original of this agreement but all of which, taken together, shall constitute one and the same Temporary Easement and be binding upon the parties who executed any counterpart, regardless of whether it is executed by all parties named herein.

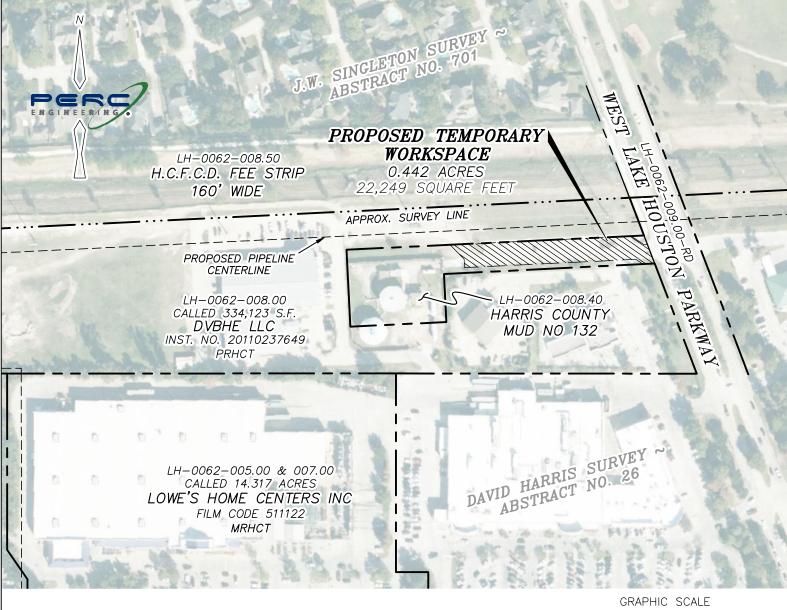
This Temporary Easement constitutes the entire agreement and supersedes any and all prior oral understandings and/or agreements, if any, concerning the subject of this Temporary Easement. Grantor confirms and agrees that Grantor has been made no promise or agreement by Grantee or any agent of Grantee (which is not expressed or referenced specifically within the Temporary Easement in executing this Temporary Easement, that Grantor is not relying upon any statement or representation of Grantee or any agent of Grantee and that Grantor's execution of this Temporary Easement is free and voluntary; this Temporary Easement may not be modified or amended except on or after the date hereof by a writing signed by the party against whom said modification or amendment is to be enforced and no party shall be liable or bound to any other party in any manner except as specifically set forth herein.


IN WITNESS WHEREOF, with intent to be day of, 20	legally bound hereby, Grantor has executed this instrument this -
GRANTOR:	
HARRIS COUNTY MUNICIPAL UTILITY DI	ISTRICT NO. 132
By: Name: Title:	
AC	KNOWLEDGEMENT
STATE OF	§ §
COUNTY OF	§
This instrument was acknowledged befo	ore me the day of , 20_ by of HARRIS COUNTY MUNICIPAL UTILITY DISTRICT
NO. 132.	
GIVEN UNDER MY HAND AND SE	AL OF OFFICE this day of20
	Notary Public in and for the State of

GRANTEE:	
SUNOCO PIPELINE L.P.	
By: Kevin Taliaferro, Sr. Director – Land & Right-of-Way	
ACKNOWLEDGEMENT	
THE STATE OF TEXAS §	
COUNTY OF DALLAS §	
This instrument was acknowledged before me on the day of Senior Director – Land and Right of Way of Energy Transfer Fuel GP, LLC, Fuel, LP, on behalf of said limited liability company.	, 20 by Kevin Taliaferro, the general partner of Energy Transfer
No	otary Public in and for the State of Texas

EXHIBIT "B" TEMPORARY WORKSPACE

LOCATED IN THE DAVID HARRIS SURVEY, ABSTRACT NO. 26 HARRIS COUNTY, TEXAS.





LEGEND/ABBREVIATIONS

DRHCT DEED RECORDS, HARRIS COUNTY, TEXAS

OPRHCT OFFICIAL PUBLIC RECORDS.

HARRIS COUNTY, TEXAS

MAP RECORDS, HARRIS COUNTY, TEXAS

VOL. VOLUME

PG. PAGE

INST. INSTRUMENT

PPE PERMANENT PIPELINE EASEMENT

WORKSPACE.DWG

PIPELINE

PRELIMINARY

-008.

_FM-1960-RELOCATION_ATASCOCITA\200_PRELIMINARY\204_EASEMENTS\PRELIMINARY\LH-0062-008.40\LH-0062

(1) BEARINGS AND COORDINATE VALUES SHOWN HEREON ARE IN REFERENCE TO THE NAD83-TEXAS COORDINATE SYSTEM (GRID)-SOUTH CENTRAL ZONE-4204, BASED ON THE TRIMBLE VRS NOW NFTWORK.

(2) THE EASEMENT SIDELINES ARE TO BE SHORTENED OR ELONGATED TO CONFORM TO THE GRANTOR'S PROPERTY LINES, AS SHOW HEREON.

(3) THIS SURVEY WAS CONDUCTED WITHOUT THE BENEFIT OF FULL TITLE. ALL VESTING DEEDS AND EASEMENTS AFFECTING THE BOUNDARIES SHOWN HEREON WERE PROVIDED BY THE CLIENT. NO ADDITIONAL

10194323

RESEARCH WAS PERFORMED BY OUR FIRM TO DETERMINE OWNERSHIP AND/OR APPLICABLE EASEMENTS.

PROJECT No: C-19038-CV-25300326 TRACT NO.: LH-0062-008.40 11/01/2021 DATE: **REVISED:** TECH: SAT DRAWING: LH-0062-008.40 TEMP WORKSPACE LAYOUT: PAGE 1

PES SERING	
TBPELS FIRM NO: TBPE FIRM NO:	l

F-14648

PROPOSED TWS	8" HEBERT TO ALDINE & 8" ALDINE TO HULL	PAGE
22,249 S.F.	SUNOCO PIPELINE L.P.	NO.
0.442 ACRES	PROPOSED TEMPORARY WORKSPACE LOCATED IN THE DAVID HARRIS SURVEY, ABSTRACT NO. 26,	1
	HARRIS COUNTY, TEXAS.	OF

HARRIS COUNTY MUD NO 132

1 OF

Insurance Proposal Prepared for

Harris Co. MUD No. 132



Exhibit F



McDonald & Wessendorff Insurance

Welcome!

Thank you for choosing us for your insurance needs. Finding the right people for the right job can be difficult, especially when dealing with insurance.

We at McDonald & Wessendorff Insurance are dedicated to "Growing Relationships" with our clients. The following material about this insurance program is designed specifically for you.

Please contact us at 281-342-6837 with any questions, comments or concerns.

McDonald & Wessendorff Insurance:

Dan McDonald, CEO Direct # 281-633-3208

Email: dan.mcdonald@mcwess-insurance.com

Katrina Thornhill, Account Executive Direct # 281-633-3200 Email: katrina.thornhill@mcwess-insurance.com Peggy Bohn, COO Direct # 281-762-5213 Email: peggy.bohn@mcwess-insurance.com

Kathryn Williams, Account Executive Direct # 281-762-5215 Email: kathryn.williams@mcwess-insurance.com

Carrie Hitchcock Waterworks CSR Direct # 281-762-5216 Email: carrie.hitchcock@mcwess-insurance.com

McDonald & Wessendorff Insurance • 611 Morton • Richmond, Texas 77469 PH (281) 342-6837 (MUDS) • Fax: (281) 341-6837 (MUDS)

Harris Co. MUD No. 132

TYPE OF POLICY:	PROPERTY					
PROPOSED EFFECTIVE DATE:	01/24/22					
COVERAGE:	* Special Form for Real and Personal Property * Terrorism Included					
VALUATION:	Replacement Cost – Real and Personal Property					
COINSURANCE:	Waived – Real and Personal Property					
DEDUCTIBLE:	\$5,000 Property \$25,000 Earthquake & Earth Movement \$50,000 Flood 1% of the limit with \$10,000 Min. Windstorm or Hail					
LIMITS:	\$ 9,900,000 Real Property \$ 108,000 Business Personal Property \$ 1,000,000 Earrthquake & Earth Movement (Per Occurrence & Annual Aggregate) \$ 1,000,000 Flood (Per Occurrence & Annual Aggregate) \$ 100,000 Extra Expense					
POLICY TERM:	One Year					
PREMIUM:	\$15,060					
COMPANY:	Hanover Insurance Company AM Best Rating: A XV					
1	PER CURRENT ERV					
ACCEPTED BY:	DATE:					
REJECTED BY:	DATE:					

SUBJECT TO POLICY TERMS, CONDITIONS, LIMITATIONS AND EXCLUSIONS

McDonald & Wessendorff Insurance

611 Morton Street, Richmond, TX 77469

Phone: (281)762-5215

Email:kathryn.williams@mcwess-insurance.com

Kathryn Williams

DATE:

October 6, 2021

ENGINEER:

BGE Inc.

ATTN: EMAIL: Nick Bailey

CIVIAIL.

nbailey@bgeinc.com

RE: Harris Co. MUD No. 132; Engineer Report of Values (ERV)

We have been requested to submit an insurance proposal for the above referenced District. Please review the questions below and indicate the type and quantity of any facilities pertinent to The District. Thank you!

Indicate how many of the following the district owns. If none, so indicate.

Does the district have water wells?	Yes	If so, number of submersible pumps?	2
Lessors Risk (Sq/Ft)	0	Any Pumps 500 HP or greater?	0
Swimming Pools / Splash Pads	0	Parks / Trails	0
Detention Ponds*	0	Lakes**	0

*Ponds = have sloped sides / primarily for detention/retention — can be wet or dry
**Lakes = amenity purposes only — no detention (If for dual purpose, list as pond)

PLEASE NOTE: SHOW FRAME STRUCTURES AS A SEPARATE LINE ITEM ON SPREADSHEET

TOTAL REPLACEMENT COST: \$10,008,000.00

(INSURANCE POLICY IS BASED ON REPLACEMENT COST VALUATION)

SIGN HERE:

Acknowledged By:

(Signature)

Nicholas Bailes

Print Name

10-15-2021

Date

In the event of a claim, if the values are not updated The District could suffer a financial loss. Please note the Engineer or General Manager's signature approving these values.

Harris Co. MUD No. 132 AS OF 01/24/2022

					Replacement	Contents		Flood	
OC. #	Description	Address	City	Zip	Cost	Value	Year Built	Zone	Construction & Square Footage of Buildings
1	WP #1	8502 Rebawood	Humble	77346	\$4,000,000.00	\$50,000.00	1975, 2011	Х	4 bldg 971 sf
2	WP #2	19441 West Lake Houston Pkwy	Humble	77346	\$3,800,000.00	\$50,000.00	1994	Х	3 bldg 848 sf
3	LS #1	8411 FM1960 East	Humble	77346	\$1,300,000.00	\$2,000.00	1984	Х	
4	LS #2	7603 Kings River Drive	Humble	77346	\$450,000.00	\$2,000.00	2003	Х	
5	LS #3	21305 Atascocita Point Drive	Humble	77346	\$250,000.00	\$2,000.00	1995	Х	
6	Flushing Valves	Various Locations	Humble	77346	\$100,000.00	\$2,000.00		Х	
7						*			
8									
		TOTAL VALUES			\$9,900,000.00	\$108,000.00			

MOBILE EQUIPMENT	1
YEAR/MAKE/MODEL/SERIAL #/ VALUE:	D1
···	

Harris Co. MUD No. 132

TYPE OF POLICY:	COMPREHENSIVE BOILER & MACHINERY			
PROPOSED EFFECTIVE DATE:	01/24/22			
COVERAGE:	* Sudden and Accidental Breakdown of Objects – Including Pumps, Motors, Electrical Equipment. * Mechanical Failure and Electrical Surges * Terrorism Included			
VALUATION:	Repair / Replacement Cost			
COINSURANCE:	Waived			
DEDUCTIBLE:	\$25,000 Deductible on all underground property (excluding lift stations) and all 500 HP or greater pumps, motors, compressors and blowers. \$10,000 Deductible applies toward all other covered objects.			
LIMITS:	\$ 10,008,000 \$ 500,000 Extra Expense			
POLICY TERM:	One Year			
PREMIUM:	\$14,252			
COMPANY:	Chubb AM Best Rating: A ++ XV			
P	ER CURRENT ERV			
ACCEPTED BY:	DATE:			
REJECTED BY:	DATE:			

McDonald & Wessendorff Insurance• 611 Morton • Richmond, Texas 77469 PH (281) 342-6837 (MUDS) • Fax: (281) 341-6837 (MUDS)

TYPE OF POLICY:	COMMERCIAL GENERAL LIABILITY AND HIRED CAR & NON OWNERSHIP AUTOMOBILE LIABILITY
PROPOSED EFFECTIVE DATE:	01/24/22
COVERAGE:	•Bodily Injury and Property Damage •Full Sewer Backup Coverage •Punitive Damages Not Excluded •Host Liquor Liability •Terrorism Not Excluded •No Mold Exclusion •No Assault & Battery Exclusion •Duty to Defend •Defense Cost Outside the Limit •Coverage in US Only
LIMITS OF LIABILITY:	\$1,000,000 Each Occurrence \$3,000,000 General Aggregate \$1,000,000 Personal/Advertising Injury \$3,000,000 Product Liability \$ 100,000 Damages to Premises Rented to You \$1,000,000 Hired and Non Owned Auto Liability INCLUDES: Additional Insured/ Waiver of Subrogation/30 Day Notice of Cancel: (1) CenterPoint Energy, Inc.
POLICY TERM:	One Year
PREMIUM:	\$1,824
COMPANY:	Mid-Continent Casualty Company AM Best Rating: A + VIII
DOES THE DISTRICT HAVE AN INTERLOCA YES/NO IF YES, PLEASE NUMBER OF PEAC THE DISTRICT WILL NEED LAW ENFORCEM SEE SUMMARY PAGE FOR	O SEND A COPY. CE OFFICERS MENT LIABILITY & PEACE OFFICERS BOND R ADDITIONAL PREMIUM.
ACCEPTED BY:	DATE:
REJECTED BY:	DATE:
SUBJECT TO POLICY TERMS, CONDITI	ONS, LIMITATIONS AND EXCLUSIONS

TYPE OF POLICY:	POLLUTION LIABILITY
PROPOSED EFFECTIVE DATE:	01/24/22
COVERAGE:	Occurrence Form Legal Liability to Others-Bodily Injury and Property Damage and Clean Up Costs Compensatory Damages Defense Cost Outside the Limit Punitive/Exemplary Damages Not Excluded Terrorism Not Excluded Mold Not Excluded
EXCLUSIONS Including but not limited to:	•Statutory Fines or Penalties Unless Direct Result of Pollution Incident as Defined by the Policy •Disposal of Sludge at Landfill Site
LIMIT OF LIABILITY:	\$1,000,000 each occurrence \$3,000,000 aggregate
DEDUCTIBLE:	\$5,000 Per Claim for Clean Up Costs
POLICY TERM:	One Year
PREMIUM:	\$750
COMPANY:	Mid-Continent Casualty Company AM Best Rating: A + VIII
ACCEPTED BY:	DATE:
REJECTED BY:	DATE:
SUBJECT TO POLICY TERMS, COND	OITIONS, LIMITATIONS AND EXCLUSIONS

TYPE OF POLICY:	DIRECTORS AND OFFICERS LIABILITY
PROPOSED EFFECTIVE DATE:	01/24/22
COVERAGE:	 Claims-Made Coverage Form Duty to Defend Pay on Behalf in lieu of Reimbursement Coverage Form Full Prior Acts Defense Cost Outside the Limit Defense for Alleged Breach of Contract Claim includes any Judicial or Administrative Proceedings Employment Related Practices coverage for the District Included Coverage extended to include Director's Spouse Terrorism Not Excluded
LIMIT OF LIABILITY:	\$2,000,000 Per Claim No Aggregate Limit
DEDUCTIBLE:	None
POLICY TERM:	One Year
PREMIUM:	\$2,500
COMPANY:	Mid-Continent Casualty Company AM Best Rating: A + VIII

OPTIONAL LIMITS		
	Limit	Premium
	\$1,000,000	\$1,500
X	\$2,000,000	\$2,500
	\$3,000,000	\$3,500
	\$4,000,000	\$4,500
	\$5,000,000	\$5,500

ACCEPTED BY:	DATE:
REJECTED BY:	DATE:
SUBJECT TO POLICY TERMS, CONI	DITIONS, LIMITATIONS AND EXCLUSIONS

TYPE OF POI	LICY:	EX	EXCESS LIABILITY			
PROPOSED EFFECTIVE DATE:		01/24/22				
COVERAGE:		Lial	Limit of Coverage over General Liability, Automobile Liability, Pollution and Employers Liability (If Coverage is Accepted)			
		•Te	rro	w Form rism Not Exclude ive Damages Not		
UNDERLYIN	G REQUIREMENTS:	\$1,0 \$1,0)))) ()	0,000 General Lial 0,000 Pollution Lia 0,000 Automobile 0,000 Employers I	ability Liability	
EXCLUSIONS Including but not limited to:		Dire	Employee Benefits Liability Directors and Officers Liability Law Enforcement Liability			
LIMIT OF LIABILITY:		\$2,0	\$2,000,000			
POLICY TERM:		One	One Year			
PREMIUM:		\$2,8	\$2,800			
COMPANY:				ontinent Casualty est Rating: A + V		
OPTIONAL LIMITS		OPTIONAL LIMITS		VAL LIMITS		
Limit	Premium (No Pollution)			Limit	Premium (Includes Pollution)	

OPTIONAL LIMITS		
	Limit	Premium (No Pollution)
	\$ 1,000,000	\$ 900
	\$ 2,000,000	\$1,700
	\$ 3,000,000	\$2,500
	\$ 4,000,000	\$3,300
	\$ 5,000,000	\$4,100

OPTIONAL LIMITS		
	Limit	Premium
		(Includes Pollution)
	\$ 1,000,000	\$1,600
X	\$ 2,000,000	\$2,800
	\$ 3,000,000	\$4,000
	\$ 4,000,000	\$5,200
	\$ 5,000,000	\$6,400

ACCEPTED BY:	DATE:
REJECTED BY:	DATE:

SUBJECT TO POLICY TERMS, CONDITIONS, LIMITATIONS AND EXCLUSIONS

TYPE OF POLICY:	PUBLIC EMPLOYEE BLANKET CRIME (Includes Attorney, Operator, Bookkeeper, Engineer and Delinquent Tax Attorney)
ANNIVERSARY OF CURRENT POLICY:	01/24/22
COVERAGE:	Loss caused to the District through failure of any employee/consultant to perform faithfully their duties or to account properly for all monies and property received by virtue of their position or employment. Limit applies per employee/consultant up to \$100,000. If the bond amount is over \$100,000, each employee/consultant is covered up to \$100,000 and the excess amount is provided on a per loss basis rather than each basis. •Terrorism Not Excluded
LIMIT:	\$500,000
DEDUCTIBLE:	\$0
TERM:	One Year
PREMIUM:	\$580
COMPANY:	Hartford Casualty Company AM Best Rating: A+ XV

OPTIONAL LIMITS		
	Limit	Premium
	\$ 10,000	\$120
	\$ 25,000	\$178
	\$ 50,000	\$222
	\$ 100,000	\$344
	\$ 250,000	\$479
X	\$ 500,000	\$580
	\$1,000,000	Quotable

ACCEPTED BY:	DATE:
REJECTED BY:	DATE:
SUBJECT TO POLICY TERMS, CON	NDITIONS, LIMITATIONS AND EXCLUSIONS

TYPE OF BOND:	DIRECTORS POSITION SCHEDULE BOND
ANNIVERSARY OF CURRENT BOND:	01/24/22
COVERAGE:	Provides coverage for loss caused to the District through the failure of Directors to perform faithfull their duties or to account properly for all monies ar property received by virtue of their position as Director.
	•Terrorism Not Excluded
BOND TERM:	One Year
BOND LIMIT:	\$10,000 Per Director (5) \$50,000 Aggregate
PREMIUM:	\$175
COMPANY:	Merchants Bonding Company AM Best Rating A VIII
ACCEPTED BY:	DATE:
REJECTED BY:	DATE:

TYPE OF POLICY:	BUSINESS TRAVEL COVERAGE
PROPOSED EFFECTIVE DATE:	01/24/22
COVERAGE:	24 Hour Coverage while traveling on district business Accidental Death & Dismemberment Paralysis Benefits Coma Benefits Psychological Therapy Benefit Emergency Evacuation/Family Travel Benefits Rehabilitation Expense Benefit Repatriation Benefit Seat Belt and Occupant Protection Device Benefit Age reduction for over 70
LIMITS:	\$ 250,000 Each Director \$ 50,000 Each Spouse \$ 25,000 Each Child \$35,000,000 Aggregate Limit
PREMIUM:	\$300
COMPANY:	Chubb AM Best Rating: A++ XV
** IF ACCEPTED, PLEASE SEE	FOLLOWING PAGE FOR SIGNATURE **
DATE	
ACCEPTED BY (Signature of District's A	uthorized Representative) (Title)
REJECTED BY (Signature of District's A	uthorized Representative) (Title)

McDonald & Wessendorff Insurance• 611 Morton • Richmond, Texas 77469 PH (281) 342-6837 (MUDS) • Fax: (281) 341-6837 (MUDS)

SUBJECT TO POLICY TERMS, CONDITIONS, LIMITATIONS AND EXCLUSIONS

Employee Retirement Income Security Act

Is this plan subject to Employee Retirement Income Security Act (ERISA) regulations? (Y/N)

Policy Acceptance

The undersigned declares that all information provided in this application and any attachments hereto is true and correct. The undersigned understands that all information provided in this application and any attachments hereto is material to the insurer's decision to provide this insurance, and that insurance will be provided, at the insurer's sole discretion, in reliance upon the truth of such information. It is hereby agreed and understood this insurance is provided by the **Company** in consideration of payment of the required premium. The insurance under the policy begins on the Effective Date shown in the Insuring Agreement of the policy. The acceptance of the policy terminates any prior policy of the same policy number, effective with the inception of the policy.

Fraud Warning

Any person who, knowingly and with intent to defraud any insurance company or other person, files an application for insurance containing any false information, or conceals for the purpose of misleading, information concerning any material fact thereto, commits a fraudulent insurance act, which is a crime.

Company Authorized Representative

Name of Policyholder:_	Harris Co. MUD No. 132	
Date	Signature	Title
	Two	

BT 3000 APP (Rev. 09/2006)

TYPE OF POLICY:	WORKERS COMPENSATION
PROPOSED EFFECTIVE DATE:	01/24/22
COVERAGES:	•Coverage A in the policy provides statutory coverage in which the insurance company agrees to assume the liability imposed upon an insured by the applicable Workers Compensation law or laws.
	•Coverage B for Employers Liability in this policy protects an insured against liability imposed by law for injury to employees in the course of employment.
	•Terrorism Not Excluded
LIMIT OF LIABILITY:	Employers Liability
	\$1,000,000 Each Accident Bodily Injury by Accident
	\$1,000,000 Each Employee Bodily Injury by Disease
	\$1,000,000 Policy Limit Bodily Injury by Disease INCLUDES: Blanket Waiver of Subrogation
POLICY TERM:	One Year
PREMIUM:	\$323 (5 Directors) Estimated Annual Premiun
COMPANY:	Hanover Insurance Group AM Best Rating: A XV
ACCEPTED BY:	DATE:
REJECTED BY:	DATE:

TYPE OF POLICY:	CYBER LIABILITY
PROPOSED EFFECTIVE DATE:	01/24/22
COVERAGE/LIMIT:	LIABILITY: Privacy & Security - \$1,000,000 Payment Card Costs - \$250,000 Media - \$1,000,000 Regulatory Proceedings - \$500,000 BREACH RESPONSE: Privacy Breach Notification - \$250,000 Computer & Legal Experts - \$250,000 Betterment - \$100,000 Cyber Extortion - \$250,000 Data Restoration - \$250,000 Public Relations - \$250,000 Public Relations - \$250,000 Funds Transfer Fraud - \$250,000 Funds Transfer Fraud - \$250,000 Telecom Fraud - \$100,000 BUSINESS LOSS: Business Interruption - \$250,000 Reputation Harm - \$250,000 POLICY AGGREGATE LIMIT: \$250,000
RETENTION:	\$2,500 Each Claim/Event EXCEPT \$5,000 – Social Engineering Fraud/Telecom Fraud Waiting Period: 8 Hours
POLICY TERM:	One Year
PREMIUM:	\$2,935
COMPANY:	Travelers Casualty & Surety Co. of America AM Best Rating: A++ XV
SEE COVERAGE DEFINIT	TIONS AT END OF PROPOSAL
ACCEPTED BY:	DATE:
REJECTED BY:	DATE:

McDonald & Wessendorff Insurance• 611 Morton • Richmond, Texas 77469 PH (281) 342-6837 (MUDS) • Fax: (281) 341-6837 (MUDS)

SUBJECT TO POLICY TERMS, CONDITIONS, LIMITATIONS AND EXCLUSIONS

HARRIS CO. MUD NO. 132

PROPOSED EFFECTIVE DATE: 01/24/22

PREMIUM SUMMARY

COVERAGE		RENEWAL PREMIUM	EXPIRING PREMIUM
PROPERTY	(1)	15,060.00	12,413.00
BOILER & MACHINERY	(1)	14,252.00	12,324.00
GENERAL LIABILITY/HIRED & NON-OWNED AUTO		1,824.00	1,797.00
POLLUTION LIABILITY		750.00	750.00
DIRECTORS AND OFFICERS		2,500.00	2,500.00
EXCESS LIABILITY (Includes Pollution)	(2)	2,800.00	2,500.00
PUBLIC EMPLOYEE BLANKET CRIME		580.00	580.00
DIRECTOR'S BOND		175.00	175.00
BUSINESS TRAVEL ACCIDENT		300.00	300.00
WORKERS COMPENSATION & EMPLOYERS LIABILITY		323.00	323.00
CYBER LIABILITY	(3)	2,935.00	2,006.00
TOTAL PREMIUM		\$41,499.00	\$35,668.00

- (1) Total values increased from \$8,654,000 to \$10,008,000 Property/Boiler carriers had a slight rate increase
- (2) Umbrella carrier amended their rating structure when Pollution included
- (3) Cyber rates have increased due to overall industry loss experience

TAX BOND: \$100,000 - Bob Leared (\$400 premium billed directly to Tax Assessor)

OPEN CLAIM: 6/15/21 (General Liability) – sewer backup into home (McLean)

PAID CLAIMS: SEE ATTACHED

* * * OPTIONAL NEW COVERAGE(S) * * *

OPTIONAL NEW COVERAGE	PREMIUM	ACCEPTED YES/NO
LAW ENFORCEMENT LIABILITY - \$1,000,000 LIMIT	1,000.00	
PEACE OFFICERS BOND (# of Peace Officers:)	35.00 Each (Subject to \$50 minimum)	
TOTAL PREMIUM FOR ACCEPTED OPTIONAL COVERAGE		

PLEASE REPORT ALL NEW FACILITIES OR PROPERTIES IMMEDIATELY TO MCDONALD & WESSENDORFF

PAYMENT IS DUE WITHIN 30 DAYS OF THE EFFECTIVE DATE TO AVOID CANCELLATION.

ACCEPTED BY:
PRINTED NAME & TITLE:
DATE:
FEDERAL TAX ID #:
WER ADDRESS IF ANY:

Premiums quoted are valid for 30 days from proposed effective date.

All descriptions of proposed coverage's provided herein are intended as an outline of coverage and are necessarily brief. For specific wording concerning insuring agreements, definitions, conditions, terms and exclusions not listed, please read each policy carefully. Please contact our office if there are any questions.

HARRIS CO. MUD NO. 132 - PAID CLAIMS

DATE	TYPE	DESCRIPTION	PAID
2017-08-30	Property	Hurricane Harvey damage	\$106,487
2017-06-02	GL	Dental office flooded after water main repair - EXPENSES ONLY	\$1,396
2015-07-03	Boiler	Well stopped pumping	\$23,134
2015-06-13	Boiler	Well went out	\$13,413
2013-08-21	Boiler	Well motor shorted out	\$8,415
2012-11-01	Boiler	Lift station #1 damage	\$27,555
2011-11-15	Boiler	Well damage - location #1	\$14,120
2010-02-23	GL	Sewer backup	\$24,382
2009-04-19	Boiler	Well motor damaged	\$19,499
2008-06-06	D&O	Lawsuit w/3 other districts - fireworks	\$27,747
2004-02-11	GL	Sewer backup	\$1,876

TRAVELERS CYBERRISK COVERAGE INCLUDES THE FOLLOWING INSURING AGREEMENTS:

Liability Insuring Agreements:



PRIVACY AND SECURITY

Coverage for claims arising from unauthorized access to data, failure to provide notification of a data breach where required by law, failure to destroy confidential information, failure to comply with a privacy policy, wrongful collection of private or confidential information, failure to prevent a security breach that results in the inability of authorized users to gain system access, the participation in a DDoS attack, or the transmission of a computer virus.



MEDIA

Coverage for claims arising from copyright infringement, plagiarism, defamation, libel, slander, and violation of an individual's right of privacy or publicity in electronic and printed content.



REGULATORY

Coverage for administrative and regulatory proceedings, civil and investigative demands brought by domestic or foreign governmental entities or claims made as a result of privacy and security acts or media acts.

Breach Response Insuring Agreements:



PRIVACY BREACH NOTIFICATION

Coverage for costs to notify and provide services to individuals or entities who have been affected by a data breach. Examples include call center services, notification, credit monitoring and the cost to purchase identity fraud insurance.



COMPUTER AND LEGAL EXPERTS

Coverage for costs associated with analyzing, containing, or stopping privacy or security breaches; determining whose confidential information was lost, stolen, accessed, or disclosed; and providing legal services to respond to such breaches.



BETTERMENT

Coverage for costs to improve a computer system after a security breach, when the improvements are recommended to eliminate vulnerabilities that could lead to a similar breach.



CYBER EXTORTION

Coverage for ransom and related costs associated with responding to threats made to attack a system or to access or disclose confidential information.



DATA RESTORATION

Coverage for costs to restore or recover electronic data, computer programs, or software lost from system damage due to computer virus, denial-of-service attack or unauthorized access.



PUBLIC RELATIONS

Coverage for public relations services to mitigate negative publicity resulting from an actual or suspected privacy breach, security breach, or media act.

Cyber Crime Insuring Agreements:



COMPUTER FRAUD

Coverage for loss of money, securities, or other property due to unauthorized system access.



FUNDS TRANSFER FRAUD

Coverage for loss of money or securities due to fraudulent transfer instructions to a financial institution.



SOCIAL ENGINEERING FRAUD

Coverage for loss of money or securities due to a person impersonating another and fraudulently providing instructions to transfer funds.



TELECOM FRAUD

Coverage for amounts charged by a telephone service provider resulting from an unauthorized person accessing or using an insured's telephone system.

Business Loss Insuring Agreements:



BUSINESS INTERRUPTION

Coverage for loss of income and expenses to restore operations as a result of a computer system disruption caused by a virus or computer attack, including the voluntary shutdown of systems to minimize the business impact of the event.



DEPENDENT BUSINESS INTERRUPTION

Multiple coverage options for loss of income and expenses to restore operations as a result of an interruption to the computer system of a third party that the insured relies on to run their business.



SYSTEM FAILURE

Coverage for loss of income and expenses to restore operations as a result of an accidental, unintentional, and unplanned interruption of an insured's computer system.



REPUTATIONAL HARM

Coverage for lost business income that occurs as a result of damage to a business' reputation when an actual or potential cyber event becomes public.



Available through the Travelers Wrap+® and Executive Choice+® suite of products.

ravelers.co

Travelers Casualty and Surety Company of America, One Tower Square, Hartford, CT 06183 $\,$

This material does not amend, or otherwise affect, the provisions or coverages of any insurance policy or bond issued by Travelers. It is not a representation that coverage does or does not exist for any particular claim or loss under any such policy or bond. Coverage depends on the facts and circumstances involved in the claim or loss, all applicable policy or bond provisions, and any applicable law. Availability of coverage referenced in this document can depend on underwriting qualifications and state regulations.



As required by Chapter 2270, Government Code, McDonald & Wessendorff Insurance hereby verifies that it does not boycott Israel and will not boycott Israel through the term of the policies included in this proposal. For purposes of this verification, "boycott Israel" means refusing to deal with, terminating business activities with, or otherwise taking any action that is intended to penalize, inflict economic harm on, or limit commercial relations specifically with Israel, or with a person or entity doing business in Israel or in an Israeli-controlled territory, but does not include an action made for ordinary business purposes.

Foreign Terrorists Organizations. Pursuant to Chapter 2252, Texas Government Code, McDonald & Wessendorff Insurance represents and certifies that, at the time of execution of this proposal neither McDonald & Wessendorff Insurance, nor any wholly owned subsidiary, majority-owned subsidiary, parent company or affiliate of the same (i) engages in business with Iran, Sudan, or any foreign terrorist organization as described in Chapters 806 or 807 of the Texas Government Code, or Subchapter F of Chapter 2252 of the Texas Government Code, or (ii) is a company listed by the Texas Comptroller of Public Accounts under Sections 806.051, 807.051, or 2252.153 of the Texas Government Code. The term "foreign terrorist organization" in this paragraph has the meaning assigned to such term in Section 2252.151 of the Texas Government Code.



Travelers Casualty and Surety Company of America

CyberRisk Short Form Renewal Application

Claims-Made: The information requested in this Application is for a Claims-Made policy. If issued, the policy will apply only to claims first made during the policy period, or any applicable extended reporting period.

Defense Within Limits: The limit of liability available to pay losses will be reduced and may be completely exhausted by amounts paid as defense costs.

IMPORTANT INSTRUCTIONS

This Application will only be accepted for Applicants with revenues of \$50,000,000 or less **and** assets of \$500,000,000 or less.

Under this CyberRisk Coverage, affiliates, other than Subsidiaries as defined in this coverage, are not covered unless the Insurer has agreed specifically to schedule such entities by endorsement.

GENERAL INFORMATION

Nam	e of App	olicant:						
Stree	et Addre	ss:						
City:					State:		Zip:	
Appl	icant we	ebsite:			Expiri	ng Policy	Number:	Year Established: NAICS Code:
\$		as of most recent fis			Annual reve	enues as c	of most red	ent fiscal year-end:
	y type (s rivate	Select all that apply)	: Financial Institution	Public	y Traded	_	chisor or	☐ Homeowner or Condo Association
REQ	UESTE	D INSURANCE T	ERMS					
UNL	Reques Ag Re	Indicate the desired sted Terms: gregate Limit Requested: RITING INFORMA	ested: \$ \$					
2.	a. Up b. Up c. A p d. Bad e. An f. A c sys g. Coo h. Pro the i. Mu	orocess in place to reckup and recovery princident response principal from the discussion of the discu	wall technology i-virus software on all compegularly download and instorocedures in place for all including to respond to a networlan, business continuity placement of media commuration require service providential information to demonation for remote access to	all patches mportant burk intrusion an, or equivalcations and lers with accordance adecors to the constrate adecors with accordance adecordance adecor	valent to red websites a cess to the Aquate netwo	customer spond to ire lawful Applicant' ork securit	data a comput s systems cy controls	☐ Yes ☐ No ☐ Yes ☐ No or ☐ Yes ☐ No
3.	Is the A	Applicant currently	compliant with Payment	Card Indust	ry Data Sed	curity Sta	ndards (P0	CI- □ Yes □ No □ N/A

4.	Is the Applicant HIPAA compliant?	☐ Yes ☐ No ☐ N/A
5.	Indicate whether the Applicant encrypts private or sensitive data:	
	a. While at rest in the Applicant's database or on the Applicant's network	☐ Yes ☐ No ☐ N/A
	b. While in transit in electronic form	☐ Yes ☐ No ☐ N/A
	c. While on mobile devices	☐ Yes ☐ No ☐ N/A
	d. While on employee owned devices	☐ Yes ☐ No ☐ N/A
	e. While in the care, custody, and control of a third party service provider	☐ Yes ☐ No ☐ N/A

ORGANIZATIONS NOT ELIGIBLE FOR COVERAGE

Coverage will not be considered for companies involved in whole or in part with paramilitary operations, pornography, adult entertainment, escort services, prostitution, or the manufacturing, distribution, or sale of marijuana.

NOTICE REGARDING COMPENSATION

For information about how Travelers compensates independent agents, brokers, or other insurance producers, please visit this website: http://www.travelers.com/w3c/legal/Producer Compensation Disclosure.html

If you prefer, you can call the following toll-free number: 1-866-904-8348. Or you can write to us at Travelers, Agency Compensation, One Tower Square, Hartford, CT 06183.

FRAUD STATEMENTS – ATTENTION APPLICANTS IN THE FOLLOWING JURISDICTIONS

ALABAMA, ARKANSAS, DISTRICT OF COLUMBIA, MARYLAND, NEW MEXICO, AND RHODE ISLAND: Any person who knowingly (or willfully in MD) presents a false or fraudulent claim for payment of a loss or benefit or who knowingly (or willfully in MD) presents false information in an application for insurance is guilty of a crime and may be subject to fines and confinement in prison.

COLORADO: It is unlawful to knowingly provide false, incomplete, or misleading facts or information to an insurance company to defraud or attempt to defraud the company. Penalties may include imprisonment, fines, denial of insurance, and civil damages. Any insurance company or agent of an insurance company who knowingly provides false, incomplete, or misleading facts or information to a policyholder or claimant to defraud or attempt to defraud the policyholder or claimant regarding a settlement or award payable from insurance proceeds will be reported to the Colorado Division of Insurance within the Department of Regulatory Agencies.

FLORIDA: Any person who knowingly and with intent to injure, defraud, or deceive any insurer files a statement of claim or an application containing any false, incomplete, or misleading information is guilty of a felony of the third degree.

KENTUCKY, NEW JERSEY, NEW YORK, OHIO, AND PENNSYLVANIA: Any person who knowingly and with intent to defraud any insurance company or other person files an application for insurance or statement of claim containing any materially false information or conceals for the purpose of misleading, information concerning any fact material thereto commits a fraudulent insurance act, which is a crime and subjects such person to criminal and civil penalties. (In New York, the civil penalty is not to exceed five thousand dollars (\$5,000) and the stated value of the claim for each such violation.)

LOUISIANA, MAINE, TENNESSEE, VIRGINIA, AND WASHINGTON: It is a crime to knowingly provide false, incomplete, or misleading information to an insurance company to defraud the company. Penalties include imprisonment, fines, and denial of insurance benefits.

OREGON: Any person who knowingly presents a false or fraudulent claim for payment of a loss or benefit or who knowingly presents false information in an application for insurance may be guilty of a crime and may be subject to fines and confinement in prison.

PUERTO RICO: Any person who knowingly and intending to defraud presents false information in an insurance application, or presents, helps, or causes the presentation of a fraudulent claim for the payment of a loss or any other benefit, or presents more than one claim for the same damage or loss, will incur a felony and, upon conviction, will be sanctioned for each violation with the penalty of a fine of not less than \$5,000 and not over \$10,000, or a fixed term of imprisonment for three years, or both penalties. Should aggravating circumstances be present, the penalty established may be increased to a maximum of five years; if extenuating circumstances are present, it may be reduced to a minimum of two years.

CYB-14203 Ed. 01-19 Page 2 of 3

SIGNATURES

The undersigned Authorized Representative represents that to the best of his or her knowledge and belief, and after reasonable
inquiry, the statements provided in response to this Application are true and complete, and, except in NC, may be relied upon by
Travelers as the basis for providing insurance. The Applicant will notify Travelers of any material changes to the information
provided.

☐ Electronic Signature and Acceptance – Authorized Representative*

*If electronically submitting this document, electronically sign this form by checking the Electronic Signature and Acceptance box above. By doing so, the Applicant agrees that use of a key pad, mouse, or other device to check the Electronic Signature and Acceptance box constitutes acceptance and agreement as if signed in writing and has the same force and effect as a signature affixed by hand.

Authorized Representative Signature:	Authorized Representative Name, Title, and email address:	Date (month/dd/yyyy):
Producer Name (required in FL & IA):	State Producer License No (required in FL):	Date (month/dd/yyyy):
Agency:	Agency contact and email address:	Agency Phone Number:

ADDITIONAL INFORMATION

CYB-14203 Ed. 01-19 Page 3 of 3



Travelers Casualty and Surety Company of America

Multi-Factor Authentication Attestation

Claims-Made: The information requested in this Application is for a Claims-Made policy. If issued, the policy will apply only to claims first made during the policy period, or any applicable extended reporting period.

Defense Within Limits: The limits of liability will be reduced, and may be completely exhausted, by amounts paid as defense costs, and any retention will be applied against defense costs. The Insurer will not be liable for the amount of any judgment, settlement, or defense costs incurred after exhaustion of the limit of liability.

GENERAL INFORMATION Name of Applicant: Street Address: City: Zip: State: Applicant Website(s): **Multi-Factor Authentication** Multi-factor authentication refers to the use of two or more means of identification and access control—sometimes referred to as "something you know, something you have, or something you are." A username and password, for example, is something you know. Requiring a code sent via text message (SMS) establishes "something you have," i.e., a mobile phone belonging to you. Biometric authentication, through a fingerprint or retina scan, establishes "something you are." Multi-factor authentication is successfully

Multi-Factor Authentication for Remote Network Access

accessing systems.

Requiring multi-factor authentication for remote network access is an important security control that can help reduce the potential for a network compromise caused by lost or stolen passwords. Without this control an intruder can gain access to an insured's network in a similar manner to an authorized user.

enabled when at least two of these categories of identification are required in order to successfully verify a user's identity when

Multi-Factor Authentication for Administrative Access

Requiring multi-factor authentication for both remote and internal access to administrative accounts helps to prevent intruders that have compromised an internal system from elevating privileges and obtaining broader access to a compromised network. The existence of this control can prevent an intruder from gaining the level of access necessary to successfully deploy ransomware across the network.

Multi-Factor Authentication for Remote Access to Email

Requiring multi-factor authentication for remote access to email can help reduce the potential for a compromise to corporate email accounts caused by lost or stolen passwords. Without this control an intruder can easily gain access to a user's corporate email account. Threat actors often use this access to perpetrate various cyber crime schemes against the impacted organization and its clients and customers.

The controls described above and listed below are the minimum controls that must be in place in order to be eligible for a Cyber policy. Because of the importance of the controls in preventing ransomware attacks the following attestation should be completed with the assistance of the person(s) in charge of IT security. If IT security is outsourced to a managed security provider or other 3rd party please complete the attestation below with their assistance.

Mι	JLTI-FACTOR AUTHENTICATION ATTESTATION	
1.	Multi-Factor authentication is required for all employees when accessing email through a website or cloud based service.	Yes No Email is not web based
2.	Multi-Factor authentication is required for all remote access to the network provided to emplo contractors, and 3 rd party service providers.	yees,

b. All internal & remote admin accessc. All internal & remote admin access	to directory services (active directory, LDAP, etc.). to network backup environments. to network infrastructure (firewalls, routers, switch to the organization's endpoints/servers.	Yes No Yes No No Yes No Yes No
4. The signer of this form has done so with the NOTICE REGARDING COMPENSATION	assistance of the person in charge of IT security.	☐ Yes ☐ No
For information about how Travelers compensative: http://www.travelers.com/w3c/legal/Prediction	ites independent agents, brokers, or other insurand oducer Compensation Disclosure.html	ance producers, please visit this
If you prefer, you can call the following toll-free n One Tower Square, Hartford, CT 06183.	umber: 1-866-904-8348. Or you can write to us at ⁻	Travelers, Agency Compensation,
FRAUD STATEMENTS – ATTENTION APPL	ICANTS IN THE FOLLOWING JURISDICTION	IS
	YLAND, NEW MEXICO, AND RHODE ISLAND: Any perso so or benefit or who knowingly (or willfully in MD) presen fines and confinement in prison.	
to defraud the company. Penalties may include imprison insurance company who knowingly provides false, incompany who knowingly provides false.	ncomplete, or misleading facts or information to an insur- conment, fines, denial of insurance, and civil damages. Ar mplete, or misleading facts or information to a policyholo tlement or award payable from insurance proceeds will ncies.	ny insurance company or agent of an der or claimant to defraud or attempt
FLORIDA: Any person who knowingly and with intent to any false, incomplete, or misleading information is guilt	injure, defraud, or deceive any insurer files a statement ty of a felony of the third degree.	of claim or an application containing
other person files an application for insurance or stat misleading, information concerning any fact material	NSYLVANIA: Any person who knowingly and with intent the sement of claim containing any materially false informathereto commits a fraudulent insurance act, which is a lity is not to exceed five thousand dollars (\$5,000) and the second	ation or conceals for the purpose of a crime and subjects such person to
	HINGTON: It is a crime to knowingly provide false, incories include imprisonment, fines, and denial of insurance	
	fraudulent claim for payment of a loss or benefit or who and may be subject to fines and confinement in prison.	knowingly presents false information
causes the presentation of a fraudulent claim for the por loss, will incur a felony and, upon conviction, will be \$10,000, or a fixed term of imprisonment for three years.	ing to defraud presents false information in an insurance ayment of a loss or any other benefit, or presents more sanctioned for each violation with the penalty of a fine ars, or both penalties. Should aggravating circumstances lating circumstances are present, it may be reduced to a	than one claim for the same damage of not less than \$5,000 and not over s be present, the penalty established
SIGNATURES		
statements provided in response to this Applica	at to the best of his or her knowledge and belief, a tion are true and complete, and, except in North Applicant will notify Travelers of any material char	Carolina may be relied upon by
above. By doing so, the Applicant agrees that use of	ve Officer tronically sign this form by checking the Electroni of a key pad, mouse, or other device to check the Ele igned in writing and has the same force and effect	ctronic Signature and Acceptance
	hief executive officer, chief financial officer, chief	= -
manager, in-house general counsel, or the functi	onal equivalent.	
Executive Officer Signature: X	Executive Officer Name and Title:	Date (month/dd/yyyy):
Producer Name (required in FL & IA): X	State Producer License No (required in FL):	Date (month/dd/yyyy):
Agency:	Agency contact and email address:	Agency Phone Number:

In addition to remote access, multi-factor authentication is required for the following, including such

3.

access provided to 3rd party service providers:

RESOLUTION AUTHORIZING INDEMNIFICATION OF DIRECTORS

COUNTY OF HARRIS
HARRIS COUNTY MUNICIPAL UTILITY DISTRICT NO. 132
WHEREAS, Harris County Municipal Utility District No. 132 (the "District") is a political subdivision of the State of Texas operating under Chapters 49 and 54 of the Texas Water Code; and
WHEREAS, the Board of Directors of the District (the "Board") has determined is in the best interest of the District to indemnify its directors and former directors to the fulles extent allowed by law against all third-party claims and demands asserted against a director of former director by reason of his service on the Board;
NOW, THEREFORE, BE IT RESOLVED:
1. The District hereby indemnifies its directors and former directors to the fullest extent allowed by law against all third-party claims and demands asserted against a director or former director by reason of his service on the Board.
2. Such indemnification shall be paid from current available revenues and shall be paid only to the extent insurance proceeds are not available to cover the claim or loss.
3. The President and the Secretary of the Board are authorized to evidence adoption of this Resolution on behalf of the Board and to do all other things necessary or proper to carry out the intent hereof.
Dated:, 2021.
* * *
HARRIS COUNTY MUNICIPAL UTILITY DISTRICT NO. 132
By:President

Attest:____

Secretary

RESOLUTION AUTHORIZING PUBLICATION OF NOTICE OF INTENT NOT TO USE AN ELECTRONIC VOTING SYSTEM FOR THE 2022 DIRECTORS ELECTION

WHEREAS, Harris County Municipal Utility District No. 132 (the "District") is required to hold a Directors Election on the first Saturday in May of even numbered years for each open position unless the candidate for such position is unopposed; and

WHEREAS, pursuant to Section 49.111 of the Texas Water Code, a district is exempt from the acquisition, lease or use of an electronic voting system for an election if (i) the most recently scheduled district directors' election was not held because each candidate was unopposed, or (ii) fewer than 250 voters voted at the most recently held district directors' election; and

WHEREAS, a district eligible for the exemption must publish notice in a newspaper of general circulation in an area that includes the district or mail notice to each voter in the district regarding the district's intention to hold an election without providing a voting station that meets the requirements for accessibility under 42 USC Section 15481(a)(3) on election day and during the period for early voting by personal appearance; and

WHEREAS, the district must comply with a request for an accessible voting station if the request is received not later than the 45th day before the date of the election;

NOW, THEREFORE, BE IT RESOLVED BY THE BOARD OF DIRECTORS OF THE DISTRICT THAT:

- 1. The Board hereby finds that it is eligible for the exemption from the acquisition, lease or use of an electronic voting system under Section 49.111 of the Texas Water Code.
- 2. The Board hereby directs the District's election agent to arrange for publication of a notice in a newspaper of general circulation in an area that includes the District regarding the District's intention to hold an election without providing a voting station that meets the requirements for accessibility under 42 USC Section 15481(a)(3) either on election day or during the period for early voting by personal appearance, in substantially the form attached hereto.
- 3. The Board hereby directs the District's election agent to notify the Board in the event she receives a request for an accessible voting system not later than the 45th day before the date of the election so that arrangements can be made to provide an accessible voting station on election day and during the period for early voting by personal appearance, as required by Section 49.111 of the Texas Water Code.

PASSED AND APPROVED this _	day of, 2021.
	President Board of Directors

Harris County Municipal Utility District No. 132

1301 McKinney, Suite 5100 Houston, Texas 77010-3095

December 16, 2021

AWBD Legislative Committee c/o Association of Water Board Directors Energy Tower 11700 Katy Freeway Suite 450 Houston, Texas 77079 Attention: Auggie Campbell accampbell@awbd-tx.org

Re: Notice to Purchaser Pursuant to Section 49.452 of the Texas Water Code

Dear Committee:

The Board of Directors of Harris County Municipal Utility District No. 132 (the "District") recommends that the AWBD Legislative Committee add to its legislative goals for the next legislative session improving the form of Notice to Purchaser provided to each purchaser of property in a water district.

The current form is confusing and fails to convey in a readable form two pieces of information which every purchaser of property in a MUD needs:

- the current principal amount of bonds the District has outstanding; and
- the District's ability to issue more bonds in the future.

We also believe the information on annexation needs to be updated to be consistent with current law.

Thank you for considering our request and all your efforts on behalf of water districts

Very truly yours,

Tim Stine, President

96287438.1